# BERING'S VOYAGES

F. A. GOLDER

VOLUME I

AMERICAN GEOGRAPHICAL SOCIETY

RESEARCH SERIES NO. 1

### \* A Distributed Proofreaders Canada eBook \*

This eBook is made available at no cost and with very few restrictions. These restrictions apply only if (1) you make a change in the eBook (other than alteration for different display devices), or (2) you are making commercial use of the eBook. If either of these conditions applies, please check with a https://www.fadedpage.com administrator before proceeding. Thousands more FREE eBooks are available at https://www.fadedpage.com.

This work is in the Canadian public domain, but may be under copyright in some countries. If you live outside Canada, check your country's copyright laws. If the book is under copyright in your country, do not download or redistribute this file.

Title: Bering's Voyages: An Account of the Efforts of the Russians to Determine the Relation of Asia and America Vol. I

Date of first publication: 1922

Author: Frank A. Golder (1877-1929)

Date first posted: Mar. 15, 2021

Date last updated: June 16, 2022

Faded Page eBook #20210337

This eBook was produced by: Howard Ross & the online Distributed Proofreaders Canada team at https://www.pgdpcanada.net

## AMERICAN GEOGRAPHICAL SOCIETY RESEARCH SERIES NO. 1

W. L. G. Joerg, Editor

# **BERING'S VOYAGES**

An Account of the Efforts of the Russians to Determine the Relation of Asia and America

RV

F. A. GOLDER

IN TWO VOLUMES VOLUME I:

The Log Books and Official Reports of the First and Second Expeditions 1725-1730 and 1733-1742

WITH A CHART OF THE SECOND VOYAGE

BY

ELLSWORTH P. BERTHOLF



## AMERICAN GEOGRAPHICAL SOCIETY

BROADWAY AT 156TH STREET NEW YORK

1922

#### COPYRIGHT, 1922 BY THE AMERICAN GEOGRAPHICAL SOCIETY OF NEW YORK

Reprinted 1935

CONDÉ NAST PRESS GREENWICH, CONN.

Reprinted from plates by the LORD BALTIMORE PRESS, BALTIMORE, MD.

TO

# PROFESSOR EDWARD CHANNING

OF

# HARVARD UNIVERSITY

# CONTENTS

CHAP	TER	PAGE
	Preface	<u>ix</u>
	Part I	
	The First Expedition, 1725-1730, and Its Setting	
I	THE GEOGRAPHICAL KNOWLEDGE OF THE NORTH PACIFIC OCEAN AT THE BEGINNING OF THE EIGHTEENTH CENTURY	<u>1</u>
II	Bering's First Expedition, 1725-1730	<u>6</u>
III	GVOZDEV'S VOYAGE TO AMERICA IN 1732	<u>21</u>
	Part II	
	The Second Expedition, 1733-1742	
IV	Bering's Second Expedition, From Its Inception to the Beginning of the Sea Voyage	<u>25</u>
V	The Log Book of Bering's Vessel, the "St. Peter," and of Her Successor, the Hooker "St. Peter"	<u>36</u>
VI	LIEUTENANT WAXEL'S REPORT ON THE VOYAGE OF THE "ST. PETER"	<u>270</u>
VII	THE JOURNAL OF CHIRIKOV'S VESSEL, THE "ST. PAUL"	<u>283</u>
VIII	CHIRIKOV'S REPORT ON THE VOYAGE OF THE "ST. PAUL"	<u>312</u>
IX	THE END OF THE EXPEDITION	<u>328</u>
	Note to Accompany the Chart of the Voyage of Bering and Chirikov from Kamchatka to the Alaskan Coast and Return, 1741, by the late Ellsworth P. Bertholf	<u>330</u>
	BIBLIOGRAPHICAL NOTE	<u>349</u>
	<u>Index</u> to both volumes (originally only in Vol. II.)	
	Errata to both volumes (originally only in Vol. II.)	

# LIST OF ILLUSTRATIONS

Fig.		Page
1	Section of a map by Guillaume Delisle, 1714, to illustrate contemporary knowledge of the North Pacific facing	<u>2</u>
2	Facsimile of part of Peter the Great's orders for the first expedition, with comments in his own handwriting facing	<u>7</u>
3	Map showing route of the first expedition from St. Petersburg to Bering Strait	<u>10</u>
4	Facsimile of a manuscript map showing the route of the first expedition from Yudoma Cross to Urak near Okhotsk. (Drawing by Spanberg in the Russian archives.) facing	<u>13</u>
5	Copy of the eastern section of the map accompanying Bering's report on his first expedition. (After Dall's facsimile.)	14- <u>15</u>
6	Facsimile of Berkh's map, 1823, showing route of the first expedition from Okhotsk to Bering Strait and return facing	<u>20</u>
7	Facsimile of a manuscript map of the Harbor of St. Peter and St. Paul (Petropavlovsk), 1740. (Drawing by Elagin in the Russian archives.) facing	<u>34</u>
8	The Harbor of St. Peter and St. Paul. (From an old engraving) facing	<u>35</u>
9	Facsimile of signatures of Bering and his officers. (From the log book of the <i>St. Peter</i> : entry of May 4, 1741.)	<u>39</u>
10	Facsimile of a page of the log book of the <i>St. Peter</i> kept by Yushin: entry of June 7, 1741 facing	<u>52</u>
11	Facsimile of a page of the log book of the <i>St. Peter</i> kept by Khitrov: end of entry of September 5, 1741, with map of the Shumagin Islands facing	<u>148</u>
12	Upper: An Aleut in his <i>baidarka</i> , or skin boat. (Drawing on the chart of the voyage of the <i>St. Peter</i> by Waxel and Khitrov in the Russian archives.)	
	Lower: A native of Unalaska in a <i>baidarka</i> . (Drawing by Levashev in the Russian archives.) facing	<u>149</u>
13	Facsimile of a page of the journal of the <i>St. Paul</i> : entries of July 10-15, 1741 facing	<u>290</u>
14	A man of Unalaska. (Drawing by Levashev.) facing	<u>304</u>
15	Left: Inside and outside views of native hut, Unalaska.	
	Right: A native woman of Unalaska. (Drawing by Levashev.) facing	<u>305</u>
Pl.		
1	Chart of the voyage of Bering and Chirikov in the <i>St. Peter</i> and the <i>St. Paul</i> from Kamchatka to the Alaskan coast and return, 1741, based on the log books and other original records and adjusted to known physical conditions. Mean meridional scale, 1:5,500,000, By Ellsworth P. Bertholf facing	348

## **PREFACE**

The discovery of the northwest coast of America by the Russians deserves far more consideration than it has yet received. Our information on the subject is very fragmentary—a chapter here and a chapter there in the histories of the Russian Far East and the American Far West. This neglect is due not so much to lack of interest as to lack of material and to the peculiar problems which the handling of the material presents. But these difficulties are gradually disappearing, and it is now possible to undertake a task that twenty years ago seemed out of the question. In this work the author has made the actors tell their own story of the discovery of the northwest coast of America. It would have been worth while to bring together all the interesting material relating to the subsidiary voyages of Bering's second expedition—the voyages of Spanberg to Japan and the explorations along the Arctic coast—but neither time nor space permitted it.

Volume 1 includes an account of the log books and reports of the navigators, and Volume 2 deals with the journal of Steller, which throws much light on the second expedition and furnishes valuable scientific data. In the translation the terminology of the navigators has been retained and their ideas faithfully rendered in so far as it was possible, considering that their penmanship was not always legible, nor their language grammatical, nor their expressions intelligible. With these original data before him the reader is in a position to form an independent conclusion respecting the controversies raging around this voyage. This book is not the last word on the subject, and it is hoped that other investigators will use its material to make further studies in the field.

The late Captain E. P. Bertholf, until within two years of his death in 1921 Commandant of the U. S. Coast Guard, and an authority on the waters and shores of Bering Sea and the North Pacific Ocean, has made a distinct contribution to science by plotting out scientifically the tracks and landfalls of the {p. x} St. Peter and the St. Paul. In addition he read the manuscript and suggested improvements. Lieutenant Raymond Burhen, U.S.N., and Captain Sam Hoyt, of Seattle, have helped in the matter of nautical expressions. To all these gentlemen the author is sincerely grateful. He takes this occasion also to testify publicly to the courtesy and genuine good will of the Russian archivists and scholars of the old régime with whom he had contact in Petrograd and Moscow in his search for material. They were ever ready to inconvenience themselves to help him in his work. Some of these men have been forced from their position and their country, and others, like Professor Lappo-Danilevski, have died of starvation. They were real scholars and true gentlemen, and it is with a feeling of reverence and gratitude that this tribute is paid to them.

# CHAPTER I

# THE GEOGRAPHICAL KNOWLEDGE OF THE NORTH PACIFIC OCEAN AT THE BEGINNING OF THE EIGHTEENTH CENTURY

The numerous naval expeditions of the sixteenth century in search of a short passage to Asia gave the geographers a fairly good idea of the waters and shores of the Atlantic and of those parts of the Arctic that were nearest to Europe and European settlements. Equally helpful in making the Indian and the South Pacific waters familiar to the educated world were the voyages via the Cape of Good Hope route to the Indies, China, and Japan, the annual voyages of the Spanish naval officers between Mexico and the Philippines, and the occasional raids of the English freebooters along the Spanish-American coast. From the early years of the seventeenth century onward more or less reliable maps existed for the Pacific Ocean south of the parallel which runs through Cape Mendocino and the northern part of the main island of Japan, but for the vast region north of that line not a single map that could in any way lay claim to accuracy was to be found before the time of the Bering voyages. It was not even known whether the North Pacific area was all land or all water, whether Asia and America were separated or united (Fig. 1).

There were many reasons for believing that islands or a continent were to be found in that northern region. When the Jesuits came to Japan in the middle of the sixteenth century they learned that north of Japan proper there was a body of land called Yezo, but they could not fully inform themselves as to its shape and size. A somewhat similar report reached Europe from another quarter. Richard Cocks, an English merchant in Japan, in a letter written in 1611, made mention of "an island called Yedzo, which is thought to be rather some part of the continent Tartaria."

{p. 2}

But this was not the only vague information the cartographers had to go on. The credulous were as eager as ever to hear of islands with golden streets, and they accepted as a fact every baseless rumor which helped to confirm them in their belief. One of these rumors was that in the year 1582, or thereabouts, a Spanish vessel in going from Manila eastward ran into a storm which drove her to an island situated in latitude 37° 30′ N. and some 400 miles east of Japan. The inhabitants of this island were hospitable and rich to such an extent that even the pots and pans were made of gold and silver.

#### VIZCAÍNO AND VRIES

The Spanish government attached enough importance to current gossip to send Sebastian Vizcaíno from Mexico in search of the rumored El Dorado. He spent the autumns of 1611 and 1612 in cruising north, south, and east of Japan without, however, being able to locate the prize. In the meantime the Dutch traders heard the story, and they in turn became interested. In 1639 the Dutch East India Company instructed Mathijs Quast and Abel Janszoon Tasman to find the gold island, but all their efforts were in vain. Four years later the company sent another expedition in command of Maerten Gerritszoon Vries. He sailed north and east of Japan, sighting the island of Yezo without, however, being able to determine either its shape or its size, and came among (what are now known as) the Kurile Islands. The two southernmost of these, Kunashiri and Itorup, he thought were one island,

which he named State Island and the other, Urup (which he thought to be part of the American continent), Company Land. But neither gold nor silver did Vries find, though he sailed north to Sakhalin, south to Formosa, and east 460 miles from Japan. The Vries discoveries were put on the map by Jansson in 1650. The preceding year (1649) another cartographer, Texeira by name, published a map on which he marked the discoveries (in the early part of the seventeenth century) of a certain Juan de Gama just about where Vries placed his Company Land, that is to say between latitude 40° and 45° N. (Fig. 1).

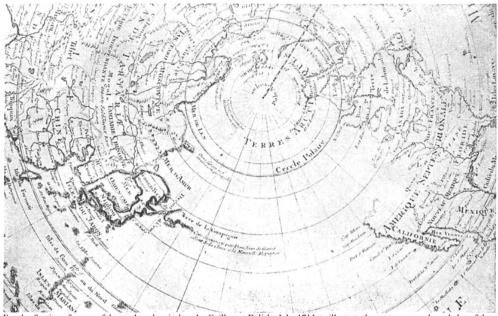


Fig. 1—Section of a map of the northern hemisphere by Guillaume Delisle, July, 1714, to illustrate the contemporary knowledge of the North Pacific. Note the "Terre de la Compagnie" and the "Côte découverte par Dom Jean de Gama."

 $\{p. 3\}$ 

#### COMPANY LAND AND GAMA LAND

It is no wonder that these three reports, that of the Jesuits, Vries, and Texeira, of the three poorly described territories, Yezo, Company Land, and Gama Land, bewildered the cartographers. They were at a loss to know whether the lands in question were islands or continents, whether they were parts of America or of Asia, whether they were three distinct lands or one and the same. On the maps of the second half of the seventeenth and the early part of the eighteenth century all these views, and many others besides, found expression. Johann Baptist Homann of Nuremberg, on his map of about 1712, suggested that Terra Esonis was probably the northwest coast of America and the same land that Gama discovered; on the other hand Guillaume Delisle, in a memoir which he read before the Paris Academy of Sciences in 1720, made the statement that Yezo was a part of Asia and that Japan was a peninsula of it. The difference in the point of view of these two men gives an idea of the confusion on the subject that existed at the beginning of the eighteenth century. There was only one way of clearing up these difficulties, and that was by actual investigation.

### THE RUSSIAN ADVANCE IN SIBERIA

During the century and a half that the cartographers were losing themselves in their speculations and paper explorations of the North Pacific the Russian trappers, traders, tribute gatherers, and missionaries were wandering over the length and breadth of Siberia and pushing their discoveries to the "Eastern" Ocean. They had not, however, a clear idea of what they were doing; they had not even a very good mental picture of the land they discovered.

By actual navigation they had learned that the Ob, Yenisei, and Lena emptied into the "Icy" Sea, that the Amur, Ud, and Okhota flowed into the Eastern Sea; but they were ignorant as to whether there existed a passage between these two seas. They {p. 4} knew that one could go by water from the mouth of the Ob to the mouth of the Lena, from the mouth of the Amur to the mouth of the Okhota, but they did not know whether one could navigate from the mouth of the Lena to the mouth of the Okhota. They were not agreed among themselves whether there was land to the north and east of the two lastnamed rivers. Many of these Siberian hunters believed that not far from the mouth of the Kolyma River a large continent (bolshaya zemlya) extended northward and that the Asiatic mainland stretched out indefinitely to the eastward. Something was also said and known of the Anadyr and Kamchatka Rivers, but they were supposed to discharge their waters into the Arctic. According to some curious Siberian maps of the late seventeenth and early eighteenth centuries eastern Asia ended somewhere near the mouth of the Okhota River and northern Asia close to the Yana River, and the two parts together, where they joined, formed a right angle. The areas which now go by the name of Kamchatka and the Chukchi Peninsula were then unnoticed. This may have been due to the Siberians' ignorance of the country or to their ignorance of the science of map making.

#### PETER THE GREAT'S INTEREST

When Peter the Great came into power he took deep interest in the activities of his energetic Cossacks and tried to give them intelligent guidance. He sent many of his Swedish prisoners of war into Siberian ports to teach his subjects to build sea-going vessels, to use nautical instruments, and to construct modern maps. Between 1700 and 1715 Kamchatka and the Kurile Islands were discovered and explored, and the *terra incognita* in Asia was pushed still farther eastward. Reports of these discoveries reached the scientific men of Western Europe, and when Peter came among them in 1716 and 1717 they discussed with him the question of the North Pacific and urged him to settle once for all the problem whether Asia and America were united. Peter accepted for himself and for his country the honor and the {p. 5} responsibility, and carried the undertaking through successfully, although at the time his success was somewhat doubted. When Bering's second expedition came to an end in 1749, Bering Strait had been discovered, the Arctic coast of Asia from the White Sea to the Kolyma River had been charted, and the North Pacific coast of America from Cape Addington to Bering Island had been placed on the map. This was Russia's share in the work of discovery and exploration, and a very important contribution to geographical knowledge it was.

# CHAPTER II

# BERING'S FIRST EXPEDITION, 1725-1730

On his return to his capital in 1718 Peter the Great went to work at once on the problem of the relation of Asia to America. He ordered two of his officers, Fedor Luzhin and Ivan Evreinov, to proceed to Asia to make certain investigations for him and "to go to Kamchatka and farther, as you have been ordered, and determine whether Asia and America are united; and go not only north and south but east and west, and put on a chart all that you see." They left Russia in 1719, reached Kamchatka in 1720, cruised among and explored the Kurile Islands in 1720 or 1721, returned to St. Petersburg in 1722 or 1723, and made a verbal report to the emperor. Just what they reported is not known, but it is certain that they did not "determine whether Asia and America are united."

### PETER THE GREAT'S ORDERS

This failure did not discourage Peter; it probably convinced him that in order to be successful the undertaking would have to be maintained on a larger scale than he had contemplated in 1718. The time was more favorable now than before for such work; the Peace of Nystad gave him the leisure and the peace of mind for planning great things. Unfortunately his health began to fail, and, as he realized that he had not long to live, he made more haste. On December 23, 1724, [2] he set matters in motion by drawing up the following orders:

- Polnoe Sobranie Zakonov Rossiiskoi Imperii, Vol. 4. Doc. 3266.
- In the present work the dates are according to the old style, at that time eleven days behind the new style.

Chichams Mayrehunogl,
NAH (Chopmachepress
Hothopoi du morò thamo,
3418 atthe Chartoob fo
Thospitathe Chartoob fo
Thospitathe Chartopudanis
Rahue f chic tipudanis
Hapanaxò. Man Thoso
Chamò Offichipanarit 6,
Thothuninogl Accarl
Muchipanarite, komo
pute monogle dunis Ma
Odhoro maphiamechie
pa u 8. mand matripo,

Trans Atenant modes.

It is in the contractor of the character but find

Μποτηοί τιρεποριμί ω=
πε επικτικ οτπεδλα επό.
ποια : παιδεσαδ . σιοπό.
πονα : παιδεσαδ . σιοπό.
ποκάπο . βερεκοιλ . προεάτο . κ. 4 . σαιπακεττι Δ.
εκαλτίτ εκαμεδ . Αλλίκι:
πίκεδ , κ. ελμοτο hix 2.
παρδεκκικό πισειμό.

שווישונים פוף בוווצנווואיונים

+ Born

No reludor

# Orders of Peter the Great for the Selection of Officers for the First Expedition<sup>[3]</sup>

#### Peter's Orders

- 1. To find geodesists who have been in Siberia and have returned.
- 2. To find among the deserving naval lieutenants or sub-lieutenants such as could be sent to Siberia and Kamchatka.

- 3. To find among the apprentices or assistant master builders one who could build there a deck ship along the lines of the big ships here. For that purpose there should be sent with him young ship carpenters, such instruments as may be needed, one quartermaster, and eight sailors.
- 4. Likewise to forward from here one and a half\* sets of sails; blocks, cables, and such like; four falconets with the necessary ammunition; and one or two sailmakers.

{p. 8}

5. If there are no such navigators in our navy, a letter should be dispatched at once to Holland that two men be sent who know the sea in the north and as far as Japan. These men should come by the admiralty post.

Reports

The Senate learns that the following named geodesists have been in Siberia: Ivan Zakharov, Peter Chichagov, Ivan Evreinov, who died, <sup>[4]</sup> Fedor Luzhin, Peter Skobeltsyn, Ivan Svistunov, Dmitri Baskakov, Vasili Shetilov, Grigori Putilov.

Admiral Sievers and Rear Admiral Senyavin recommend among the naval lieutenants Stanberg, [5] Zverev, or Posenkov; among the sub-lieutenants Chirikov or Laptev. It would be advisable to have over them as commander Captain Bering or Fonverd. Bering has been in the East Indies and knows conditions, and Fonverd has had experience as navigator.

The student of shipbuilding, Fedor Koslov, is able to build either decked or open ships if he is furnished with a plan.

It is very necessary to have as navigator or assistant navigator one who has been in North America.

Rigging is being sent. \*Two sets

The rest is all right.

Vice-Admiral Sievers has written that he has among our men navigators who know the sea and that he will send them without delay.

December 23, 1724.

- Archives of the Ministry of Marine: Papers of the Admiralty Council, 1724, No. 29, pp. 129-130. In the left-hand column are Peter's instructions, in the right is the report of the Senate or the Admiralty Council. The lines in italics are comments on the report by Peter made in his own handwriting (see Fig. 2).
- In 1720 or 1721 Evreinov and Luzhin, as stated above, went to the Kurile Islands at the order of Peter. Soon after their return Evreinov died.
- [5] I.e. Spanberg.

# UKASE TO THE GOVERNOR OF SIBERIA, PRINCE DOLGORUKOV<sup>[6]</sup>

We are sending to Siberia Fleet-Captain Vitus Bering with assistants to undertake a naval expedition and to carry out such instructions as he has from us. When he comes to you and asks help of one kind and another for the expedition you are to give it to him.

January, 1725.

### ACCOUNT OF THE EXPEDITION

On the strength of the recommendations of the Senate and the Admiralty Council the tsar selected Vitus Bering<sup>[7]</sup> to lead the expedition and gave him as lieutenants Martin Spanberg<sup>[8]</sup> and Alexei Chirikov. In the early part of January, 1725, he also drew up and signed the instructions;<sup>[9]</sup> but, owing to his failing health, he had to leave the execution of them to his friend Count Apraksin.<sup>[10]</sup> The death of Peter on January 28, 1725, did not in the least {p. 9} disturb the plans of the undertaking. Catherine was determined to carry out all the policies and ambitions of her husband. Already, on January 24, the vanguard of the party had left the capital, but Bering and several others did not leave until February 5, the day the instructions were handed to him, as may be read in the report of Bering which follows.

- Archives of the Ministry of Marine: Papers of the Admiralty Council, 1724, No. 29.
- Vitus Bering was born at Horsens, Denmark, in the year 1681. As soon as he was old enough he went to sea and in 1703 made a voyage to the East Indies. In 1704 he joined the Russian navy with the rank of sub-lieutenant. He rose gradually in the service, being made lieutenant in 1707, lieutenant-captain in 1710, captain of the fourth rank in 1715, captain of the third rank in 1717, captain of the second rank in 1720, and captain of the first rank in 1724, when he was put in charge of the expedition. For a fuller account of Bering's life the reader is referred to Peter Lauridsen's "Vitus Bering," transl. by J. E. Olson, Chicago, 1889.

- [8] Spanberg was a Dane and Chirikov a Russian.
- [9] Printed below, pp. 10-11, in Bering's report.
- Nartov's account of the last days of the monarch (Razskazi Nartova o Petre Velikom, edited by L. N. Maikov, St. Petersburg, 1891, p. 99) shows how important the latter regarded the expedition:

"In the beginning of January, 1725, Peter was realizing that he had not long to live, yet his unconquerable spirit was busily at work for the good of the country. With his own hand he drew up the instructions relative to the Kamchatka expedition, which should determine the relation between Asia and America. He also selected the officers for this work—Vitus Bering, Martin Spangenberg [this was the usual way of writing it at this period], and Alexei Chirikov.

"I was then almost constantly with the Emperor and saw with my own eyes how eager His Majesty was to get the expedition under way, being, as it were, conscious that his end was near. When all had been arranged he seemed pleased and content. Calling the general-admiral [Count Apraksin] to him he said: 'Bad health has obliged me to remain at home. Recently I have been thinking over a matter which has been on my mind for many years, but other affairs have prevented me from carrying it out. I have reference to the finding of a passage to China and India through the Arctic Sea. On the map before me there is indicated such a passage bearing the name of Anian. There must be some reason for that. In my last travels I discussed the subject with learned men, and they were of the opinion that such a passage could be found. Now that the country is in no danger from enemies we should strive to win for her glory along the lines of the arts and sciences. In seeking such a passage who knows but perhaps we may be more successful than the Dutch and English, who have made many such attempts along the American coast. I have written out these instructions and, on account of my health, I entrust the execution of them, point by point, to you, Feodor Matveyevich."

# REPORT OF FLEET-CAPTAIN BERING ON HIS EXPEDITION TO THE EASTERN COAST OF SIBERIA [11]

To the Most Enlightened, August, and Great Empress of All the Russias [is submitted] a short account of the Siberian Expedition undertaken by Her Imperial Majesty's humble servant. Fleet Captain V. I. Bering.<sup>[12]</sup>

On February 5, 1725, I received from Her Imperial Majesty the Empress Catherine Alexeyevna, <sup>[13]</sup> of illustrious and immortal memory, the instructions drawn up by the hand of His Imperial Majesty Peter the Great, of deserving and eternal fame, a copy of which follows:

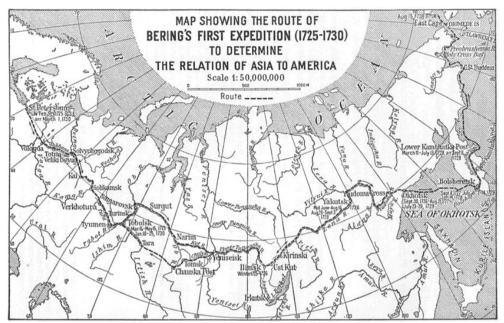


Fig. 3—Map showing the route of Bering's first expedition. Scale 1:50,000,000. Of the land journey, between St. Petersburg and Okhotsk, both the outward and the return routes are shown; of the sea voyage, between Okhotsk and Bering Strait (overland across Kamchatka), only the outward route is shown. (Based, for the land journey, on the text herewith and the tables (see <a href="bibliography">bibliography</a>) of Bering's report, and, for the sea voyage, on the map, reproduced in <a href="Fig.6">Fig.6</a>, accompanying Berkh's work of 1823 (see <a href="bibliography">bibliography</a>), which is based on the log book kept by midshipman Peter Chaplin.)

{p. 11}

- 2. Sail on these boats along the shore which bears northerly and which (since its limits are unknown) seems to be a part of America.
- 3. Determine where it joins with America, go to some settlement under European jurisdiction; if you meet a European ship learn from it the name of the coast and put it down in writing, make a landing to obtain more detailed information, draw up a chart and come back here.<sup>[14]</sup>

In the orders given me by General-Admiral Count Apraksin<sup>[15]</sup> it was stated that I was to ask for mechanics and supplies from the provincial government at Tobolsk and that I was to make monthly reports to the Admiralty College.<sup>[16]</sup>

On January 24, before I received the instructions, there was dispatched by the Admiralty College in the interest of the expedition one of my lieutenants with 26 men and 25 wagonloads of materials. Altogether there were under my command 33 men, and they were sent by way of Vologda. From St. Petersburg to Tobolsk we passed en route the following cities: Vologda, Totma, Veliki Ustyug, Solvychegodsk, Kai, Solikamsk, Verkhotura, Turinsk (also called Epanchin), and Tyumen. [17]

On March 16 Tobolsk was reached and there we remained until May 15 because of the cold weather. During the stay I requisitioned the necessary material for the expedition. On May 15 we

started down the Irtish to Samarovsk in four boats, known in Siberia as *doshcheniki*.<sup>[18]</sup> They were loaded with supplies brought from St. Petersburg as well as other things gathered at Tobolsk. In the last-named city there were added to my company, at my request, a monk, a commissar, petty officers, and soldiers to the number of 34.

From Samarovsk I sent ahead my marine guard, [19] who carried with him orders from the provincial government of Tobolsk to the towns along the way to have boats prepared at Yeniseisk and Ust-Kut. [20] but {p. 12} he himself was to proceed to Yakutsk. After leaving Samarovsk we went up the Ob to Surgut and to Narim, thence up the river Ket to Makovska Post. [21] Along the course that we followed from Tobolsk to Makovska live the Ostyaks, [22] who were formerly idolaters but through the labors of Metropolitan Philophei<sup>[23]</sup> of Tobolsk were converted to Christianity in 1715. We proceeded overland from Makovska to Yeniseisk and there went aboard four boats and worked our way up the rivers Yenisei and [Upper] Tunguska to the mouth of the Ilim River. On the Tunguska there are three rapids (poroga) and several rocky shoals (shkver). In the rapids there are large submerged rocks across the whole width of the stream so that a boat can get through in only one or two places; the shoals likewise have rocks above and below the surface but they [the shoals] are not very large. The shoals differ from the rapids in that the former have little water and continue for a verst or two at a stretch, which causes some trouble in getting over them. At Yeniseisk I took for my service, in accordance with instructions from Tobolsk, 30 carpenters and blacksmiths. The rapids and shoals made it impossible to go up the Ilim to Ilimsk, and on that account there were sent out from that town smaller craft. On these the heavier materials were taken to Ilimsk, but the lighter were transported to the same place in the course of the winter.

Lieutenant Spanberg with 39 men, carpenters and laborers, was sent overland to Ust-Kut, where, during the winter, they constructed 15 barges for taking the men and supplies down the Lena to Yakutsk. With the other members of the party I wintered at Ilimsk because there were not enough accomodations for all at Ust-Kut and we could not go through to Yakutsk owing to the snow and cold, the lack of teams, and the uninhabited country. According to orders from Tobolsk we were to receive our food supplies from Irkutsk and Ilimsk, as no grain grows at Yakutsk. During the winter I went from Ilimsk to Irkutsk to consult with the voivode<sup>[24]</sup> of that city, who formerly held a similar position at Yakutsk, about that country, of which we knew very little, and to find out the best way of going from there to Okhotsk and Kamchatka. Towards the end of the winter I took over to Ust-Kut {p. 13} my whole company, which included 20 carpenters and blacksmiths from Irkutsk and two coopers from Ilimsk.

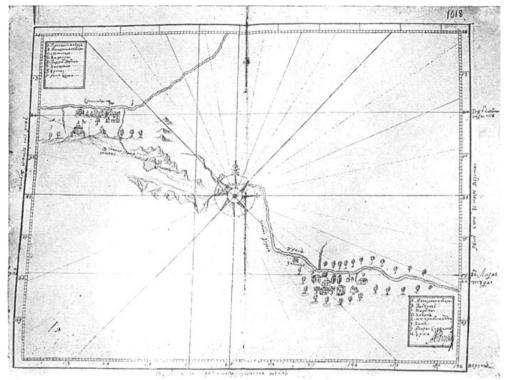


Fig. 4—Facsimile of map showing the route of Bering's first expedition across the Stanovoi scarp from Yudoma Cross by way of the Urak River to Urak near Okhotsk. (Drawing by Spanberg found among the Bering Papers No. 24 in the Archives of the Ministry of Marine in Petrograd.)

Translation of key: Upper left (village of Yudoma Cross): A, powder house; B, warehouse; C, living quarters; D, barracks; E, underground room (cellar?); F, guardhouse; G, native huts; J, Yudoma River.

(Dotted lines indicate winter route. In summer goods were portaged from Yudoma Cross to the headwaters of the Urak.) Lower right (village of Urak): *A*, warehouse; *B*, cemetery; *C*, barracks; *D*, tavern; *E*, pilot's house; *F*, bathhouse; *G*, storerooms of employees; *H*, native huts.

Along the Tunguska, Him, and Lena Rivers, as far as the Vitim, <sup>[25]</sup> live the idolatrous Tungus who have deer for riding, but those who have no deer make their homes along the banks of streams and subsist on fish and get about in birch canoes.

In the spring of 1726 we left Ust-Kut in 15 barges and went down the Lena to Yakutsk. From the Vitim down along the Lena, on both banks, live the Yakuts and a small number of Tungus. The Yakuts have many horses and cattle which supply them with food and clothing, but those that have but few of these animals live on fish. They are idolaters; they worship the sun and the moon and, of the birds, the swan, the eagle, and the raven. They hold in high respect their priests, whom they call *shamans*, who keep in their possession small idols (*bolvanov*) known to them as *shaitany*. They claim to be of Tatar origin.

On arriving at Yakutsk I called for help to assist my men on the barges, and, as soon as they came, I dispatched Lieutenant Spanberg in 13 of the boats that were built at Ust-Kut and drew but little water down the Lena to the Aldan and from there up the Maya and the Yudoma. These barges were loaded with materials which could not be transported overland, besides other naval and land stores. I had hoped that this freight could be taken by water as far as Yudoma Cross, [26] a much cheaper way than sending it by horses. That same summer I, with a small number of my men, went from Yakutsk to

Okhotsk on horseback, taking with us a pack train, each horse carrying only a five-pood<sup>[27]</sup> load, and in this manner we brought over sixteen hundred poods of provisions. It was impossible to make use of wagons owing to the mud and the hills. At Okhotsk Post there are only ten Russian dwellings. Lieutenant Chirikov was left behind to winter at Yakutsk with the understanding that he was to come overland to Okhotsk in the spring.

Towards the end of December, 1726, I received word from Lieutenant Spanberg that his boats were ice-bound in the Gorbea River, <sup>[28]</sup> about 450 versts from Yudoma Cross, and that he had made sleds and was hauling on them the most needed material. I made up a party from my own men and those of the *ostrog* and gave them dog teams and supplies, and sent them to the relief of the lieutenant. He arrived with his company about the first part of January, 1727, without, however, bringing in any of the material, which he left in four different places along the uninhabited trail. They had been on the road ever since November 4 and during that time had suffered greatly from hunger, having been compelled to eat the dead horses that had dropped by the wayside, the harness, their leather clothing, and boots. Fortunately they found at Yudoma Cross the 150 poods of flour which we had left behind when some of our horses gave out.

{pp. 14, 15}

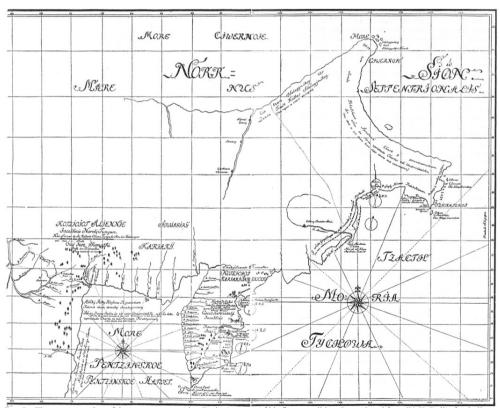


Fig. 5—The eastern section of the map accompanying Bering's report of his first expedition. Reproduced from W. H. Dall's facsimile (Appendix No. 19, *U. S. Coast and Geodetic Survey Rept. for* 1890, Pl. 69) of a copy of the map prepared for use in Sweden, with transliteration of the Russian names, in 1889 in the collection of Baron Klinckofström. Compare with Bering's route and the coast outlines on Figs. 3 and 6.

Along the Aldan and Maya live the same kind of Yakuts as those on the Lena; but on the Yudoma, that part which is near Okhotsk Post, are the wandering coast Tungus, or Lamuts, as they call themselves. They have many deer, on the backs of which they ride summer and winter and which, as well as the wild deer, supply them with their food and clothing. Here, too, are to be seen the pedestrian Tungus who live near the sea and along the banks of the streams and depend on fish for their sustenance. They have the same religion as the Yakuts.

About the first part of February I gathered 90 men and several dog teams and gave them to Lieutenant Spanberg with orders to bring in whatever was left on the Yudoma. He himself returned during the first days of April, but some of his men did not come in until the middle of the month. Even then they failed to bring in everything, and it was necessary to send another party of 27 men to Yudoma Cross, which stayed away until May but brought in all the material on pack horses. In these regions people never go in winter from Yakutsk to Okhotsk or other far-off places on horseback; they go on foot, dragging behind them sleds—the kind we used between the Gorbea and Okhotsk—with such things as are needed, each sled carrying from 10 to 15 poods. A trip like this takes from eight to ten weeks. The snow here is sometimes seven feet deep, and in places even deeper, and people who travel in winter dig their way through the snow to the ground and there pass the night.

On June 30, Lieutenant Spanberg sailed for the mouth of the Bolshaya River on his newly built ship<sup>[29]</sup> which was loaded with all the materials. He had orders to discharge the cargo, send one of the petty officers with carpenters to Kamchatka to prepare ship timber, and return himself to Okhotsk.

Lieutenant Chirikov came from Yakutsk July 3, bringing with him in accordance with my instruction 2,300 poods of flour. We loaded the flour on Spanberg's ship, which had returned, and on an old boat, [30] which had come in from the Bolshaya River, and sailed with my company for Bolsheretsk Post on August 21. The supplies that were still in the boats on the Gorbea I sent back to Yakutsk in charge of the pilot and the men who had been detailed to watch over them, with orders to get a receipt for them and then hasten back with some part of the {p. 17} supply of iron and tar and join me in Kamchatka in 1728. At the mouth of the Bolshaya River we had to discharge the cargo into small boats and take it to Bolsheretsk. This post had only 14 Russian houses. The heavier materials and part of the supplies were loaded into small boats and sent up the Bystra River, [31] a stream with a swift current, to within 120 versts of the Upper Kamchatka Post. That same winter we left Bolsheretsk on dog teams for the Upper and Lower Kamchatka Posts. Each evening we made a camp in the snow and covered over the opening. This country has some bad blizzards, called purgas, [32] and if a person is hit by one of them in an open place without having time to construct a shelter he is in danger of being snowed over and freezing to death. In the upper ostrog there are 17 houses; in the lower, 50; and in the other place, where the church is, there are 15 more. In all three places there lived, during our stay, not more than 150 persons [Russian]; their chief occupation is collecting tribute. The natives who drove the teams that brought us over from Bolsheretsk prepared 300 poods of whale blubber from a whale that had been washed ashore in the fall. In place of money they [the natives] were given Chinese tobacco. In southern Kamchatka live the Kurils, in the northern the Kamchadals. They have a common language, but there are a few minor differences. A small number of these people are idolaters. The others do not believe in anything and are strangers to all good customs (i chuzhdi vsiakvkh dobrykh obychaey). Neither the natives of Kamchatka nor the Russians who live there sow any grain. Of domestic animals they have only the dog, which is used for driving, hauling, and for furnishing clothing. The food of the natives consists of fish, roots, berries, wild birds, and sea animals in season. In the neighborhood of the Yakutsk monastery, which is about a verst from the Kamchatka church, there are raised at the present time oats, hemp, and radishes. Turnips are cultivated in all three ostrogs, and they reach such a size as is seldom seen in Russia, four of them making a pood. I took over to the monastery above mentioned some rye and barley and had it sown, but whether it matured

or not I cannot tell, for sometimes early frosts kill the crop. In cultivating the soil the people are handicapped by lack of draft animals.

From all aborigines under Russian jurisdiction tribute in fur is collected. The natives have many evil practices. If a woman or a beast gives birth to twins one of them must be killed at once. Not to do so {p. 18} is a great sin. It is a practice among the Kamchadals, if one of them is very sick, even a father or a mother, to take him out into the forest and leave him there, be it summer or winter, with just enough food to last a week, and as a result many die. The homes of the dead are not again occupied, and the dead themselves are not buried but are thrown into the woods, where the dogs devour them. [33] The Koryaks burn their dead; this custom is now forbidden, but the law is not strictly enforced.

When I reached Lower Kamchatka Post the timber for our ship was in large part ready. We went to work on her April 4, 1728, and with the help of God had her completed by July 10.<sup>[34]</sup> The timber we hauled on dog teams. Tar, since we had not brought any with us and the natives had none on hand as they did not know how to make it, we manufactured out of a tree known there as *listvennik*.<sup>[35]</sup> For lack of anything better to take along on the sea voyage, we distilled liquor from grass by a process known in that country;<sup>[36]</sup> salt we boiled out of sea water; butter we made from fish oil; and in place of meat we took salt fish. We had on board enough provisions to last 40 men a year. On July 14 we sailed from the mouth of the Kamchatka River out to sea and followed the course laid down by the instructions of His Imperial Majesty Peter the Great and here marked on the chart.

On August 8, when we were in latitude 64° 30′ N., eight men who claimed to be Chukchi (a people known for a long time to the Russians of the country) rowed to us from the shore in a leathern boat and, when near, asked who we were and why we came. On being invited on board, they put one man over, who, with the help of large inflated seal bladders, swam over to have a talk with us. A little later the boat moved up to us and the men in it told us that large numbers of Chukchi live along the shore, that a short distance from here the coast turns to the west, and that not far ahead of us is an island. We located this island, which we named St. Lawrence, in honor of the day, and found on it a few huts but no people, although I twice sent the midshipman to look for them.

By August 15 we came to latitude 67° 18′ N. and turned back because {p. 19} the coast did not extend farther north and no land was near the Chukchi or East Cape and therefore it seemed to me that the instructions of His Imperial Majesty of illustrious and immortal memory had been carried out. Had we gone on and met with unfavorable winds we might have been prevented from returning to Kamchatka that season, and to have wintered where we were would not have been wise because there was no wood of any kind and the native population does as it pleases, is not under Russian control, and has nothing to do with the Russian tribute collectors. [37]

From the mouth of the Kamchatka River to the point from which we turned back the coast is mountainous, almost as straight as a wall, and covered with snow even in summer.

On August 20 there came to our ship four boats containing 40 Chukchi like those who had visited us before. They offered for sale meat, fish, {p. 20} water, about 15 red and white fox skins, four walrus tusks—all of which they disposed of to the crew for needles and such like articles. They told us that their relatives go to the Kolyma on deer and not by boat, that farther along the coast live some of their people, that they had known the Russians for a long time, and that one of their number had been at Anadyrsk Post to trade. The rest of their conversation did not differ greatly from what was said by those who had been to see us before. On September 2 we sailed into the mouth of the Kamchatka River and passed the winter in the Lower Kamchatka Post.

Having repaired the ship, which had been laid up, we left the mouth of the Kamchatka River on June 5, 1729, and set an easterly course, because the inhabitants of Kamchatka said that in clear weather land could be seen across the sea. We made a careful search for it over a distance of 200 versts but could not find it. We circumnavigated and charted the southern part of Kamchatka, which up to this time had not been surveyed, and then sailed to the mouth of the Bolshaya River and from there to Okhotsk Post. At the request of the authorities at Yakutsk I left with the government officials in charge of the posts of Lower Kamchatka and Bolsheretsk 800 poods of flour, dried meat, salt, and groats.

It was July 23 when we reached the mouth of the Okhota River, where I handed over the ship and all that went with it to the officer in command. We hired horses and went to Yudoma Cross, and from there we proceeded by boats and rafts down the Aldan to the portage (*belskoi perepravy*) and lower, where we again took horses and rode on to Yakutsk. From Okhotsk to Yakutsk it took us from July 29 to August 29 and to September 3. [38] On September 10 we went in two boats up the Lena and proceeded until October 1, when we were blocked by ice and therefore spent a part of the autumn in the village of Peleduye. [39] By October 29 there was sufficient snow on the ground, and the banks of the Lena were firm enough on account of the ice to permit us to go on. We followed the [Upper] Tunguska and the Yenisei to Ilimsk and Yeniseisk, passing Russian settlements on the way. From Yeniseisk to Tomsk we continued along the river Chulym, [40] meeting with more Russian settlements and villages of newly converted Tatars. Between Tomsk and Chauska Post [41] we passed through other Russian settlements. From Chauska to Tara we crossed the Barabinsk Steppe, from Tara to Tobolsk we followed the river Irtish and met with Tatar villages. At Tobolsk we arrived January 10, 1730, and left there on the 25th of the same month for St. Petersburg, going over the same country as on the outward journey to Tobolsk. On March 1 we reached St. Petersburg.

Zapiski Voenno-Topogr. Depo, Vol. 10, pp. 69-75, St. Petersburg, 1847. The original report in manuscript is in the Archives of the General Staff, Section X, No. 566. [A translation of the published version appeared (pp. 135-143) in W. H. Dall: A Critical Review of Bering's First Expedition, 1725-30, Natl. Geogr. Mag., Vol. 2, 1890, pp. 111-169.—EDIT. NOTE.]

<sup>[12]</sup> Vitus Ivanovich Bering. Bering's father's name was Jonas.

<sup>[13]</sup> Catherine I, second wife of Peter, who succeeded him to the throne on February 8, 1725, and reigned until her death on May 6, 1727.

Polnoe Sobranie Zakonov Rossiiskoi Imperii, Vol. 7, Doc. 4649.

<sup>[15]</sup> Feodor Matveyevich Apraksin (1671-1728), one of Peter's right-hand men. See also footnote 10.

<sup>[16]</sup> The Admiralty College was created in 1718 and became a Ministry in 1802.

- For the route of the expedition, see map, Fig. 3. Most of the towns named, from Kai eastwards, were posts and stopping places for Siberian hunters and traders. Verkhotura (Upper Tura) was founded in 1598, Tyumen in 1586, and Tobolsk in 1587. Turinsk was also called Epanchin because a Tatar chief of that name lived here before the Russians came.
- A *doshchenik* "is built of boards without a keel, flat-bottomed, about 35 to 40 feet long; rows and steers with long sweeps, two men to each; is furnished with a mast, and one square sail, and named from *dosok*, a board." (Martin Sauer: An Account of a Geographical and Astronomical Expedition to the Northern Parts of Russia, . . . by Commodore Joseph Billings . . . , London, 1802, p. 20, footnote.)
- [19] Peter Chaplin.
- Ust-Kut (Mouth of the Kut), where the Kut falls into the Lena and marks the head of navigation.
- [21] Built as a palisaded fort (*ostrog*) in 1619.
- [22] In the sixteenth and seventeenth centuries they made trouble for the Russians, but they are of no importance now. In 1911 the total number of Ostyaks in Siberia was 20,000.
- Philophei (Leszczynski) (1650-1727). In 1702 Peter put him in charge of the Siberian missions, and it is recorded that through his efforts 40,000 natives were converted to Christianity.
- Mikhaelo Izmailov, voivode from October, 1724, to April, 1731. In the Annals of Irkutsk (V. P. Sukachev: Pervoe stolyetie Irkutska, St. Petersburg, 1902, pp. 133-134) it is recorded that Spanberg and "Ivan Bering" were there in the course of this winter.
- The Vitim is a right branch of the Lena flowing into it in 113° E. (see Fig. 3) and is known for its fine sables. In 1911 the Tungus, including the Lamuts, numbered 75,204; the Yakuts 245,406.
- At the headwaters of the Yudoma, where navigation ceases, there was erected a cross, hence the name Yudoma Cross. For this part of the route, see map. Fig. 4.
- [27] A pood is about 36 pounds.

- [28] A left tributary of the Yudoma near its mouth. Probably the Derbi River of today.
- [29] The Fortune.
- [30] The *Lodiya*.
- The Bystra (Swift), a branch of the Bolshaya, is full of rapids and shoals and is difficult to navigate. From Bolsheretsk to Lower Kamchatka Post the distance is 883 yersts.
- "The poorga raged with redoubled fury; the clouds of sleet rolled like a dark smoke over the moor, and we were all so benumbed with cold that our teeth chattered in our heads. The sleet, driven with such violence, had got into our clothes and penetrated even under our parkas, and into our baggage." (Peter Dobell: Travels in Kamchatka and Siberia, 2 vols., London, 1830; reference in Vol. I, p. 102.)
- A fuller and better account of the natives is to be found in S. P. Krasheninnikov's "History of Kamchatka," St. Petersburg, 1755, and G. W. Steller's "Beschreibung von dem Lande Kamtschatka," Frankfort and Leipzig, 1774.
- [34] She was christened *St. Gabriel*.
- [<u>35</u>] Larch.
- According to Steller the liquor is made in the following manner:

"Der Brandtewein wird aber folgendermassen angesetzt. Man gieset auf 2 Pud süsses Kraut 4 Eimer warmes und laues Wasser, leget zum Ferment entweder was von der Destillation übrig geblieben hinein, wovon er aber einen üblen Geruch oder Geschmack bekommt, oder Beeren von Schimalost ["Shimalost" is the Kamchatka honeysuckle bush (Lonicera caerulea) which bears delicious blue berries.—L. Stejneger.] wovon er sehr stark, angenehmer wird, und mehr Brandtewein giebet, oder man fermentiret ihn mit eingesauertem Mehl; nach Verlauf 24 Stunden wird er destilliret, und bekommt man einen Eimer Brandtewein." ("Beschreibung von dem Lande Kamtschatka," p. 86.)

On August 13, having reached 65° 30′, Bering called his officers together to discuss the question whether to go on or turn back. He said to them:

"Since we have come to latitude 65° 30' N. and according to my opinion and the statements of the Chukchi, we have reached and passed the most easterly point of their land, the question is now, shall we go farther north? If so, how far? When should we begin to look for harbors? Where does it seem best—looking at it from the point of view of best serving our country—to go for the winter in order to protect men and ship?" The officers were divided in opinion. Spanberg, the senior officer, said: "Having come as far north as we have, and since on the Chukchi coast there are no harbors nor wood . . . so that we could preserve ourselves in such winter weather as we have in this region; and since these natives are not peaceful . . . I suggest that after we have gone on the course we are on until the sixteenth of this month, and if by that time we are not able to reach sixty-six degrees, we should then in God's name turn about and betimes seek shelter and harbor on the Kamchatka River, whence we came, in order to save men and ship." Chirikov made this argument: "As we have no positive information as to the degree of north latitude Europeans have ever reached in the Arctic Ocean on the Asiatic side we can not know with certainty whether America is really separated from Asia unless we touch at the mouth of the Kolyma, or at least the ice, because it is well known that there is always drift ice in the Arctic Ocean. Therefore it seems to me that according to your instructions we ought to sail without questioning—unless we are hindered by the ice, or the coast turns to the west-to the mouth of the Kolyma, as your instructions demand [a place under European jurisdiction?] But should the land continue still farther to the north, it would be necessary on the twenty-fifth of this month to look for winter quarters in this neighborhood, and above all opposite Chukotski Cape, where, according to the accounts of the Chukchi through Peter Tatarinov, there is a forest. And if up to that time winds are contrary, then look there by all means for a place to winter." (Zapiski Hydrogr. Depart., Vol. 8, pp. 550-552, St. Petersburg, 1850.)

[For details on the sea voyage, the most important part of the expedition, which Bering in this report deals with only briefly, the main source of information is the midshipman Peter Chaplin's log book, an abridged version of which, with map (cf. Fig. 6), was published by Berkh in 1823 and translated by Dall in 1891. Polonskii's discussion of the first expedition, from which the above quotation is taken, is likewise of value. A narrative based on Berkh and Polonskii will be found in F. A. Golder's "Russian Expansion on the Pacific," pp. 140-147. For the references, see the bibliography.—EDIT. NOTE.]

- Peleduye is at the mouth of the river of the same name, a branch of the Lena.
- [40] A tributary of the Ob (see Fig. 3), lined with villages of Chulym Tatars.
- On the Chaus River, founded in 1713. It is 223 versts from Tomsk.

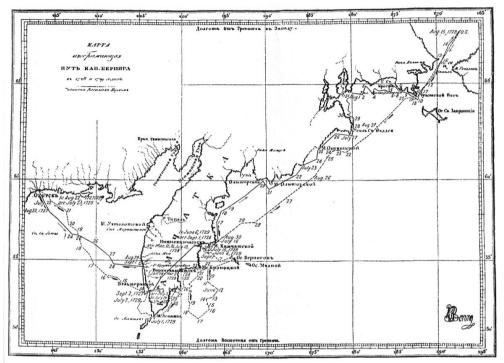


FIG. 6—Facsimile of Berkh's map of 1823 (see <a href="bibliography">bibliography</a>) showing the route of Bering's first expedition from Okhotsk to Bering Strait and return. Mean meridional scale 1:16,000,000 (originally 1:9,000,000). The dates have been identified and added from Berkh's abridged version of midshipman Peter Chaplin's log book. On sea they represent noon positions. Berkh's plotting of the ship's tracks has been slightly modified for August 18-20 and August 29, 1728. It would also seem as if the position of the tracks on August 10, 1728 (Bering's report implies that a landing was made on St. Lawrence Island, cf. p. 18) and June 10-17, 1729 (Chaplin's log book) might be susceptible of other interpretation. But otherwise, so far as known, Berkh's map is the standard, and only modern, reconstruction of the tracks of Bering's vessels on his first expedition. It does for that expedition what Captain Bertholf's map (Pl. 1) does for the second. The vessels in which the several sections of the tracks shown were sailed are: August 22-September 2, 1727, Fortune (Bering and Spanberg) and nameless vessel (Chirikov and Chaplin; it is this vessel's track that is shown); July 15-September 1, 1728, St. Gabriel; July 14-23, 1729, St. Gabriel; July 14-23, 1729, St. Gabriel.

# CHAPTER III

# **GVOZDEV'S VOYAGE TO AMERICA IN 1732**

#### SHESTAKOV'S EARLIER EXPEDITION

After the Russians had conquered Kamchatka they pushed northward and established trading relations with the natives of East Cape. While they were in that neighborhood the traders heard that across from the cape there was a large country (*bolshaya zemlya*), and occasionally they saw the inhabitants of that country who were held captive by the Chukchi. The adventurous Cossacks decided to subdue these people, as well as the Chukchi, and force them to pay tribute. One of their leaders, Afanasi Shestakov, went to St. Petersburg to persuade the government to let him undertake this task. On March 23, 1727, the Senate gave him the necessary authority<sup>[1]</sup> and force for the work in hand. It was Shestakov's plan to attack by land and sea the Chukchi and other hostile natives on the mainland and when they were conquered to send a force to the land beyond East Cape. With that in view the Cossack leader took possession in 1729 of all the sea-going vessels Bering had left behind him at Okhotsk.

The campaign of 1730 ended disastrously for the Russians. Some of the boats were wrecked, the land forces were either waylaid or defeated in open fight, and in one of these Shestakov lost his life. Out of all this great undertaking only one important thing was accomplished—the sighting of new land opposite East Cape.

[1]

Polnoe Sobranie Zakonov Rossiiskoi Imperii, Vol. 7, Doc. 5049.

#### GVOZDEV'S EXPEDITION

Shestakov was succeeded in command by Dmitri Pavlutski, captain of dragoons and a well-known Chukchi fighter. In addition to the other information about the "large country," Pavlutski had received in 1730 the report of one Melnikov on {p. 22} that subject which tended more and more to confirm him in the belief that such a *bolshaya zemlya* really existed. During the winter of 1731-1732 Pavlutski sent word to the officers of the *St. Gabriel* who were with the ship at Lower Kamchatka Post to bring him supplies to the Anadyr in the spring and after that go in search of the land opposite East Cape. [2] When the time came for sailing only one of the officers, Michael Spiridonovich Gvozdev was physically fit for duty, and he took command of the ship and set the course for the *bolshaya zemlya*. His achievement did not impress Pavlutski very much, and it was not until several years later that he was made to write out his report, which, with unimportant sections omitted, runs as follows: [3]

In May, 1732, we received orders from Major Pavlutski, who was at the time at the Anadyr fort, to go aboard the *St. Gabriel* with the pilot and underpilot and sail around Kamchatka Cape to the mouth of the Anadyr and opposite Anadyrski Cape to what is known as the "large country," examine and count the islands there, and gather tribute from

the inhabitants. On July 23 we left Kamchatka River, and four days later Kamchatka Cape was doubled. We came to Anadyrski Cape August 3 and from there went to the islands to collect tribute. Moshkov told us of an island Bering had discovered, and we sailed about in order to find it. By this maneuvering we reached the southern part of Chukotski Cape, where, on August 5, we anchored three versts from shore. It was calm, and I went on land to examine the coast and fetch drinking water. Close to the shore we observed a small fresh stream into which we pulled. The country seemed uninhabited; but not far from where we stood was a herd of deer, numbering about 150 or more, guarded by two men, who ran away on seeing us. I killed two of the deer, filled two barrels with water, and went on board.

The next day two Chukchi came toward the ship in two *baidars* but would not approach near enough so that we could enter into conversation with them. When they had looked at us for a time they pulled away. On the morrow I, with nine men, went to the spot from which I had seen the natives issue the day before, but all that we found there were two huts of earth and whalebone. As we started back we caught {p. 23} a glimpse of two men who ran away on seeing us. We got under sail on the 8th, steering for an island on the course suggested by Moshkov. On the following day Fedorov sent me a note saying that in his opinion we had not yet reached the place in question [large country] since we were still south of Chukotski Cape, and asked for my opinion. On the 10th we sailed back to the spot where we had been a few days before and took on fresh water. Two days later we ran into a calm and anchored. On going ashore we saw two huts and people, who, on noticing us, pulled away from the land in three *baidaras*. We managed to get into conversation with them and asked them for tribute, which they refused to give. Having a fair wind on the 15th we went on our way and on the 17th sighted an island, but on account of the head wind we could not approach it but had to keep close to Chukotski Cape.

Here we saw many Chukchi, with whom we tried to enter into conversation but without much success. When the wind shifted once more to fair we steered again for the northern end of the island [one of the Diomedes]. Our attempt to land was resisted by a shower of arrows, to which we replied with muskets. After a great deal of difficulty the natives told us that they were Chukchi and that some of their people had fought with the other Chukchi against Pavlutski. In cruising about the island, which is about two and a half versts long and a verst wide, we came across other natives, but all refused to pay tribute. We made a landing and examined their homes, and from the island we saw the "large country". It was near one o'clock of the morning of August 20 when we left the first island, and six hours later we anchored off the second, which is smaller than the first, and about half a mile distant. A ship's boat and a *baidara* were sent to the shore, but meeting with an unfriendly reception they returned.

About three o'clock of the afternoon of August 21 at we sailed for the "large country" and anchored about four versts from its shore. It was now Fedorov's watch, and he, without consulting any one, gave orders to weigh anchor and approach the southern point of the shore. From there we could see huts, but in spite of our best efforts we did not come as close to them as we wished on account of the head wind and the shallow water. The breeze veering to north-northwest, we were obliged to stand out to sea on a southwest course and by doing so came to the fourth island on the 22nd. A strong wind was blowing, and when we tried to approach the shore the sails gave way. The sailors then came to me and asked that we return to Kamchatka because of the lateness of the season and the stormy weather. I referred them to the underpilot without whose consent I could not order such a move. In the meantime there came to us from the island a Chukchi in a leather boat which had room for

but one man. He was dressed in a shirt of whale intestines which was fastened about the opening of the boat in such a manner that no water {p. 24} could enter even if a big wave should strike it. He told us that Chukchi lived in the "large country," where there were forests, streams, and animals. We had no opportunity of going ashore, and from the distance we could not tell whether all that he told us of the "large country" was true or not. When he was gone the sailors spoke to me again about returning to Kamchatka, and I answered them as before. Then they held a council and drew up a petition addressed to me and the underpilot, enumerating many reasons why we should go back. Taking these arguments into consideration we decided to return and entered the mouth of the Kamchatka River September 28.

Outside of the islands enumerated we saw no others, and the reason for not indicating their exact position is that the log book Fedorov and I kept was sent to Okhotsk in 1733. Another reason is that Fedorov when on watch often failed to make any observations in the journal. On returning to Kamchatka I asked his aid in drawing up a map, but he refused to join me; and it was impossible for me to undertake it alone, for the reasons just enumerated.

From his own account it is quite evident that Gvozdev was not aware that he had sighted the American coast. He thought he had discovered an island. He says that after anchoring near the first and second islands he steered for the "large country" [third island] and from there to the "fourth island." This is all that is known of Gvozdev's voyage.

- In the "Lettre d'un officier de la marine russienne," 1753 (see <a href="bibliography">bibliography</a>), the statement is made that Pavlutski ordered Gvozdev to bring the provisions left by Bering to the country of the Chukchi, whom Pavlutski was fighting. Gvozdev could not find Pavlutski and therefore started back and accidentally ran into the American coast.
- Archives of the Ministry of Marine: Papers of Count Chernishev, 1762-1768, No. 367. See also *Zapiski Hydrogr. Depart.*, Vol. 9. pp. 88-103, St. Petersburg, 1851.

## CHAPTER IV

# BERING'S SECOND EXPEDITION, FROM ITS INCEPTION TO THE BEGINNING OF THE SEA VOYAGE

When Bering returned to Russia he made his report to the Empress and to the officers of the Admiralty and the Senate and tried to persuade them that "the instructions of His Imperial Majesty... had been carried out." Some clapped their hands while others shrugged their shoulders. The doubters maintained that as long as the coast and waters between the Kolyma River and East Cape were unexamined the problem of the relation of Asia to America was unsolved. They were not without arguments. They called attention to the numerous Siberian rumors that a large body of land (bolshaya zemlya) existed north of the Kolyma River and another east of East Cape. Were these two or more distinct continents or islands or were they one? Were they part of Asia or part of America? These and such like questions were asked. They were fair questions. Bering was expected to answer them but could not answer them satisfactorily.

### BERING'S PROPOSAL OF A SECOND EXPEDITION

He was not altogether discredited; for it was realized that he had done a good piece of work, even if he had not done it as well as he should. That he had ability no one doubted, and it was believed that with his experience and the lesson taught him he would do much better if he were given another chance. Bering, no doubt, desired another chance, and he submitted to the Empress the following propositions<sup>[1]</sup> which would tend to encourage her to send another expedition.

{p. 26}

- 1. According to my observation the waves of eastern Kamchatka are smaller than in other seas, and I found on Karaginski Island large fir trees that do not grow on Kamchatka. These signs indicate that America, or some other land on this side of it, is not far from Kamchatka—perhaps from 150 to 200 miles. This could easily be ascertained by building a vessel of about 50 tons and sending it to investigate. If this be so [the existence of such a country], a trade might be established between the empire and the inhabitants of those regions.
- 2. Such a ship should be built in Kamchatka, because the necessary timber could be obtained more easily. The same holds true in the matter of food—fish and game are especially cheap there. Then, again, more help may be had from the natives of Kamchatka than from those of Okhotsk. One other reason should not be overlooked; the mouth of the Kamchatka River is deeper and offers a better shelter for boats.
- 3. It would not be without advantage to find a sea route from the Kamchatka or Okhota River to the Amur River or Japan, since it is known that these regions are inhabited. It would be very profitable to open trade relations with these people, particularly the Japanese. And as we have no ships there (in the Okhotsk Sea), we might arrange it with the Japanese that they meet us halfway in their boats. For such an expedition a ship about the size of the one mentioned would be needed, or one somewhat smaller might serve the purpose.

- 4. The cost of such an expedition—not including salaries, provisions, and materials for both boats, which can not be had there and would have to be taken from here and Siberia—would be from 10,000 to 12,000 rubles.
- 5. If it should be considered wise to map the northern regions of the coast of Siberia—from the Ob to the Yenisei and from there to the Lena—this could be done by boats or by land, since these regions are under Russian jurisdiction.

The question of a second voyage must have been raised even in 1730, for early in 1731 arrangements for the undertaking were already made. The desire to determine the relation of Asia and America was not the only argument advanced in favor of the expedition. Some of the reports on that subject submitted to the Empress pointed out the benefits to be derived from territorial and commercial expansion, additional naval bases, and the discovery of precious metals. No doubt all these reasons had their weight with those in authority.<sup>[2]</sup>

- According to Lauridsen's "Vitus Bering," Chicago, 1889 (note 40, p. 208), first published in V. Berkh: Zhizneopisaniya Pervykh Rossiiskikh Admiralov, 4 vols., St. Petersburg, 1831-36; later reprinted by Sokolov in *Zapiski Hydrogr. Depart.*, Vol. 9, pp. 435-436, St. Petersburg, 1851.—EDIT. NOTE.
- [2] Archives of State, XXIV, No. 8, 1732; No. 9, 1732-1743.

{p. 27}

### LAND VERSUS SEA EXPEDITION

Another question that came up was how this expedition should be sent—by land or by water. There seems to have been a difference of opinion on that subject. Count Nikolai Golovin<sup>[3]</sup> and Admiral Sanders submitted separate memoirs to Her Majesty recommending that two ships with naval and other supplies be chartered to go from Russia to Kamchatka by way of Cape Horn and Japan. After discharging their cargoes and resting the crews the ships could proceed on their voyage of discovery in the North Pacific. Count Golovin even offered to lead the expedition in person if the proper support were assured him.

A number of reasons were given why the sea route was preferable to the overland route. In the first place there would be a saving of time. It would take from ten months to a year for the sea voyage from St. Petersburg to Kamchatka and a year or a little more for the work of exploration and the return to Russia; on the other hand it would require two years to transport naval and other stores overland to Kamchatka, two more years to build sea-going vessels, and two more years to make the voyage and bring back the results to St. Petersburg.

Why the propositions of these two prominent men were not accepted is not clear. Perhaps because by 1731 and 1732 the expedition had ceased to be regarded in the light of purely maritime and geographic discovery and had come to be looked upon as one of scientific investigation in the larger sense, both by land and sea, in the Arctic Ocean as well as the Pacific. It had been decided to send along scientists of the newly founded Imperial Academy of Sciences to make a study of the people and the resources and to secure other scientific data about Siberia and the lands to be discovered.

Then, too, in order to settle beyond dispute the much-debated question of the relation of Asia to America, it had been determined to survey and chart the Arctic coast from the White Sea to the mouth of the Kamchatka River. It was assumed as a matter of course that the leader of the expedition {p. 28} could supervise its various activities, and therefore it would be necessary for him to be within land reach of the different parties. These may or may not have been the reasons, but the fact remains that Bering and his parties were ordered to proceed overland.

[3] Archives of State, XXIV, No. 8, 1732.

#### NAVAL PREPARATIONS

Because of the great distance to the Pacific, the difficulty of transporting material, and the lack of laborers, skilled and unskilled, for the building of sea-going vessels, the naval part of the expedition needed most attention. On July 30, 1731, [4] Grigori Pisarev (who had been appointed commander of the port of Okhotsk on May 10, 1731) [5] was ordered to proceed to his post and make ready for Bering's coming. Pisarev was told to take, from different regions of Siberia, Russians and Tungus and settle them in the neighborhood of Okhotsk and Yudoma Cross—the Russians to be put to cultivating the soil and the Tungus to watch the flocks of sheep and the herds of horses and cattle which Pisarev would introduce. For the peopling of Okhotsk Pisarev had instructions to pick up at Yakutsk 300 young and strong men from those who were in prison for debt or for other crimes. In addition he was to take from Russia 20 ship carpenters to build four or six ships, under the supervision of naval architects who were to be sent by the Admiralty College, and from Ekaterinburg a number of iron workers to smelt iron and forge anchors and such things.

- [4] Polnoe Sobranie Zakonov Rossiiskoi Imperii, Vol. 8, Doc. 5813. St. Petersburg.
- [5] *Ibid.*, Vol. 8, Doc. 5753.

#### OFFICIAL ORDER FOR THE EXPEDITION

The official order for the expedition, in which Bering is mentioned as commander, was announced by the Senate on April 17, 1732, [6] and this was followed up on May 2 of the same year by a general outline of the undertaking. [7] On December 28, 1732, the {p. 29} Senate issued the principal instructions, [8] and a summary of the main articles that relate directly to the voyage to America is here given.

1. The Senate approves of the expedition in the hope that it will really be for the benefit and glory of Russia. It has given orders to the governor of Siberia, to the vice governor at Irkutsk, and to Pisarev to assist Bering. It is sending members from the Academy of Sciences, <sup>[9]</sup> students from Moscow, <sup>[10]</sup> assayers from Ekaterinburg, mechanics, and others. It confirms the project to examine not only the waters between Kamchatka and Japan, Kamchatka and America, but also the waters along the Arctic coast.

- 2. In the instructions which Peter gave to Bering it was evident that Peter desired to determine whether Asia and America were united. Bering says that he went as far as 67° N. and found no connection between these two continents. It may be that north and west of the mouth of the Kolyma the two continents do not join, but no one knows whether this is so or not. In order to settle the relation between Asia and America the Admiralty proposes to send exploring expeditions along the Arctic shores from Archangel to the mouth of the Kamchatka River.
- 4. It has been reported that opposite the mouth of the Kolyma River there is a large land (bolshaya zemlya), that Siberians have been on it, and have seen the inhabitants. It is ordered that Bering should investigate this matter very thoroughly when he is at Yakutsk. If this is a true report, he should send a sloop to investigate. If it is found that Siberia really joins America so that it is impossible to proceed to Kamchatka, then the investigating party should follow the newly found coast as far as it can to learn in which direction it runs and return to Yakutsk.

If people are found there, they are to be treated kindly; they are to be given presents; they are to be asked the extent of their country and its resources, and they are to be invited to become our subjects and to pay tribute. If they are unwilling to do so, they are to be let alone; and no time should be wasted in arguing with them.

It is not at all likely, but it is possible, that by following the Arctic coast our explorers may come to some European settlement. In that case they should act according to the instructions given to Bering and Chirikov. If the explorers ascertain that Siberia and America are not connected, they should proceed to Kamchatka.

{p. 30}

- 5. In regard to going to America, it was ordered in 1731 that ships for this voyage should be built at Okhotsk. If they are ready, Bering should take two of them and proceed; if they are not finished, he should finish them. If they have not yet been started on, or if they are not seaworthy, the Admiralty College is of the opinion that the ships should not be built at Okhotsk. Bering recommends that Kamchatka, because it has more timber and a better harbor, should be selected as the place for shipbuilding. Bering desires to have two ships for the voyage so that in case of a misfortune to one of them the other would stand by. If one ship is completed at Okhotsk, it would be a good plan to take that and go to the Kamchatka River and there build the other one. Bering is to be in command of one of these vessels and Chirikov of the other. On the voyage they are to keep together, work together, and do all that is in their power to advance naval science. To help them a member of the Academy of Sciences [Louis Delisle de la Croyère] is sent along.
- 6. A late report of Captain Pavlutski, which was sent from Kamchatka, stated that recently Afanasi Melnikov with a small party returned from Chukchi Cape. This Melnikov was sent from Yakutsk in 1725 to bring the natives [Chukchi] under subjection and make them pay tribute. Melnikov says that in April, 1730, while he was on Chukchi Cape, there came over from an island in the sea two men who had walrus teeth fastened to their own [pieces of walrus ivory in their lips]. These men told Melnikov that it takes a day to go from Chukchi Cape to their island, and another day from there to another island ahead of them, which island is called *bolshaya zemlya*. On this *bolshaya zemlya* all kinds of animals are to be had—sables, beavers, land otters, and wild deer. All kinds of green trees grow there. There are many natives on *bolshaya zemlya*; some of them have deer, and others have not. Although such reports cannot be trusted, yet they should be followed up and a voyage

should be made in the direction of the islands. If they are located and people found on them, they should be treated as the instructions in Article 4 indicate. Go on [from there] to America and learn whether there is any continent, or islands, between Kamchatka and America; for, aside from the information furnished by Pavlutski, little is known on that subject. On the map of Professor Delisle a sea is located between Kamchatka and the Spanish province of Mexico in latitude 45° N. If the American coast is discovered, Bering should carry out the instructions given him by Peter in 1725, that is to say, to go to some European settlement. If a European ship is met with, he should learn from it the name of the coast, write it down, make a landing, obtain some definite information, draw a map, and return to Kamchatka. Be always on your guard not to fall into a trap and not to show the people you meet with the way to [Kamchatka].

• • • • •

{p. 31}

9. Bering is to take with him 2,000 rubles' worth of presents to be distributed among the natives. Chinese tobacco, known as "shar log," is especially worth while because the natives are eager for it.

. . . . .

- 11. In these voyages search should be made for good harbors and for forests where timber for shipbuilding is to be had. Let mineralogists with a guard go ashore and prospect. If precious minerals are found in some place under Russian jurisdiction, the commander of Okhotsk and the principal officers elsewhere should be notified, and they shall send ships, miners, workmen, instruments, machinery, and provisions and begin working the mines.
- 12. Geodesists should be sent to examine all the rivers that fall into Lake Baikal from the east in order to find a nearer way to Kamchatka than by Yakutsk.
- 13. Captain Bering and all the officers in command of ships at sea should keep secret the instructions from the Admiralty College. For Bering, Chirikov, Spanberg, and the officers in command of the sloop which is to go east of the Lena to Kamchatka, special instructions are issued, and these may be made public. These public instructions are to state that at the request of the St. Petersburg, Paris, and other Academies the Emperor Peter the Great, of deserving and eternal fame, sent, out of curiosity, an expedition along his own shores to determine whether Asia and America are united. But the expedition did not settle that point. Now Your Imperial Majesty, influenced by the same reasons, is ordering a similar expedition and for a similar purpose. If you should come to settlements under European or Asiatic jurisdiction or if you should meet with ships of European or Asiatic governments, and are asked the object of your voyage, you may tell them what has just been said. If they demand to see your instructions, show them. This will allay their suspicions, because it is well known that European Powers have sent out expeditions and that the question whether Asia and America are united is still unanswered.
- 14. In order that the expedition may not be retarded on account of delay in getting provisions and supplies of one kind and another, the Admiralty College should send at once special officers to Yakutsk to build boats and expedite the transportation of materials.
- 15. Because this expedition is harder and farther than any that have ever preceded it, will not Your Majesty reward with money all those who participate in it and give them double pay during the time that they are engaged, promote to the rank of sub-lieutenant the

geodesists who have formerly been in Siberia, and to the rank of ensign<sup>[11]</sup> those who go there for the first time? All officers should receive, either {p. 32} here or in Moscow, a year's pay in advance and, if they desire it, another year's pay in advance either at Tobolsk or Yakutsk, so that they may get their outfits and depart in a contented frame of mind. Bering should arrange with the governor of Siberia and the vice governor at Yakutsk how the men are to be paid after that.

16. Louis Delisle de la Croyère, [12] at the recommendation of the Academy, is to have charge of the astronomical, physical, and other scientific observations of that nature. Instructions for that purpose have been given him. [13] He is to have two geodesists to help him, Simeon Popov and Andrei Krasilnikov, who have been studying in the St. Petersburg Observatory. Professor de la Croyère requests that he have an interpreter who knows French or Latin and a mechanic who understands repairing his instruments. These two men are to be furnished him.

- [6] *Ibid.*, Vol. 8. Doc. 6023.
- [7] *Ibid.*, Vol. 8, Docs. 6041, 6042.
- [8] Polnoe Sobranie Zakonov Rossiiskoi Imperii. Vol. 8, Doc. 6291.
- [9] G. F. Müller. J. G. Gmelin, J. E. Fischer, Louis Delisle de la Croyère, and a little later G. W. Steller.
- [10] S. P. Krasheninnikov, author of the "History of Kamchatka," was among the number.
- Bering was made Captain Commander and Chirikov Captain Lieutenant.
- Louis Delisle de la Croyère was the half brother of Guillaume Delisle and Joseph Nicolas Delisle, two well-known geographers of the first half of the eighteenth century. Joseph Nicolas was a member of the Russian Academy and was instrumental in securing this position for Louis.
- [13] A copy of these instructions, drawn up by Joseph Nicolas Delisle, is in the Library of Congress.

#### ADVANCE PARTIES

Detachments of the expedition began leaving St. Petersburg in February, 1733, but Bering, who brought up the rear, did not get away until April, waiting apparently for supplementary instructions, which were issued in March, [14] permitting him to build the ships at Okhotsk or in Kamchatka. The

route followed was the same as the one taken at the time of the first expedition. Spanberg was in the lead and had orders to hasten to Okhotsk to supervise the completion of the ships which Pisarev was supposed to have on the ways or perhaps launched. When Spanberg reached his destination early in 1735 he found no Pisarev, no ships, no quarters, no food, no Russian agriculturalists with full granaries, no Tungus with herds of fat cattle, nothing but the old cheerless and bare village that he had left behind him five years before. He was probably not surprised, for he must have heard on the way of the worthlessness and the evil deeds of Pisarev.

[14]

Polnoe Sobranie Zakonov Rossiiskoi Imperii. Vol. 9, No. 6351.

{p. 33}

#### DIFFICULTIES

Not only at Okhotsk but elsewhere in Siberia the well-laid plans of the Senate and the Admiralty College miscarried. Bering, in place of being left free to look after the important work of leader, had to tarry at Yakutsk and other such places to do the work of a petty officer. He had to recruit men, requisition horses and supplies, and start them towards Okhotsk. Either the local authorities in Siberia could not or would not help him. One blamed another; Bering's own officers sided sometimes with one and sometimes with another; and as a result the mail carriers, especially provided for the expedition, were loaded down with charges and countercharges instead of reports of progress. The authorities at the capital were naturally greatly displeased. They tried to help Bering by relieving him of the control of the scientists and of the work of supervising the Arctic explorations. Notwithstanding this, month after month passed with comparatively little headway made. When the undertaking was planned it was assumed that in four years Bering would be ready for sea. According to Bering's own estimates the cost would be 10,000 to 12,000 rubles; but at the end of that period he was no farther than Yakutsk and the cost had run up to 300,000 rubles. At the capital there was considerable dissatisfaction, which the Admiralty College was made to feel. In 1738 the Imperial Cabinet, after taking into consideration the cost up to that time, the burden it threw on the Siberian people, the little progress made, asked the Admiralty College "to look into the Kamchatka Expedition and see if it can be brought to a head, so that from now on the treasury should not be emptied in vain."[15]

The Admiralty had to throw the blame on somebody and, justly or unjustly, blamed Bering and as leader held him responsible and even went so far as to cut his pay in half from the beginning of the year 1738 until July, 1740. Bering was caught between two millstones which slowly but surely crushed him. {p. 34} When the time came for his sea voyage he was pretty much discouraged and worn out, his physical strength was gone, and with it went the initiative and daring so necessary for a work of this kind. On his death bed Bering complained that too much had been expected from him—a man already advanced in years—and that those who should have stood by him failed to do so. In that great Russian world he stood alone, the target of the malcontents and the envious. That he was not wholly to blame may be seen from the orders of the Admiralty College to the local authorities in Siberia threatening them with torture unless they gave Bering more help. Finally, in 1739, the Admiralty commissioned two officers on special duty to go to Siberia to take charge of the transportation of the supplies, and with their assistance most of the things needed for the voyage were deposited at Okhotsk in the autumn of 1740.

- Opisanie Dyel Arkhiva Morskago Ministerstva, 10 vols., St. Petersburg, 1877-1906; reference in Vol. 7, p. 237.
- [16] See Steller's account in Volume 2 of the present work.

#### PREPARATION FOR THE SEA VOYAGE

Since coming to Okhotsk in 1737 Bering had been very busy supervising the building of the two ships for his voyage to America. In June, 1740, they were launched and named the *St. Peter* and the *St. Paul*. Each measured 80 by 20 by 9 feet, had two masts and was brig-rigged, and carried fourteen guns, two and three pounders. All the needed supplies were loaded on these two vessels and on two freight boats, and on September 4 this small squadron left Okhotsk for the Bolshaya River (Fig. 3) in Kamchatka, where they anchored on September 20. Here Bering left the two freight boats because they were not strong enough to weather the autumn storms, and with the *St. Peter* and the *St. Paul* he sailed away for Petropavlovsk harbor in Avacha Bay (inset on Pl. 1) and made that port on October 6. Petropavlovsk was a new harbor, having been surveyed and charted in 1740 by one of Bering's officers; and, judging from the sketch which he made (Fig. 7), Bering and his company constituted the whole population of that village. At this uninhabited spot the winter was spent in preparation for the great voyage.



Fig. 7—Facsimile of a manuscript map of the Harbor of St. Peter and St. Paul (Petropavlovsk) by Elagin, 1740, in the Archives of the Hydrographic Section of the Ministry of Marine, Petrograd. No. 1957.

Translation of key:

- 1, traveling church
- 2, warehouse
- 3, powder house
- 4, Captain Commander
- 5, Captain Chirikov and Lieutenant Chikhachev
- 7, professor of astronomy and adjunct
- 8, higher and lower officers
- 9, Lieutenant Waxel
- 10, Lieutenant Plautin
- 11, fleet-masters and navigators
- 12, quarters for the crew and workmen
- 13, blacksmith shop
- 14, medical quarters
- 15, guard house
- 16, lower officers
- 17, native Kamchadal earthen hut
- 18, native summer houses raised on a platform and covered with grass
- 19, bath house
- 20, fresh-water spring.
- [In lower right corner:] Depth is indicated in fathoms.




Fig. 8—The Harbor of St. Peter and St Paul, looking south toward Avacha Bay (cf. with Fig. 7). The ships in the harbor are probably the St. Peter and the St. Paul. (From an old engraving practically identical with an engraving in Steller's "Beschreibung von dem Lande Kamtchatka." 1774, opp. p.17.)

{p. 35}

According to Steller, one of the scientists who went along, it had been Bering's original plan to depart from Kamchatka for America early in May, 1741, and, after discovering that continent, to winter on it and return to Asia in 1742; but owing to a number of unforeseen accidents he was unable to bring this about. While at Okhotsk he had prepared the sea biscuit for the voyage, and these were lost at the mouth of the Okhota River in 1740 as they were being taken to Kamchatka. Then, again, because the two freight boats were unseaworthy he had to leave them behind at the Bolshaya River and have the supplies transported by the natives in the course of the winter. This was such a huge task that even the much-abused natives revolted, and it was some time before they were humbled and

forced to do the bidding of the officers. As a result of all these misfortunes Bering was late in starting and not oversupplied on his departure.

On April 23, 1741, the navigation officers began to keep their records, and from this date on we will let them tell their own story.

# CHAPTER V

# THE LOG BOOK OF BERING'S VESSEL, THE "ST. PETER," AND OF HER SUCCESSOR, THE HOOKER "ST. PETER"

The following is a translation, from the hitherto unpublished originals in the Russian archives, <sup>[1]</sup> (1) of the log book of Bering's vessel, the *St. Peter*, covering the period from April 23, 1741, to August 9, 1742, and describing the preparation of the ship for sailing, the voyage from Kamchatka to the Alaskan coast and return to Bering Island (June 4-November 6, 1741), the wreck of the *St. Peter* and the death of Bering, the life of the survivors on that island, and the building of a replacing vessel, the hooker *St. Peter*; and (2) of the log book of the hooker *St. Peter* from August 10 to September 7, 1742, describing the return voyage to Petropavlovsk, the home port in Kamchatka (August 13 to 27), and the attempted continuation of the voyage to Okhotsk and final return to Petropavlovsk (September 1 to 6).

There are two log books, one kept by the assistant navigator Kharlam Yushin (Archives of the Hydrographic Section of the Ministry of Marine, Petrograd: 1741-42, Nos. 642, 643, 644) and the other by the mate Sofron Khitrov. Of Khitrov's there are two neat copies (Archives of State, Petrograd: 1732-43, XXIV, No. 9, and Archives of the Imperial Academy of Sciences, Petrograd. No. 120, 32:16:19), and it is almost certain that they were worked out from a third copy, whether Yushin's or Khitrov's is not clear. The Khitrov copies differ from one another in places, owing probably to the fault of the copyists; and they are not as reliable as Yushin's, which has all the earmarks of an original. For that reason Yushin's is here used and is supplemented by Khitrov's wherever the latter contains additional material. Differences of more or less importance between the two logs are pointed out in the footnotes.

From April 23 to June 4. inclusive, Khitrov's journal is used, however. "Journal" is used throughout in this chapter the same sense as "log book."

#### THE LOG BOOK OF THE "ST. PETER"

With the help of God this journal was begun this April 23, 1741, on the ship *St. Peter* by Fleet Master Sofron Khitrov, under the command of Captain Commander Bering, in the Harbor of St. Peter and St. Paul, which is in Avacha Bay, latitude 53° 1′ N; longitude, reckoned from St. Petersburg, according to the observation of the professor of astronomy, {p. 37} Delisle de la Croyère, 127° 31′; variation of the compass ½ rhumb easterly.<sup>[2]</sup>

In the Harbor of the Holy Apostles Peter and Paul

Today with the help of God we began to load the ship *St. Peter*, on which worked eighteen men. The main shrouds were made fast to the mainmast, the preventer stay was also loosely secured; calked inside the ship, and near the mainmast hole nailed blocks for opening the cannon portholes; cleaned the hold, and in the afternoon took on ballast.

This day there were eighteen men at work, and they brought aboard the ship various rigging, also topmasts and yards; the cannons were secured on the port side while the starboard side was being calked. In addition we took on ballast.

#### April 25, 1741

Sixteen men were at work on board the ship. They rigged the mainsail and fore-topsail yards, worked about the rigging, and did some carpenter work.

#### April 26, 1741

This being Sunday there was no work.

#### April 27, 1741

There were seventeen men at work. Water and ballast were put into the hold. We rigged the fore and main yards; and other things were also done.

#### April 28, 1741

This being the coronation day of Her Imperial Majesty there was no work.

#### April 29, 1741

Twenty-one men at work, rigging shrouds, backstays, and stays to the main-topmast and fore-topmast and stowing casks of water in the hold.

## April 30, 1741

A strong unsteady wind from the NE accompanied by rain. We put barrels of water into the hold, raised the best bower anchor clear off the ice and secured it to the port side of the ship, and made fast the shore anchor line to the anchor on shore.

{p. 38}

## May 1, 1741

Put casks of water in the hold, broke the ice around the small bower anchor, and let go into the water. Took on wood.

Eleven men worked today. In the hold wood was stowed between the casks. To the mainsail and fore-topsail yards were secured ties and blocks. We hoisted on board the spritsail yards from the ice, put the jib boom in the hoop, hauled aboard the small anchor from the ice, secured the hawser on the port side, did carpenter work in the cabin. Four inches of water in the hold.

#### May 4, 1741

A light wind from SW. In the morning there was frost and snow. Sixteen men were at work in the boatswain's storeroom, on the port side of the caboose; doors were made; and on the starboard side beds for the lower officers were furnished. Other work was done also.

This day Captain Commander Bering with Captain Chirikov and all the higher officers and navigators held a council, to which was invited the astronomer, Professor de la Croyère, to decide what course to sail first after leaving Ayacha Bay in order to locate the Terra de Gama, which is indicated on the chart of the above-named professor and which extends northward to latitude 47°. [The following decision was made.]

#### DECISION ON FIRST COURSE TO SAIL

On May 4, 1741, there was a council made up of Captain Commander Bering, officers, the professor of astronomy, and navigators. After listening to the instructions given to Captain Commander Bering by the Imperial Admiralty College, especially the nineth and seventeenth articles and the sixth article of the general instructions of the Senate, it was determined in order to carry out the instructions to find the American coast, to sail first after leaving Avacha SE by E, true, and to continue on that rhumb. If no land is found by the time latitude 46° is reached to change the course to E by N steadily until land is discovered. If land is found either on the SE by E course or on the E by N course to coast alongside of it, depending on its extension from east to north or from north to west; if it should stretch between south and east, to leave the land and go east until we discovered more land and likewise to follow that land in a northerly direction, to latitude 65°, or as far as, with God's help, time may permit. If we should reach latitude 65° in good time, then we should go west to the Chukchi Cape so that the distance between the American and Chukchi shores may be known, and from there we should return to this harbor. If on the above-mentioned rhumb the winds should be contrary we should keep as close to it as may be possible, and if with God's {p. 39} help we should discover land then we should make explorations as the instructions to the Captain Commander recommend.

In making the voyage it should be planned to return to this harbor during the last days of September.

[Signed on the original:] BERING

Captain ALEXEI CHIRIKOV

Lieutenant Ivan Chikhachev

Lieutenant WAXEL

Lieutenant PLAUTIN

Fleet Master Sofron Khitrov

Louis Delisle de la Croyère

For Fleet Master AVRAAM DEMENTIEV

Navigator Andreyan Eselberg Navigator Ivan Elagin




Fig. 9—Facsimile of signatures of Bering and his officers, probably from the "Decision on First Course to Sail" of May 4, 1741, which see for names

#### May 5, 1741

Wind from SW. Seventeen men at work. On the main and fore shrouds the catharpings were fastened. Planed on the inside of the ship. Strengthened the foremast and nailed planks near the windlass.

{p. 40}

## May 6, 1741

Wind from S. Gloomy weather. Seventeen men at work. On the fore-topsail the hoop was repaired, on both masts the chain plates were secured, and to the fore-topsail yards the gear was fitted. Water was brought from shore and stowed away in its place.

Variable and uncomfortable SW wind. From shore there were brought two cannon, two falconets, and three gun carriages. We did also other kinds of work.

## May 8, 1741

Wind from the NE and unsteady. Seventeen men were at work; rigged the fore and main-topsail yards and topsail sheets and clew lines. Stowed barrels of water in the hold, made fast two cannon, stowed 90 poods<sup>[3]</sup> of strip iron under the commander's cabin.

# May 9, 1741

Unsteady wind from the E and gloomy weather. This being the day of Nikolai the Wonder-worker there was no work.

# May 10, 1741

Wind from the S. Snowy weather. We hauled the ship farther from shore and let out the spare anchor from the port side of the stern and did other work about the ship.

#### May 11, 1741

Wind from the E. The sky was overcast, and it rained and snowed. Nineteen men were at work; they brought casks of water and ten barrels of salt meat which they stowed aft in the hold, and they did other work as well

## May 12, 1741

Easterly wind with gloomy damp weather. Nineteen men were working. They brought aboard ship's stores. Scraped the foremast and worked on the rigging. There was in the hold 7¾ inches of water, and after pumping out there was 2½ inches left.

#### May 13, 1741

Wind from the S and unsteady. Seventeen men were at work bringing casks of water and stores from shore, polishing the foremast, putting in place the running rigging. Today we corrected the compasses with the meridian line—six of these compasses had a variation of ½ rhumb east, and one ordinary steering compass in a copper case had ¾ rhumb east.

{p. 41}

#### May 14, 1741

Wind from the E. Seventeen men at work, putting the rigging in order, stowing away the stores in the hold, greasing both topmasts with fat, and fastening bull's-eyes.

## May 15, 1741

Wind from S. Eighteen men at work. The anchor which was down forward on the port side was hoisted on board and put in the hold, and in its place was secured the spare anchor. Spare yards and topmasts were brought aboard and made fast. Ship stores were brought from shore.

#### May 16, 1741

Light wind from SSE. There were eleven men at work who bent on the mainsail and foresail, both topsails, and the skyscraper. Dried the spare sails in the wind.

May 17, 1741

Sunday and no work.

#### May 18, 1741

Wind from E. Twenty-one men are at work. The port side of the ship from the upper wales was calked and pitched. Stores were brought on board. Water in the hold 5½ inches.

#### May 19, 1741

Unsteady wind from ENE. Cloudy, but occasionally it lightens in the E. Twenty-two men working, putting chocks under the longboat, calking and pitching the starboard side, bringing aboard provisions and boatswain's stores as well as the articles to be given as presents.

May 20, 1741

No wind, wet snow. Twenty-three men were working. At the order of the Captain Commander, Ensign Lagunov took out from one of the casks on board a bucket of vodka and gave it to Adjunct Steller. We floored the powder room, made a bed for Adjunct Steller in the Commander's cabin. Examined the leak at the bow near the foremast and made repairs in the Captain Commander's cabin.

Heeled the ship on both sides and greased the under side. Gloomy weather and still. Twenty-two men were working today.

{p. 42}

#### May 22, 1741

No wind, cloudy weather. This day the crew with its bags came aboard the *St. Peter* and did different kinds of work. Forward there was 8 feet 10 inches of draft, and aft 9 feet 4 inches, a difference of six inches.

#### May 23, 1741

No wind. The crew has divided itself into two watches. Jib, mainsail, fore-topsail, staysail, and main-staysail were bent on. The deck over the crew's quarters was calked and pitched from below. Six inches of water in the hold.

#### May 24, 1741

This being Sunday there was no work. We hoisted the flag and the jack and dressed ship.

# May 25, 1741

No wind, cloudy weather with rain. At ten o'clock in the morning Captain Commander Bering inspected the crews on board the *St. Peter* and the *St. Paul*, and as he left the last-named ship, of which Captain Chirikov was in command, the crew gave five hurrahs for the Captain Commander. From his boat the same number of hurrahs were given in return, which was answered by one more hurrah from the ship. The Captain Commander has moved his quarters to the ship. Powder, lead, and shells were brought aboard. This day Captain Commander Bering gave Captain Chirikov the signal code which is to be used on the voyage. What follows is an exact copy:

#### SIGNALS FOR USE IN DAYTIME

- 1. When we shall wish to speak to you, Captain, we will hoist an ordinary pennant from the main-topmast and crosstrees and fire one gun. If your lieutenant should be needed the same pennant will fly from the same place and in addition the ensign from the ensign staff, but no gun will be fired.
- 2. If we should desire that you should take the lead, then the ordinary pennant will fly from the fore-topmast crosstrees, and it will be accompanied by one gun.
- 3. If it should be necessary to anchor, there will fly from the flagstaff a tricolor flag of long strips of red, white, and blue, and one gun will be fired.
- 4. When religious service is to be held, a white flag with a blue cross will fly from the gaff and one gun will be fired.

- 5. If the Captain Commander should wish to talk to you so that you will have to bring your ship near his, then, in addition to the signal for calling you, there will fly a blue flag from the main yard, accompanied by a gun.
- 6. If we should sail close-hauled and you in our wake, and if you should see the jack flying from the gaff and hear a shot, that is a signal for you to come about first.
- 7. If in stormy weather it should be impossible to come about against the wind, we will signal to you to wear in succession, by hoisting a pennant at the stern and firing a gun.

 $\{p. 43\}$ 

- 8. If in sailing close-hauled or free it should be necessary to sail with the wind then a blue flag will be hoisted on the flagstaff and one gun will be fired.
- 9. If on going with the wind it should be necessary to come about close-hauled on the starboard tack, having the sails on the port side, a red flag will fly from the gaff and one gun will be fired; if it should be necessary to come about on the port tack with the sails on the starboard side, a blue flag will fly from the same place and one gun will be fired.
- 10. If a boat with men should be sent ashore for the purpose of exploring or taking on water a wide pennant will fly from the gaff and one gun will be fired.
- 11. If on the way we should become separated, we are to look for one another and cruise for three days near the spot where we lost sight of each other; the latitude of the place shall be determined and, by calculations, the distance and the rhumb from the harbor or from whatever spot the reckoning is made. If during that time we should not find one another, from which misfortune may God preserve us, then we are to sail on the rhumb agreed upon with you and all the officers, a copy of which agreement, with instructions signed by me, was handed to you. If three days have passed without our finding one another and if, going on the course agreed, we discover land on the rhumb where we expect, we are to beat up and down the coast for a day in order to wait for one another. If [land should be found] on the northern rhumb, coast along it in a southerly direction for a day as long as it is on the rhumb agreed upon, but do not spend more than a day in going south. But if [the land comes to an end before the day is out] keep on the course until the end of the day and after that continue on your course. If it should be found farther south than on the rhumb expected, coast along in a northerly direction until the course agreed upon is reached and there wait a day, and, if we should not find one another there, then go your own way and act according to your instructions.
- 12. If after separating we do not soon meet again and we should be in a region where foreign vessels might be expected, in order to recognise one another you should fly a blue flag from the main-topmast crosstrees and fire one gun and we will fly a red flag with a straight white cross from the same place and also fire one gun.
- 13. Signals which you, Captain Chirikov, while at anchor should give in order to keep the Captain Commander posted:
- 14. If you should see ships or sea vessels of any kind, you should fly your flag from the main-topmast and keep it there until it is acknowledged by one gun from the Captain Commander's ship. You should then dip the flag as many times as there are ships in sight.

How to identify one another is indicated above in the 14th [12th?] article.

If you see ships, you are to make the same signal as when at anchor and fire one gun. If the distance between us is so great that the flag cannot be seen, lower and hoist the topsail as many times as there are ships.

If the ship should spring a leak, from which misfortune God preserve us, or for some other reason it should not be possible to follow us, then stop and fire two guns.

Should you in the daytime desire to speak to the Captain Commander, put up the ordinary flag at the main-topmast or fore-topmast near the truck, hoist and lower the mainsail or foresail, according as to where the flag is flying, and continue to fire until you hear a gun in return.

{p. 44}

If you should see land fly both the flag and the jack and keep them flying until the Captain sees them and hoists his flag, and then lower yours. If, at the time, you have up the flag and the jack, lower them at once and fire from time to time until the Captain Commander hoists the flag and jack and fires one gun.

#### SIGNALS FOR DAYTIME IN FOGGY WEATHER

If any one should in the daytime see breakers or reefs, the ship should put about, the jack should be hoisted at the main-topmast crosstrees, and the gun should be fired twice. If, may God preserve us, the ship should run aground, lower all sails, make the signal with the jack, and keep on firing until you make sure that the others are aware of the danger and are out of it.

#### WHEN SAILING IN FOGGY WEATHER

If it should be decided to sail in foggy weather as before the fog set in, a gun will be fired every hour, and you are to keep for that purpose a half-hour and a minute glass, and as soon as you hear a shot turn your glass upside down and count the time between the shots and then do likewise [fire].

If it is desired that you should put on more sail, a gun will be fired every half hour, if to take off, every quarter of an hour, and you reply in like manner. During this time there should be ringing of bells and beating of drums on both ships.

If it should seem best to heave to on the starboard tack, three guns will be fired, if on the port tack, five; the beating of the drums and the ringing of the bells should go on.

If in foggy weather it should be necessary to lower the yards, four guns will be fired and the ship that is astern will in the meantime lower the yards.

If after drifting for a time we decide to make sail again, we should proceed as we did before we drifted: if we sailed with the wind before, we should do the same afterwards, each ship keeping in her position, so as not to become separated in the fog, and following the course agreed upon. If in the meantime the wind has shifted, keep on the course just the same, or if the wind is against you keep as close to the course as you can. Fire two guns, one after the other every six minutes.

If it is decided to anchor during the fog, the signal will be two guns, one after the other. Then after we have been at anchor a half hour we will fire two guns and, if you are far from us, will keep this up until you reply by a gun.

If in foggy weather it should seem best to get under way again, continue on the course held to the time of anchoring, that is, if we sailed close-hauled, then keep on the same tack on which we were until we anchored; if we sailed with fair wind, then continue on that course so that the two ships may keep on the same tack and not become separated in the fog.

Keep the course we sailed if the wind is favorable, if not, as near to that course as possible. Fire two guns one after the other every six minutes.

To fall off from close-hauled to with the wind, the signal is three guns, one after another every six minutes.

To head up from with the wind to close-hauled: if to the starboard tack, seven guns, if to the port tack, eight.

If we should be sailing with the wind aft or on the quarter and should decide to change course a few points, the following are the signals: for one point two guns, two points three guns, four points five guns, five points six guns, and so on; in each case {p. 45} the number of guns will exceed by one the number of points. If we are to go to the starboard the gun will be every twenty-one [two?] minutes, if to the port every three minutes. If, in thick weather, land or a reef should be sighted, make the same signals which the Captain Commander would make in such a case, that is, lower the yards and fire four guns. If, may God guard us from such a misfortune, you should run aground, fire one gun after another so that we may put about or anchor, and from the other ship acknowledgment should be made by four guns.

#### SIGNALS TO BE MADE AT NIGHT WHILE UNDER SAIL

If it should be necessary to back the yards against the wind, then two lanterns will be hung on the flagstaff, one under the other, and one gun will be fired. If with the wind, one lantern will be hung on the gaff and the other on the flagstaff, and one gun will be fired. You should also have lanterns at these places and keep them there until we take ours down. That ship should put about first which is under the wind, and care should be taken that at nighttime we do not run into each other.

If in bad weather it should be necessary to shorten sail and lay to, one lantern will be hung at the mainmast and another at the foreshrouds at the same height and on the same side, and two guns will be given. At the same time you should hang out lights from the same places.

If after drifting for a time we decide to make sail again, three lights will be hung from the mainshrouds at the same height, followed by two guns. You should hang your lanterns in the same place, and do not take them down until ours are down.

If in sailing with a fair wind it is necessary to sail close-hauled: if on starboard tack, that is to say the sails on the port side, two lanterns will be hung from the foreshrouds accompanied by four guns; if on port tack, that is to say sails on the starboard side, six guns will be fired. You should put out two lanterns at the same place.

If with a good wind at night we should be sailing free or with the wind on the quarter and it should be decided to change the course and if we are in the lead, we will hang out from the flagstaff as many lanterns, one under the other, as the number of points in the course to be changed. If two guns are fired, change the course as many points to starboard as there are lanterns, if three guns are fired change the same number of points to port. Should you be in the lead the signals as above will be made from the jack staff, accompanied by guns.

SIGNALS TO BE MADE AT NIGHT WHILE MOORING SHIP, WEIGHING, OR COMING TO ANCHOR

If at night it should seem best to anchor, three guns will be fired at short intervals apart, and two lanterns will be hung in the mainshrouds. You should then hang out one lantern from the same place. If the stream anchor is to go down, one light will hang from the jack staff while the guns are being fired. In that case you are to signal with a light from the foreshrouds and not from the mainshrouds.

To moor, or stand on two anchors, one light will be displayed from the mainmast and another from the foremast, and one gun will be fired. You are to show a light from the mainshrouds.

If at night it is necessary to raise one anchor, three lights will be shown from the main-topmast shrouds, higher than the light in the main-topsail, accompanied by two guns. You should hang out a light on the gaff.

{p. 46}

If at night the anchors are to be weighed, one light will be displayed from the mainshrouds and another from the main-topmast shrouds, followed by one gun. In this case you should show a light from the gaff.

If at night the yards should be lowered, a light will hang from each end of the yards and so long as they are down. You should show a light at the stern during this time.

If the topmasts are to be lowered, a light will be placed at the very top of each, and the topmasts with the lanterns will be let down at once. You are then to show a light halfway down the mainshrouds and keep it there so long as the topmasts are down.

When the topmasts and yards are to be put up again, two lanterns, one above the other, will be hung from the gaff, followed by two guns. You are to show one lantern at the same place. When our lights are taken down then yours are to come down too.

#### SIGNALS AT NIGHT WHILE AT ANCHOR

If at night the anchor should not hold or the cable should part, two lanterns are to be lighted on the flagstaff and as many others as you have on the mainshrouds, and these are to be kept until the situation is righted.

If at night there should come near you a strange suspicious craft and if it should be impossible to notify us by the speaking trumpet or by sending the yawl, hang out all the lights that you have and fire, gun after gun, until the Commander replies with one gun.

#### SIGNALS AT NIGHT WHILE UNDER SAIL

If you find it necessary to drop behind us, fire once and put up three lights on the foreshrouds.

If at night a ship should be seen, put up one lantern on the mainshroud and two on the stern and explode some powder or light a fuse and while heading for that ship continue to fire your gun, one shot after another. If we should also steer for this vessel and should fire one, two, or three guns, you are to follow us.

In case one of our ships meets with misfortune, from which may God preserve us, forcing her to return to the harbor, and conditions are such that it is impossible to talk over the situation, if she can make her way back without help of the other ship, a red flag should fly from the fore-topmast, followed by one gun. If, however, the situation is such that it is necessary that the other should follow to be of help in case of need, the same red flag should fly from the main-topmast crosstrees, and one gun after another should be fired until the other does follow. Should the misfortune happen at night or in foggy weather, eleven guns should be fired, and the other ship must approach until she is in sight.

If one of the ships should spring a leak or meet with some other harm so that she cannot continue the voyage, she should display two lights on the main-topsail yards at equal height and continue to fire until the other ship comes to help.

Whichever ship sees land or a shoal at night should hang out as many lights as she can, fire once, and steer clear.

[The original signal code was signed:] Bering

{p. 47}

## May 26, 1741

No wind. We dried the upper and lower sails. At three o'clock we took in the sails. At six o'clock the wind was SSE. The Captain Commander went in the small boat to look over Rakovaya Bay.

#### May 27, 1741

No wind, cloudy and sunshiny. Pitched the boat on both sides.

## May 28, 1741

No wind, cloudy, thick weather. Members of the crew went ashore by watches to have a bath. At ten o'clock the wind was SSE. At two o'clock in the afternoon we hauled on deck the spare anchor, with the cable, which had been down at the stern on the port side, and put in its place the stream anchor with the hawser made fast at the stern. The best bower anchor was lowered in the water to be cleaned and, after that, was stowed away in the hold, and to it was bent a cable 150 fathoms long, which had been unwound and spliced.

#### May 29, 1741

At four in the morning a shot was fired to signal the *St. Paul* for religious service. Half an hour later another shot as a signal to get under way. (Main-topsail loose.) At six o'clock the small bower anchor and the stream anchor were weighed, and we were towed out of the Harbor of the Holy Apostles Peter and Paul into the roadstead of Avacha Bay. After passing the leading buoy, leaving it to starboard, which was in 15 feet of water and had a white flag at the top, we entered the roadstead and let go the small bower anchor and played out 20 fathoms of cable. Took soundings and got 7, 8, 9, 10, 5, 3, 4, 9, 12, 13 fathoms and blue slimy mud. When the gun was fired we hoisted the anchor flag.

At one o'clock in the afternoon the wind was S by E; at four o'clock SE. Cleaned the small bower anchor cable. The Captain Commander issued a supplementary signal order for Captain Chirikov. In case it should be necessary to be towed, the ordinary jack should fly from the main-topmast-standing-backstays opposite the top. At four in the morning the signal was made for the lieutenant of the *St. Paul* to come to us, and in response navigator Elagin came and received the above signal order and returned to his ship. From six to nine in the morning we warped between S and W. During that time we made three tows of 390 fathoms each. From nine to ten we made two tows of the same length and then anchored in 9½ fathoms of water. The lighthouse at the entrance bore SE½E from us, and the native summer homes at the mouth of the Harbor of St. Peter and St. Paul NE by E. The winds were unsteady and shifted.

{p. 48}

#### May 31, 1741

Topsail SSE wind, cloudy weather, and occasional sunshine. Eight o'clock in the evening the wind was from the SE but changeable. The longboat, in charge of the quartermaster and six men, was sent ashore for water and returned at two o'clock in the night with the water. At six in the morning the wind was from the NE; we hoisted the prayer flag when the gun was fired, let out a quarter of a cable on the small bower anchor.

While the ship was in the harbor it was loaded with all kinds of supplies, materials, and provisions which were needed for our sea voyage. The table below gives the kind and quantity of the cargo which we took aboard the *St. Peter*. At the stern the ship drew 9 feet 5 inches, at the stem 9 feet 4 inches of water, difference of one inch. In addition there is the small bower anchor with a half cable, the longboat, and the small yawl, all of which are in the water.

TABLE OF THE MATERIALS, SUPPLIES, AND PROVISIONS TAKEN ON BOARD THE "ST. PETER" FOR THE SEA VOYAGE

		1	Γ	
		Units	Poods	Russian
				Pounds
Ballast			800	
Strip iron			90	
Groats	Sacks	32	217	
Groats	Bags	52		
	Beef	15	165	
Barrels	Butter	11	80	
	Pork	8	70	
Salt		6	18	
Flour		100	250	
Water	(barrels, large)	35	1434	
Water	(barrels, middle and small)	67 <sup>}</sup>		
Wood		14 ½	990	
Hardtack	(sacks)		382	
Powder		10	34	17 ½
Cannon ba	alls	679	57	37
Cartels		491	25	30
Cannon	(3 pounders)	9	184	20
Cannon	(2 pounders)	5	92	20
Falconets		3	16	20 [4]

June 1, 1741

At one o'clock topsail SSE wind, sun is shining. At five o'clock a very light wind from the E, which shifted to ESE by eight o'clock. We raised the small bower anchor in order to look at it and then let it go again. The lighthouse bears SE, the native summer huts in the harbor N½E. During the whole twenty-four hours the winds veered back and forth between S and E. In the hold there are four inches of water.

{p. 49}

#### June 3, 1741

At one o'clock the wind is SSE. At two o'clock we sent our boat ashore for water. At six o'clock we saw a ship under sail in the S heading for Avacha Bay, which proved to be the double sloop *Nadezhda* coming from the mouth of the Bolshaya River. At nine o'clock the wind was SE; our boat returned with water. At eleven o'clock we put out a lighted lantern at the gaff for the benefit of the above-mentioned ship. At two o'clock we took down the lantern. At eleven in the morning the *Nadezhda* entered Avacha Bay and fired five guns as a salute, we replied with three; when she had come abreast, those on board gave three cheers for the Captain Commander, and we returned the compliment by three cheers, and then they gave three more. At twelve o'clock the double sloop came to anchor astern of us, and the navigator Ptichev came aboard our ship to make a report to the Captain Commander, after which he left. At one o'clock topgallantsail NE by S wind.

At seven o'clock the double sloop weighed anchor and sailed into the Harbor of St. Peter and St. Paul. At one o'clock calm. At two o'clock we had the anchor apeak and beat nearer towards the mouth; at four o'clock a gentle NW wind; we put up the fore-topsail and fore-topmast-staysail and steered for the mouth. *St. Paul* did likewise. At five o'clock the wind is WNW; we hauled up the two topsails and were being towed SE by S. The strong tide was the only obstacle to our going out, and we were, therefore, compelled to warp SE by E with the anchor in 13 fathoms. At eight o'clock set the sails and were towed SE by E into 8, 9, 10, 12, 14 fathoms. Lighthouse Vaua bore N½E, Vilyuchensk Volcano [SW¾W?], depth of water 30 fathoms. At twelve o'clock Vaua Lighthouse bore NW by N½W, 2½ miles, Vilyuchensk Volcano WSW, Burning Volcano N½W, Isopa Point S by W; carrying all sails except the spritsail. [5]

- "Rhumb" is used in two senses in the log book: (1) in statements at the variation of the compass, as here and in the 24-hour summary at the end of each day's log, in the sense of "point", or 11½° of angular measure; (2) in the 24-hour summaries and elsewhere, in the sense of "course," i.e. the angle formed by the ship's path and the magnetic meridian.
- A pood is equal to 40 Russian pounds, or 36 lbs. avoirdupois.
- A total of 4,907 poods and 24½ Russian pounds (40 pounds to the pood), or about 88½ tons.

Yushin's journal gives these bearings: Vaua Lighthouse NW½N [the same as Khitrov's NW by N½W] distant about 2½ German miles [15 German miles to a degree], Vilyuchensk Volcano WSW, Burning Volcano N½W, Isopa Cape S by W, about 9 German miles.

Vaua Lighthouse was located on Lighthouse (Mayachni) Cape at the entrance of Avacha Bay. Vilyuchensk Volcano is south of Avacha Bay and about three or four miles from the shore. North of Avacha are three volcanoes close together. According to Steller ("Beschreibung von dem Lande Kamtschatka," Frankfort and Leipzig, 1774, p. 44) the most northwesterly of the three was called Strelechnaya, the one next to it Gorelaya (Burning), and the third had no name. After reading the various descriptions of Kamchatka and the log books of the navigators one is forced to conclude that there was a great deal of confusion on the subject. Strelechnaya Volcano was sometimes called Koryatskaya. Burning Volcano was also known as Avacha Volcano, and occasionally one of the last two names was given to the third volcano, which was not supposed to have a name. At the present time the names given to these mountains are: Koryatskaya, Avacha, and Kozelskaya.

The term Isopa disappeared from the maps and the books soon after Bering's time. Isopa Cape, or Hook, judging from Steller's description ("Beschreibung," etc., p. 18) and from early charts, is no other than Povorotni Cape of modern maps. (Mayachni Cape and the Harbor of St. Peter and St. Paul, or, in its modern form, Petropavlovsk, may be located on Pl. 1 in the inset of Avacha Bay; Vilyuchensk [Vilyuchin] and Koryatskaya Volcanoes, on the main map of Pl. 1.)

[Transcriber's Note—Each page of the logs has the same format. The titles of the columns are too long to be presented properly, and so the following key presents the abbreviations used in each.]

Key:

H: Hour

K: Knots

W: Wind

C: Course

L: Leeway

VC 1½ (¾, 1¼, 2, etc): Variation of Compass 1½ (¾, 1¼, 2, etc) rhumb E

R: Rhumb

DK: Dist. in Knots

DL: Diff. Lat.

DiK: Dep. in Knots DLo: Diff. Long.

Lat.: Lat. (as in original, not abbreviated further)

DGM: Dist. in German Miles

Long.: Long. (as in original, not abbreviated further)

BEGINNING OF VOYAGE

 $\bigcirc$  June 5, 1741. After Midday<sup>[6]</sup>

**Key** 

Н	K	W	С	L	
1		S	ESE		Light wind and clear.
2			Е		Heavy fog. We beat the drum and rang the bell but received no response from the <i>St. Paul</i> .
3		SE/S	E½N		
4			E/N		
5			NNE		Took aboard the longboat and yawl and lashed them secure.
6		Calm			Fog cleared a bit.
7		**			Lowered topsails on caps, wind went down. <i>St. Paul</i> N by E, about [7¾] German miles.
8		44			Lighthouse at the mouth of Avacha Bay WNW½W, 4 German miles. Isopa Point SSW.
9		66			
10		66			Cloudy, stars out, St. Paul not in sight.
11		66			
12		WSW	SE/E		Hung out a lighted lantern over the stern.
1					
2					
3					St. Paul NE by N 1 mile.
4					
5					
6		WSW			Light wind, drizzly, cloudy.
7			ESE		
8		SW			Clear with passing clouds.
9					
10					One gun was fired from the <i>St. Paul</i> ; the ordinary flag was hoisted from the fore-topmast crosstrees, and the fore-topsail was lowered, which was the signal that the officers wished to speak to us. We fired one gun in acknowledgment and started for the <i>St. Paul</i> about eleven o'clock.
11			Е		
12					Shipunski Cape NNE¾E, Burning Volcano NW by W, Isopa Point SW½S.

Unless otherwise indicated Yushin's log book is used on and after this date. The log books were kept according to the astronomical day, which extends from noon of the previous civil date to the following noon, i.e. June 5 of the log began at noon, June 4, civil time, and ended at noon, June 5, civil time. In timing the events of the voyage this should be borne in mind; also that the converted civil dates will be those of the Russian calendar, at that time eleven days behind the Gregorian calendar. See also footnote 3, p. 332. The noon positions on the chart, Pl. 1, are, as in the log, those of the end of the astronomical day, and the dates therefore coincide with the civil dates.

The symbols preceding the date indicate the day of the week, as follows:

Н	k	(	W	С	L	
2 3			SSW	E½N  ESE½E  SE/E½E		Topgallantsail wind, cold, cloudy with occasional sunshine. The <i>St. Paul</i> fired three guns, we replied with the same number; we drew near and had a conversation with Lieutenant Chikhachev through the trumpet, about the reckoning from Avacha and other naval matters. Later we signaled for the lieutenant of the <i>St. Paul</i> by hoisting the ordinary flag from the fore-topmast crosstrees. Captain Chirikov said that it was not safe to send a man in the small yawl and that it would take too long to put over the large boat, and therefore the lieutenant did not come.
4						The compass bearing of Vilyuchensk Volcano W, Burning Volcano north of Avacha NW, Isopa Point SW by W. We are ESE of Vaua, 10¾ German miles, between these points the variation of the compass is ½ rhumb E. Latitude at four o'clock 52° 38′, longitude from Vaua 1°. This place is our departure.
5	2	1/2	WSW	SE/E³⁄4E		
6	2	1/2				Topgallantsail wind, cool, clear with passing clouds; carrying topsails, lower sails, jib, topmast-staysails.
7	2	1/2				
8	3					Topsail wind, cold. By compass bearing the sun went down W31°30′N; latitude 52° 32′; true bearing 40° 48′; variation of compass 9° 18′ E, or <sup>3</sup> / <sub>4</sub> rhumb.
9	2					
10	1	3/4				Topgallantsail wind, cold.
11	1		SW			Clear.
12	2	1/2				
1	1	3/4	SW			Stars shining.
2	1	3/4				St. Paul N by W not far from us.
3	2	3/4				
4	3					Topsail wind, cold.
5	4					Sky overcast.
6	4	1/4				Sun shining.
7	4	1/4				
8	5					Reef-topsail wind, cold, weather as before.
9	4	1/4				
10	5		SSW			
11	4	1/2				Clewed up the mainsail and foresail in order to wait for the

			St. Paul, which was astern of us.
12	4		

			In 2	4 hours	From Vaua				
VC 3/4	R <sup>[7]</sup>	DK	DL	DiK	DLo	Lat.	DGM	R	Long.
By Dead Reckoning	SE/E	621/4	S 35'	E 51.8	84.8′	52° 03′	251/4	SE/E3°30′E	2° 24′

[7] For different significance of "rhumb" in the log, see footnote 2, above.

==			_	_	
Н	K	W	С	L	
1	4	SW	ESE½E		Topsail wind, cold, cloudy. Signaled to the <i>St. Paul</i> to go ahead, which was done.
2	4				
3	5		ESE1/4E		
4	6 ½				
5	5 3/4	SSW			Wind and weather as before; carrying the topsails at $\frac{1}{2}$ topmast.
6	5 ½				
7	5	SW/S	ESE		
8	5				
9	4 3/4				Light rain. The St. Paul is seen in the E.
10	4				
11	5				
12	4				
1	2	W	ESE½E		Topsail wind, southwesterly swell.
2	1 ½	WNW	ESE		
3	3	NNE			Set the foresail, mainsail, trysail; hoisted staysail and jib.
4	4 3/4	NE			
5	6	NNE			Reef-topsail wind, cold, weather as before.
6	5 3/4				Reef-topsail wind, cold; hauled down jib.
7	6 1/4				
8	6 ½				Undersail wind, weather as before.
9	7				Lowered the topmast-staysails.
10	7				Reef-undersail wind; took three reefs in the main-topsail, two in the fore-topsail, and then furled.
11	6				
12	4 ½				Undersail wind, cloudy.

# <u>Key</u>

		In	24 hou	From Vaua					
VC 3/4	R	DK	DL	DiK	DLo	Lat.	DGM	R	Long.
By Dead Reckoning	SE/E3°42′E <sup>[8]</sup>	118	S 59'	E 102	161′	51° 03′	55¾	SE/E4°01′E	5° 05′

Throughout the log of the *St. Peter*, the course from one noon position to the next and the rhumb from Vaua are expressed, as here, in whole points of the compass modified by that portion of a point  $(11^{\circ} 15')$  needed to define the course exactly to the minute. Thus, SE/E3°42′E, expressed in azimuth, would be  $123^{\circ} 45' - 3^{\circ} 42' = 120^{\circ} 03'$ .

Grand Grant	Dancie (1100- Percentant
1 + 020/10 - ZW 2 + 3 5 020/40	Hari Hirel Horezo ofanto Menterel Bel. Ina Harrista Calnet apairarnou Contrato Controllar Le Nesseni Himsel Ham botto Thought treso ont fare soit wattifund wast Thought
7 6% - ZZW	a lugary aby
7 5 020 - ZWIZ	
85	Age HO O
10 1	
2 + 1 2 010h0 - W	Sport wirte - Housen word or w norther
2 1/2 020 - war	Thorreaman Soul Expered were freed nomen
5 6 - m	A L L L VALL WINNE THE SA
7 6/4 8 6/2	Girrell tued 31 notona Hernel
103	- Gerre Pool wood Stud vere warren
12-12	Gerrely tonged Sen nouse national
THE MET WIZ	02161 51.03 2010 +0+0 55 3/+ 5 05
40 1.420	102161 51.03 2010 +010 35 3/+ 5.05

CHAPPE

Fig. 10—Facsimile of a page of the log book of the *St. Peter* kept by Yushin: entry of June 7, 1741 (for text, see opposite page). The present reprint of the log book differs from the arrangement of the original in that the order of columns 1, 2, 3, 4, 5 in the body of the log has been changed to 1, 2, 5, 3, 4, and that, in the summary at the end, boxes 1, 2, 3 under "From Vaua" have been transposed to 2, 1, 3.

# ℂ June 8, 1741. After Midday

# <u>Key</u>

Н	K	W	С	L	
1	6 1/4	N	ESE		Undersail wind, sky overcast.
2	6 1/4				
3	5 ½				
4	4 3/4				
5	4 3/4				
6	5				
7	5	NNE			Reef-topsail wind, weather as before; clewed up the mainsail.
8	4 1/4				
9	4 3/4	NE/N			
10	4				
11	3 ½				Hoisted the reefed fore-topsail.
12	3 3/4				
1	2 3/4	N			Topgallantsail wind, cold, sea from N.
2	2 ½				
3	2 ½				
4	3 ½				Signaled to the St. Paul to take the lead.
5	4				Let out one reef in the fore-topsail and two in the main-topsail.
6	4				
7	3 ½				
8	4 1/4				
9	4 3/4	NNE			Topsail wind, cold, cloudy and sunshiny in turn.
10	4 ½				
11	4				Set the jib and topmast-staysail, hoisted the mainsail.
12	3 ½				Sun shining, took observation: zenith distance 26° 20′, declination of the sun 23° 27′, latitude 49° 47′ N. [9]

# <u>Key</u>

			In 24 l		From Vaua				
VC 3/4	R	DK	DL	DiK	DLo	Lat.	DGM	R	Long.
By Observation	SE4°01′E	116	S 76′	E 88	137′	49° 47′	83½	SE/E0°20'S	7° 22′

[9] Khitrov gives zenith distance 26° 59′, declination 23° 27′, latitude 49° 55′. This figure for latitude has been used on the chart (Pl. 1).

# ♂ June 9, 1741. After Midday

# <u>Key</u>

Н	K	W	С	L	
1	4	NNE	ESE1/4E		Topgallantsail wind, cold, clear with passing clouds.
2	3 3/4				Lowered topsails, mainsail, foresail, jib, main-topsail, staysail, and trysail.
3	3 ½				
4	3 ½				
5	3		ESE		
6	3 1/4	N			Lowered main-topmast staysail, clewed up trysail.
7	3 3/4				
8	3 1/4				
9	2 ½				Clewed up mainsail and foresail.
10	2 3/4				
11	3	NNW			Hoisted mainsail and foresail.
12	3				The St. Paul is about 1/4 mile away.
1	3 ½				
2	3 ½				Topsail wind, cold, cloudy, and rainy.
3	3 3/4		ESE½E		Hoisted the jib, the main-topmast staysail, set the trysail.
4	4 1/4				
5	4 1/4		ESE		
6	5 3/4				Wind freshening.
7	6 1/4				
8	5 3/4				
9	6	NNE			Reef-topsail wind, cold, clear with passing clouds.
10	5				
11	4 ½				
12	4 ½				Same as before, clear. Took observation: zenith distance 25° 20′, declination of the sun 23° 30′, latitude 48° 50′, variation of the compass 1 rhumb, because in the course of the day and without interference the difference between the dead reckoning and the observation was 9 minutes of latitude N. <sup>[10]</sup>

<u>Key</u>

		Ir	1 24 ho		From Vaua				
VC 3/4	R	DK	DL	DiK	DLo	Lat.	DGM	R	Long.
By Observation	SE/E1°04'S	98.5	S 57'	E 82	128′	48° 50′	108½	SE/E0°28'S	9° 30′

 $[\underline{10}]$  Khitrov gives the latitude as  $48^{\circ}$  48'.

Н	K		W	С	L	
1	4 3/	4	N/W	ESE		Topsail wind, cold, cloudy, light rain; carrying topsails, lower sails, and staysails.
2	5			E/S		
3	5					
4	4 3/	4				Drew near the <i>St. Paul</i> and talked over our position and the distance from Vaua. Agreed that the variation of the compass should be taken as 1 rhumb.
5	3 1/	2		ESE½E		
6	5 ½	2		ESE		
7	5 ½	2				
8	5					Reef-topsail wind and cold.
9	5 ½	2				Cloudy and rainy.
10	6					The <i>St. Paul</i> had out two lighted lanterns as a signal that soundings are being taken; we shortened sail and sounded in 90 fathoms, but no bottom.
11	4 ½	2				Got under way again, took two reefs in the main-topsail and a second in the fore-topsail.
12	5					
1	3 3/	4	NNE			
2	3 1/	4				Two lighted lanterns on the <i>St. Paul</i> as a signal that soundings are being taken.
3	4 1/	2	NE		1/2	
4	3					
5	3 1/	2				
6	4					
7	4 1/	4				Topsail wind, cold.
8	3 1/	2	ENE	SE	1/2	Let out the reefs in the topsail.
9	2 1/	4	NE/E	SE/E	3/4	Topgallantsail wind, cold, cloudy.
10	2 3/	4			1	Sunshine.
11	2				1	Carrying topsails, lower sails, staysails, and jib.
12	1				1	Air clear, sunshine, took observation: zenith distance 23° 58′, declination of the sun 23° 29′, latitude 47° 27′, variation of the compass 1¾ rhumb, because the difference between the dead reckoning and the observation is 28 minutes. <sup>[11]</sup>

			In 24 h	From Vaua					
VC 1	R	DK	DL	DiK	DLo	Lat.	DGM	R	Long.
By Observation	SE0°34′S	116	S 83'	E 81	122′	47° 27′	1371/4	SE/E2°49'S	11° 32′

[<u>11</u>]

Khitrov gives the latitude as 47° 29′.

#### 의 June 11, 1741. After Midday

### <u>Key</u>

Н	K	W	С	L	
1	2 3/4	NE	ESE	1/2	Topgallantsail wind, clear with passing clouds; carrying topsails, lower sails, trysail, and jib.
2	4			1/2	
3	4 ½			1/2	Topsail wind, cold, weather as before.
4	4 ½			1/2	
5	4		SE/E³/₄E	1/2	
6	3 ½			1/2	Signaled to the <i>St. Paul</i> to come towards us to talk over the position, the distance from Vaua, the variation of the compass. This was done. It was agreed that, if at night bottom should be found, a gun should be fired as a signal to heave to until the other ship came up.
7	2 ½		ESE½E	1/2	
8	1 3/4		SE/E½E	1/2	Took a reef in the topsails. <i>St. Paul</i> SE by S, two lights on it as a signal that sounding was going on; we also sounded in 90 fathoms but no bottom.
9	2	NE/E		1/2	
10	3 1/4			1/2	
11	3			1/2	
12	2 ½	NE	ESE	1/2	
1	2 3/4		SE/E <sup>1</sup> / <sub>4</sub> E	1/2	
2	3 1/4		ESE	1/2	
3	3 ½			1/2	Topgallantsail wind, cold.
4	2 3/4			1/2	
5	3 1/4		ESE½E	1/2	St Paul E by S, ½ mile.
6	2 3/4			1/2	
7	3			1/2	Wind freshening.
8	3 1/4			1/2	
9	4	N/E	E¼S	1/2	Topsail wind, cold, cloudy.
10	4 3/4		E½S	1/2	Wind freshening; carrying reefed topsails, lower sails, staysails, and jib.
11	4 ½		E/S		
12	4 ½				

		In	1 24 hou	From Vaua					
VC 11/4	R	DK	DL	DiK	DLo	Lat.	DGM	R	Long.
By Dead Reckoning	SE/E2°54'S	79½	S 47.5′	E 64	93′	46° 40′	156½	SE/E2°47′S	13° 05′

Н	K	W	С	L	
1	4	NE/N	ESE½E		Topgallantsail wind, cold, cloudy; carrying all sails except the spritsail; let out reefs in the topsails.
2	4 1/4			1/2	
3	4 ½			1/2	
4	4 ½		ESE1/4E	1/2	Clear with passing fog.
5	4 ½		E/S	1/2	
6	4 ½			1/2	Topsail wind, cold.
7	4 ½			1/2	
8	4 3/4			1/2	St. Paul E½S, not far away.
9	3 1/4	NNE	E½S	1	
10	3		Е	1	Topgallantsail wind, cold, cloudy; occasionally the moon and stars shine; foggy. Took a reef in the topsails, during the fog bells were rung on the <i>St. Paul</i> and on our ship.
11	2 ½		E½S	1	
12	2 3/4		ESE½E	1	
1	1 1/4	NE/N	E/S	2	Two lights on the <i>St. Paul</i> , which means that soundings are taken.
2	1			2	
3	1			2	We also sounded in 90 fathoms but found no bottom. Little wind, fog, wet, northerly swell.
4	3/4			2	
5	3/4	NNE		1/2	
6	1			1/2	Let out the reefs in the topsails.
7	1 1/4			1/2	Topgallantsail wind, cold, cloudy and sunshiny and foggy.
8	1 1/4			1 ½	
9	1			1 ½	
10	1			1 ½	
11	1			1 ½	
12	1			1 ½	Took an observation: zenith distance 22° 44′, declination of the sun 23° 30′, latitude 46° 14′ N. <sup>[12]</sup>

-		I	n 24 hc	From Vaua					
VC 11/4	R	DK	DL	DiK	DLo	Lat.	DGM	R	Long.
By Observation	SE/E5°16′E	57	S 26'	E 48	69′	46° 14′	170½	SE/E2°09'S	14° 14′

[ $\underline{12}$ ] Khitrov gives the latitude as 46° 09′.

### ħ June 13, 1741. After Midday

### <u>Key</u>

Н	K	W	С		L	
1	3/4	NNE	E/S	2	1/2	Little wind, clear with passing clouds; carrying topsails, foresail, and trysail; northerly swell.
2	1 1/4	NE/N		2	1/2	
3	1 ½			2	1/2	
4	1			2	1/2	
5	3/4	N	ENE			Unsteady wind and little of it, clear. Through the trumpet had a talk with Captain Chirikov about our position, course, and distance from Vaua. It was unanimously agreed to change the course and sail ENE.  [13] Wind shifted at 5 o'clock, and, because of the night, we took a reef in topsails.
6	1			2	1/2	
7	3/4			2	1/2	
8	1			2	1/2	
9	1/2	N/E	E/N	2	1/2	
10	1/2	NE/N	E/S	2	1/2	
11	3/4			2	1/2	St. Paul NNE, ¼ mile.
12	1	N/E	E/N	2	1/2	
1	1/4	N	ENE	2	1/2	Little wind, drizzly, foggy.
2	3/4			2	1/2	
3	3/4			2	1/2	Carrying lighted lantern at the stern as a signal to the <i>St. Paul.</i>
4	1			2	1/2	
5	1/2		ENE½E	2	1/2	Wind as before, only unsteady.
6	1/4			2	1/2	
7	1/2			2	1/2	
8	3/4					
9	1/4		ENE			
10	1/2			2	1/2	Very light wind and calm, air clear, sky overcast.
11	1/4			2	1/2	
12	1/2					

		In	24 ho	From Vaua					
VC 11/4	R	DK	DL	DiK	DLo	Lat.	DGM	R	Long.
By Dead Reckoning	SE/E0°09′E	17	S 9.3'	E 14	20′	46° 05′	174½	SE/E2°05'S	14° 34′

[13] E by N according to Khitrov. This is the change in course agreed upon on May 4 (see p. 38) in case Juan de Gama Land were not found by the time latitude 46° had been reached on the SE by E course from Vaua. See also the journal of the *St. Paul*, under June 13 (p. 286) and Chirikov's report, p. 313.

Н	K	W	С	L	,	
1	1/4	N	ENE	2	1/2	Very light wind and unsteady, air thick, northerly swell; carrying topsails and lower sails.
2	1/2			2	1/2	
3	1/2			2	1/2	
4	1/2			2	1/2	
5	1/4			2	1/2	
6	1/4			2	1/2	
7	1/4	NE	ESE			Light air, calm; took a reef in topsails; cloudy and drizzly; <i>St. Paul</i> NW by W.
8	1/4			2	1/2	
9	1/4			2	1/2	
10	1/4	NE/E	SE/E	2	1/2	
11	1/2	ENE	SE	2	1/2	
12	1/4	E/S	S/E	2	1/2	Calm; lowered topsails on caps, clewed up mainsail and foresail, allowed for the swell which was running from N to S. <i>St. Paul</i> W by N, ½ mile.
1	1/4	ENE	SE	2	1/2	
2	1/4	E/N	SE/S	2	1/2	At times light wind and fog; set topsails, hoisted foresail and mainsail.
3	1/4			2	1/2	
4	1	E/N	N/E	1		Topgallantsail wind, cold; tacked to starboard, let out the reefs in topsails, hoisted staysails and jib.
5	2 ½		N½E			
6	3			1		Cloudy, drizzly, foggy.
7	2 ½			1		
8	2 ½			1		
9	3					Topsail wind, cold, gloomy.
10	2 ½	Е	N/E½E			
11	2 1/4	E/N	N/E	1		Topgallantsail wind, cloudy, foggy, drizzly.
12	2 3/4			1		

		Ir	n 24 hou	From Vaua					
VC 11/4	R	DK	DL	DiK	DLo	Lat.	DGM	R	Long.
By Dead Reckoning	NNE2°46′N	20	N 18.5′	E 6.5	9′	46° 23′	172¾	SE/E0°40'S	14° 43′

#### C June 15, 1741. After Midday

# <u>Key</u>

Н	K	W	С	L	
1	3	ENE	N	3/4	Topsail wind, cold, cloudy, air thick; carrying upper and lower sails.
2	3 1/4			3/4	
3	3 1/4			3/4	Clewed and brailed up the mainsail and set the mainstaysail because the <i>St. Paul</i> is dropping behind.
4	3 ½			3/4	
5	4		N½E		
6	3 3/4	Е	N/E½E	3/4	Took a reef in the topsails. The <i>St. Paul</i> is by the wind, about 2 miles away. We steered for her about 8 o'clock, and when we had come closer we put about and sailed again by the wind.
7	3	E/N	N/E		
8	4 ½		NNW½W		
9	3 1/4		N/E1/4E	1 1/4	
10	3 1/4			1 1/4	Clear with passing clouds.
11	3 1/4			1 1/4	Reef-topsail wind, cold.
12	3			1 1/4	St. Paul NW by W, 1½ miles.
1	3			1 1/4	Easterly swell.
2	3			1 1/4	
3	2 3/4			1 1/4	
4	3 1/4			1 1/4	
5	2 ½			1 1/4	The <i>St. Paul</i> is by the wind from us, about 4 or more miles distant.
6	2 3/4			1 1/4	
7	6		NNW½W		On that account we changed our course so that the two ships might not become separated.
8	6			_	
9	5				When we had come close to the <i>St. Paul</i> we put about again and sailed by the wind.
10	3 ½		N/E	1 1/4	
11	3 ½			1 1/4	
12	3 1/4			1 1/4	Reef-topsail wind, chilly, cloudy, drizzly.

			In 24 l	nours		From Vaua	<u> </u>		
VC 11/4	R	DK	DL	DiK	DGM	R	Long.		
By Dead Reckoning	N6°12′E	84	N 83'	E 9	13'	47° 46′	161¾	SE/E5°09′E	14° 56′

### 3 June 16, 1741. After Midday

# <u>Key</u>

Н	K	W	C	L	
1	2 ½	E/N	N/E	1 ½	Topsail wind, chilly, drizzly, cloudy; carrying foresail, trysail, main-staysail, topsails with one reef in them.
2	2 ½			1 1/2	
3	2			1 ½	
4	4 ½		NNW		Hauled around by the wind in order to get in touch with the <i>St. Paul</i> , and as we drew near we backed the foretopsail.
5	2	ENE	N	3 ½	
6	1		N½E	1 1/2	Talked with Lieut. Chikhachev of the <i>St. Paul</i> and told him that in case the wind should shift to easterly and he should desire to communicate with the Captain Commander, he should fly the jack from the gaff and fire a gun.
7	3 1/4			1 ½	
8	1 1/4			1 ½	Made a port tack and gave the agreed signal to the <i>St. Paul</i> to do likewise.
9	3 1/4		SE	1 ½	
10	2		SE½S	1 ½	
11	2			1 ½	
12	2 1/4	E/N	SE¾S	1 ½	Topsail wind, chilly, cloudy.
1	2 1/4		SE/S <sup>1</sup> / <sub>4</sub> E	1 ½	The St. Paul is near our ship.
2	1 ½			1 ½	
3	1 ½	Е	SSE¼E	1 ½	
4	1 ½			1 ½	Set the mainsail, hoisted the topmast-staysail.
5	3 1/4		N/E½E	1 1/4	
6	3/4			1 1/4	Reef-topsail wind, chilly.
7	3 ½		NNE1/4E		
8	2 ½			1 1/4	
9	1 3/4	ESE	NE		Topgallantsail wind, cloudy, cold.
10	1 ½			1 3/4	Light wind, clear with passing clouds and fog.
11	1 1/4	E/S	NE/N		
12	1		NNE½E		Let out reefs in topsails, carrying upper and lower sails.
					·

		In	24 ho	From Vaua					
VC 11/4	R	DK	DL	DiK	DLo	Lat.	DGM	R	Long.
By Dead Reckoning	NNE3°47′E	18	N 16′	E 8.5	12′	48° 02′	1611/4	SE/E6°51′E	15° 05′

#### 

# <u>Key</u>

Н	I	ζ	W	С	]	L	
1	1	3/4	Е	NNE¼E	2		Topgallantsail wind, chilly, cloudy, foggy, and wet; carrying topsails, foresail, trysail, and staysails.
2	2	1/4	ESE	NE	2		
3	1	1/2			2		
4	2	1/4		NE½N	2		Clewed and brailed up the foresail.
5	2			NE½E	2		Laid the main-topsail on the topmast, lowered the staysails and jib in order to wait for the St. Paul.
6	1			NE¼E	2		
7		1/2			2		
8		3/4			2		Took a reef in the topsails, set foresail, hoisted fore-topmast-staysail.
9	1	1/2			2		
10	2		SE/E	NE/E½E	1	1/2	Set jib and main-topmast-staysail.
11	3		SE	ENE	1	1/2	Hoisted mainsail.
12	2	3/4					Lowered jib and staysails because the wind increased, clewed up mainsail and foresail, lowered fore-topsail, heaved the lead without finding bottom in 90 fathoms, filled fore-topsail, and set the foresail. <i>St. Paul</i> bears NNW.
1	2	3/4		ENE½E	1	1/2	
2	3	1/2	SE/E	NE/E			
3	2	1/2	SE		1	1/2	
4	2	1/4			1	1/2	
5	2	1/2			1	1/2	Set the mainsail.
6	3						
7	2	1/2	SE/S	ENE¾E	1	1/2	Topgallantsail wind, chilly, cloudy, damp.
8	2	1/4			1	1/2	
9	1	1/2		E/N	2		
10	1	1/4					Light wind, weather as before.
11	1		SE	ENE½E			Carrying upper and lower sails except the spritsail. The topsails have a reef in them.
12	1	3/4	SE/E	NE/E	2		

		Ir	24 hou	From Vaua					
VC 11/4	R	DK	DL	DiK	DLo	Lat.	DGM	R	Long.
By Dead Reckoning	NE/E1°27′N	44	N 25.4′	E 36	54′	48° 27′	165¾	ESE1°25'S	15° 39′

#### 의 June 18, 1741. After Midday

### <u>Key</u>

_						
H		K	W	С	L	
1	2	1/2	ESE	NE	1 1/4	Topgallantsail wind, chilly, damp, cloudy.
2	2	1/2			1 1/4	
3	3	1/2			1 1/4	
4	3	3/4		NE1/4E	1 1/4	
5	3	3/4	SE/E	NE/E		Topsail wind, chilly, weather as before.
6	3	3/4			1 1/4	
7	3	3/4			1 1/4	
8	3	3/4			1 1/4	
9	4				1 1/4	Reef-topsail wind, cold.
10	3	1/2			1 1/4	
11	2	1/4			1 1/4	Lowered staysails, backed fore-topsail, sounded in 90
						fathoms, but no bottom; filled fore-topsail. St. Paul NNW½W.
12	2	3/4			1 1/4	11117211.
_						
1	2	1/2			1 1/4	
2	2	3/4			1 1/	
3	3				1 1/4	
4	3	1/2		NE/N		Sailed for the <i>St. Paul</i> , signaled her that we desired to talk with them. We discussed whether we should go to the 45th
						[46th] parallel on the SE/E course from Vaua, as was
						agreed upon at the Harbor of St. Peter and St. Paul. [14] The
						wind being contrary, we decided to sail between N and E
						until the wind was more favorable.
5	4	1/4				
6	4	1/4	ESE	NE	1	
7	4	3/4			1	
8	3	1/2		NE¼E		
9	3				1	
10	3	1/2			1	
11	4	1/2			1	
12	4					Reef-topsail wind, chilly, cloudy, foggy, wet.

		In	24 ho	From Vaua					
VC 11/4	R	DK	DL	DiK	DLo	Lat.	DGM	R	Long.
By Dead Reckoning	NE/E0°53′E	77.4	N 42'	E 65	99′	49° 09′	175½	ESE3°48′E	17° 38′

[<u>14</u>]

Khitrov's journal: "When we drew nearer we inquired whether they still agreed to go on the northerly course since we had not yet gone in that direction as far as we had planned. They were of the opinion that this course should be followed when the wind was fair and, when it was not, we should keep more easterly." See also the journal of the *St. Paul* under June 18 (p. 287).

Н	K	W	С	L	
1	5	ESE	NE	1	Topsail wind, drizzly weather; carrying foresail, mainsail, trysail, staysails, topsails, and one reef.
2	5			1	
3	5 ½			1	
4	4			1	
5	4			1	Lowered staysails.
6	3 1/4	SE/E	NE/E	1 ½	
7	2 3/4	ESE	NE	1 ½	Took two reefs in topsails.
8	2 ½			1 ½	
9	2 1/4			2 ½	
10	2			2	Furled fore-topsail.
11	2			2	Clewed up mainsail.
12	2 1/4			2	Backed main-topsail; sounded in 90 fathoms and no bottom; filled main-topsail and hoisted main-staysail.
1	2 1/4			2	
2	3 ½			1 ½	
3	3 1/4			1 ½	
4	2 ½			1 ½	
5	2 3/4		NE½N	1 ½	At the end of this hour we set the fore-topsail with two reefs in it.
6	3	E/S	NE½N	1 ½	
7	2 3/4			1 ½	
8	3		NE/N	1 ½	
9	2 ½			1 ½	
10	2 3/4		S/E	1 ½	At the beginning of this hour we came about on the port tack; <sup>[15]</sup> no signal was made to the <i>St. Paul</i> because she was so close that she followed us without a signal.
11	3			1 ½	
12	3 ½			1 ½	[16]
	_	_			

			In 24 h	ours			From Vaua			
VC 11/4	R	DK	DL	DiK	DLo	Lat.	DGM	R	Long.	
By Dead Reckoning	NE1°26′E	57	N 39'	E 41	63′	49° 48′	181	E/S3°39′S	18° 41′	

- [15] Called "backboard" tack in the original.
- [16] According to Khitrov an observation taken at noon gave latitude 50° 13′, but owing to the haze on the horizon it was not used.

### ħ June 20, 1741. After Midday

#### <u>Key</u>

Н	K	W	С	L	
1	3	E/S	S/E	2	Strong reef-topsail wind, wet; furled fore-topsail, lowered main-staysail, set mainsail, took three reefs in main-topsail.
2	2 3/4			2	
3	2 ½			2	
4	2 ½			2	
5	2 ½			2	Undersail wind, gale.
6	2			2 ½	Furled main-topsail, carrying foresail, mainsail, trysail. Because the <i>St. Paul</i> is considerable distance from us, we clewed up mainsail and hoisted main-staysail.
7	2			2 ½	
8	2	Е	S/E½E	3	
9	2 1/4			3	
10	1 ½			4 ½	St. Paul NW, 2 miles; lowered main-staysail; clear with passing clouds; hauled up the weather clew of the foresail.
11	1 ½			4 ½	
12	1 1/4			4 ½	
1	1		SE/E	5 ½	St. Paul not in sight. Clewed up foresail, set main-staysail, hove to; gale blowing. [17]
2	1			5 ½	
3	1 ½			5 ½	
4	5		NW		Got under way, hoisted foresail, sailed with a view of finding the <i>St. Paul</i> which disappeared at 10 o'clock; failed to sight her; hove to under trysail and main-staysail.
5	1 ½		SE½S	5 ½	
6	1			5 ½	
7	1			5 ½	
8	1			5 ½	
9	1			5 ½	Strong reef-undersail wind.
10	1			5 ½	
11	1			5 ½	Clear with passing clouds.
12	1			5 ½	

		In	24 hou		From Vaua				
VC 11/4	R	DK	DL	DiK	DLo	Lat.	DGM	R	Long.
By Dead Reckoning	SW/S6°29′W	34	S 26.4'	W 22.5	35′	49° 22′	1781/4	ESE5°12′E	18° 06′

[17]

Khitrov's journal: "At the beginning [of 10 o'clock at night] we lowered the main-staysail, made fast the fore-sheet [in order to wait] for the *St. Paul* because she is from us [?] and not near. At 11 o'clock she disappeared from sight. We carried the foresail with the fore-sheet fast; mizzen sail against the mast. At 1 o'clock at the change of the watch I learned that the *St. Paul* was out of sight and therefore clewed up the foresail and laid to under the mizzen- and main-staysails. At 3:30 we hoisted the foresail and sailed in the direction [?] in search of the *St. Paul*, because she had been seen on that course; at 4:30 we furled the foresail and laid to under the main-staysail and mizzensail. Undersail wind."

On the separation of the two vessels see also Waxel's report, p. 271; the journal of the *St. Paul* under June 20 (p. 287); and Chirikov's report, p. 313.

Н	K	W	С	L	
1	1	NE/E	SE/E½E	5 ½	Strong reef-undersail wind, cloudy and sunshiny; carrying mainsail and trysail.
2	1			5 ½	
3	1			5 ½	
4	1			5 ½	
5	1			5 ½	
6	1			5 ½	Lowered the fore and main yards to half-mast; took a reef in mainsail in order to be safe.
7	1			5 ½	
8	1			5 ½	
9	1			5 ½	
10	1			5 ½	Clear with passing clouds.
11	1			5 ½	
12	1			5 ½	
1	1			5 ½	
2	1			5 ½	
3	1			5 ½	
4	1			5 ½	Wind going down a little.
5	1	NNE		5 ½	
6	1			5 ½	Hoisted fore and main yards to their places.
7	1			5 ½	
8	1	N/E	NW/W	4	At the end of the hour we set foresail; in addition we were carrying trysail and main-staysail; sailed NW in search of the <i>St. Paul</i> but could not find her. When we hove to the <i>St. Paul</i> bore NW about 1½ German miles. According to our calculations we are now SW and about 11 miles from the place where we hove to, and the <i>St. Paul</i> is NW from us about 4 or more miles. We kept this course until noon; had a lookout at the topmast but could not see a sign of the ship.
9	2 1/4	NNE	NW	4	
10	2 1/4			4	Reef-topsail wind, cloudy, cold.
11	2 ½			4	
12	2 ½			4	Sunshine; furled foresail and hove to. Took observation: zenith distance 26° 22′, declination of the sun 23° 08′, latitude 49° 30′.

		In 2	24 hou	From Vaua					
VC 11/4	R	DK	DL	DiK	DLo	Lat.	DGM	R	Long.
By Observation	NW/W3°24′W	16	N 8′	W 14	21′	49° 30′	1741/4	ESE5°28′E	17° 45′

C June 22, 1741. After Midday

Н	K	W	С	l 1	Ĺ	
1					1/2	Doof and angell wind aloudy and associate house to
1	1	N/E	E½N	)	72	Reef-undersail wind, cloudy and sunshiny; hove to under trysail and main-staysail.
2	1			5	1/2	
3	1			5	1/2	
4	1			5	1/2	
5	1			5	1/2	
6	1			5	1/2	Undersail wind, swell from NE.
7	1			5	1/2	
8	1			5	1/2	
9	3/4		Е	5	1/2	Reef-topsail wind. We could have advanced on our course had we not been obliged to look for the <i>St. Paul</i> .
10	3/4			5	1/2	
11	1/2	N	ENE½E	5	1/2	Topsail wind, clear with passing fog and rain.
12	1/2			5	1/2	
1	1/2			5	1/2	
2	1/2			5	1/2	Heavy NE swell.
3	1/2			5	1/2	
4	1/2	N/E		5	1/2	Looked in vain from the topmast for the <i>St. Paul</i> . It had been agreed that if we became separated we should go back to the place where we parted, which place is NNE¾E, 9 German miles from us; the latitude of that place is 49° 25′, and longitude from Vaua 18° 20′. We cannot reach that spot because of the wind. Taking this into consideration the Captain Commander, Waxel, Khitrov, and Eselberg decided to go to the 45th parallel, the place agreed upon, on the course SE by E from Vaua, since the wind was fair. [18]
5	3 ½	N/W	SSE			Set foresail and let out the reefs, hoisted topsails, let out two reefs in main-topsail; topsails on the caps, mainsail clewed up.
6	3 ½					
7	4					
8	4					Reef-topsail wind, cold, drizzly, sunshiny.
9	3					
10	2 3/4	NW/N				Topgallantsail wind, cold, weather as before.
11	3 ½					Topsail wind, cold.
12	3 1/4					

		]	In 24 ho	From Vaua					
VC 11/4	R	DK	DL	DiK	DLo	Lat.	DGM	R	Long.
By Dead Reckoning	S/E1°25′E	40	S 38.7′	E 8.7	13′	48° 51′	180¾	ESE2°51′E	17° 58′

[<u>18</u>]

Khitrov's journal: 4 A.M. "We looked in vain from the crosstrees for the *St. Paul*. According to the understanding we were to go to the place where she was last seen by us, which place was by our reckoning NNE¾E, 9 German miles distant, but head winds prevented our doing so. On that account the Captain Commander decided to go to latitude 46° N, on the rhumb from Vaua SE by E. We cleared the foresail and steered SSE, lowered the foreyards, set both topsails reefed."

### 3 June 23, 1741. After Midday

# <u>Key</u>

Н	K	W	C	L	
1	3 1/4	N/W	SSE		Topsail wind, clear with passing clouds; carrying foresail and mainsail; NE swell.
2	2 3/4				·
3	2 3/4				
4	3 1/2				
5	3 3/4		S		At this hour the Captain Commander, Waxel, and Khitrov
J	3 /4		5		agreed to sail the course indicated.
6	4 1/4				
7	3 ½				
8	2 3/4	NW			Topgallantsail wind, cold; hoisted topsails.
9	3 1/4				Set mainsail and foresail.
10	2 ½				
11	4				Hoisted staysail and jib.
12	3 3/4				Sounded in 90 fathoms, but no bottom; let out reef in maintopsail.
1	3 3/4	W/N			
2	3 ½				Drizzly, wet, clear with passing clouds.
3	4				
4	4 ½				Topsail wind and cold; all sails reefed; carrying lighted lanterns.
5	4 ½		S/W		Let out the spritsail.
6	5				
7	4 3/4	W			Strong topsail wind, cold; let out the last reefs in topsails.
8	5				
9	4 ½				Cloudy, foggy, wet.
10	4 ½				
11	3 ½				Occasional sunshine.
12	5				Reef-topsail wind, cold, weather as before.

		I	n 24 hoi	From Vaua					
VC 11/4	R	DK	DL	DiK	DLo	Lat.	DGM	R	Long.
By Dead Reckoning	S/W4°10′W	91	S 87.5′	W 24.5	36′	47° 24′	185¾	ESE3°51′S	17° 22′

#### 

# <u>Key</u>

Н	K	W	С	L	
1	5 1/4	W/S	S/W	1/2	Topsail wind, cold, cloudy; furled spritsail; carrying topsails, foresail, mainsail, and trysail; westerly swell.
2	6			1/2	
3	5 ½			1/2	
4	5		S/W½W	1/2	Reef-topsail wind, cold.
5	4 3/4	W		1/2	Took a reef in topsails; drizzly, damp.
6	4 ½			1/2	
7	2 ½		SSW½W	1/2	Took two reefs in topsails.
8	2 ½		SSW	1/2	
9	4 1/4			1/2	
10	3 3/4			1/2	Sounded in 90 fathoms, and no bottom.
11	3 ½			1/2	
12	4			1/2	Wind moderating.
1	3 3/4			1/2	
2	3 ½			1/2	Heaved the lead twice, and no bottom.
3	4			1/2	
4	4 1/4			1/2	Hoisted staysail.
5	4 1/4	W/N		1/2	
6	4 3/4		S/W½W		Let out reef in mainsail.
7	4 3/4				
8	4 1/4				
9	4 ½				
10	4	W			Topsail wind, cold, drizzly.
11	4 1/4	W/N			Let out the last reefs in the topsails.
12	5	_	S/E <sup>1</sup> / <sub>4</sub> E		Sky overcast.

		In	24 ho	From Vaua					
VC 11/4	R	DK	DL	DiK	DLo	Lat.	DGM	R	Long.
By Dead Reckoning	SSW3°04′W	102	S 92'	W 44	64′	45° 52′	1901/4	SE/E0°09′E	16° 18′

#### 의 June 25, 1741. After Midday

# <u>Key</u>

Н	K	W	С	L	
1	4 1/4	W/N	SE½E		Topsail wind, cold, cloudy, sunshiny; carrying the fore and main-topsails.
2	4				
3	2 3/4				Saw many ducks.
4	2 ½				[19]
5	2 ½		SE/S		Topgallantsail wind, chilly, weather as before.
6	2				
7	2	W			
8	2 1/4				
9	2 ½				Little wind.
10	1 1/4				Clewed and brailed up the mainsail; sounded in 90 fathoms, and no bottom.
11	1				
12	1				
1	1 1/4				Warm, drizzly, wet.
2	1				Now and then the moon and stars are seen.
3	3/4				
4	1				
5	1				Hoisted the jib and topmast-staysail.
6	3/4				
7	1 ½				
8	3	WSW			
9		calm			Cloudy, sunshiny; lowered jib and staysail, clewed up the fore and mainsail, lowered topsails on the caps. No wind.
10		"			
11		"			
12		"			Weather as before, atmosphere thick.

		]	In 24 ho	From Vaua					
VC 11/4	R	DK	DL	DiK	DLo	Lat.	DGM	R	Long.
By Dead Reckoning	S/E2°25′E	37	S 35.8'	E 8.7	12′	45° 16′	1981/4	SE/E1°33'S	16° 30′

[<u>19</u>]

In Khitrov's journal it is stated that at 4 o'clock in the afternoon Bering called Waxel, Khitrov, and Eselberg into consultation about the course to sail. At the Harbor of St. Peter and St. Paul it had been agreed to sail to the 46th parallel in search of land; but this parallel had already been passed, and, though birds were seen, indicating that land was not far off, land itself was not sighted. Taking all these points into consideration the officers decided to continue on the southerly course until noon of the 26th, and accordingly the course steered was SE by S.

## ♀ June 26, 1741. After Midday

#### <u>Key</u>

Н	K	W	С	L	
1	3 ½	SE/S	ENE		Topgallantsail wind, cloudy, sunshiny; carrying all sails except spritsail.
2	3				
3	2 3/4				
4	3				
5	3 3/4	SE			Topsail wind, cloudy.
6	4				
7	4 1/4	SSE	NE/E³/₄E		[20]
8	4 ½				
9	5				Cold reef-topsail wind.
10	5 ½				Fog; heaved the lead, no bottom in 90 fathoms.
11	6 ½				
12	6 ½				Heaved lead, no bottom.
1	5		NE/E½E		
2	4 ½				Took a reef in the fore-topsail; sounded, no bottom.
3	4 3/4				Took a reef in topsails.
4	5 ½				
5	5 3/4				
6	6 3/4				Strong reef-topsail wind.
7	8		ENE		Undersail wind, drizzly.
8	5 3/4				Clear with passing clouds; took another reef in fore-topsail.
9	4 ½	S/E			Reef-topsail wind, chilly.
10	5		NE/E½E		
11	6 ½				Let out two reefs in main-topsail.
12	8				Storm, sky covered with clouds.

			In 24 ho	From Vaua					
VC 11/4	R	DK	DL	DiK	DLo	Lat.	DGM	R	Long.
By Dead Reckoning	E/N0°17N	122	N 24.4′	E 119.6	171′	45° 40′	217¾	SE/E3°52′E	19° 21′

Khitrov's journal: "Although on the 25th we agreed to sail south, yet we found no land, which proves that the map of Delisle de la Croyère, which locates Juan de Gama Land as far as the 24th [44th?] degree is not accurate. Under the circumstances we concluded not to go farther south but instead to carry out the original plan made at the Harbor of St. Peter and St. Paul and sail between north and east."

## ħ June 27, 1741. After Midday

### <u>Key</u>

Н	K	W	С	L	
1	4 1/4	SE/S	ENE		Topsail wind, cloudy, chilly; let out all the reefs in topsails; carrying all the sails except the spritsail.
2	4				
3	5 1/4				
4	5 ½				Strong reef-topsail wind.
5	5 ½				
6	5 ½				
7	5 ½		NE/E½E		
8	6 ½				Reef-undersail wind; took a reef in topsails.
9	5 3/4	SSE			Hauled down jib and main-topmast-staysail.
10	5 ½				Sounded in 90 fathoms, but no bottom.
11	5				Cold reef-topsail wind.
12	5				Heaved the lead.
1	5 ½	SE/S	ENE		
2	4 3/4				Heaved the lead, no bottom.
3	4				Cold topsail wind; set jib and main-topmast-staysail; let out all the reefs in topsails.
4	4 3/4				
5	4 ½		NE/E½E		
6	4 3/4				Wind as before, drizzly weather.
7	4 ½				
8	4 1/4				
9	4 1/4				Took a reef in topsails.
10	3 1/4				Topgallantsail wind, weather as before.
11	3				
12	3 1/4				Carrying all sails except the spritsail.

			In 24 ho	From Vaua					
VC 11/4	R	DK	DL	DiK	DLo	Lat.	DGM	R	Long.
By Dead Reckoning	E/N0°16′E	113	N 21.6′	E 111.3	163′	46° 02′	2381/4	ESE3°08'S	22° 04′

Н	K	W	C	L	
1	4 3/4	SE/E	NE/E½E		Topsail wind, chilly, drizzly; carrying all sails except the spritsail. The topsails have a reef in them.
2	4 3/4				
3	5				
4	4 1/2				Thick fog, wet, heavy SW swell.
5	4 1/4				
6	3				Fog; sounded in 180 fathoms, no bottom.
7	4		ENE		
8	4				Took two reefs in topsails.
9	4 ½				Sounded in 90 fathoms, no bottom.
10	3 ½				
11	3				Topgallantsail wind, chilly, wet, foggy.
12	2 3/4				
1	2 3/4	SSE	NE/E½E		
2	2				Fog; sounded in 90 fathoms, no bottom.
3	2 ½				Let out two reefs in fore-topsail and the second reef in main-topsail.
4	3 1/4				
5	4 1/4				
6	4 1/4				Let out a third reef in the main-topsail.
7	4				Set the spritsail.
8	3 3/4				
9	3 1/4				
10	2 ½				Clear with passing fogs.
11	3 1/4				
12	3 ½				Carrying all sails except the main-staysail.

		]	n 24 h	From Vaua					
VC 11/4	R	DK	DL	DiK	DLo	Lat.	DGM	R	Long.
By Dead Reckoning	E/N1°21′N	87	N 19'	E 85	129.6′	46° 21′	253¾	ESE0°17′S	24° 07′

### C June 29, 1741. After Midday

## <u>Key</u>

Н	K	W	С	L	
1	4 1/4	SSW	NE/E		Topsail wind, heavy fog, chilly; carrying all sails except the main-staysail. [21]
2	4 ½				
3	4				Clear with passing clouds.
4	4				Lowered mainsails and jib.
5	3 3/4				Topgallantsail wind, weather as before.
6	3 ½				
7	3 1/4		NE½E		
8	3 ½				Heavy and damp fog.
9	3 ½				Took reef in topsails.
10	3 3/4				
11	3 1/4				Sounded in 90 fathoms, no bottom.
12	3 ½				
1	3 ½		NE/E		
2	3 3/4				Sounded again, no bottom.
3	4				
4	4 1/4				Topsail wind, chilly, foggy, damp.
5	4 1/4		NE½E		
6	4 ½				Clewed up the mainsail.
7	4 1/4				Occasional sunshine.
8	4				
9	4 1/4				Furled spritsail.
10	4 ½				Reef-topsail wind, chilly, weather as before.
11	4 ½		NE/E		
12	4 1/4				Carrying topsails; clewed up foresail and mainsail.

		Iı	From Vaua						
VC 11/4	R	DK	DL	DiK	DLo	Lat.	DGM	R	Long.
By Dead Reckoning	ENE0°03′E	94.5	N 36'	E 87.4	127′	46° 57′	2681/4	ESE3°04′	26° 14′

[21] Khitrov's journal: "Because we had gone too far southward we agreed with the Captain Commander to sail true ENE in order to strike the E by N course, as planned."

### 3 June 30, 1741. After Midday

# <u>Key</u>

Н	K	W	С	L	
1	4 ½	SSW	NE/E		Topsail wind, chilly, thick fog; occasionally the sun breaks through; carrying reefed topsails; foresail and mainsail are clewed up.
2	4 ½				
3	4 ½				
4	4				
5	4				
6	4 ½				
7	4 ½		NE½E		Sky overcast, wind as before.
8	4 3/4				Took two reefs in topsails.
9	5				Fog, wet.
10	5 ½				Reef-topsail wind, cold; sounded in 90 fathoms, no bottom.
11	5 ½				
12	5 1/4				Sounded again with the same result.
1	4 ½	SW			Topsail wind, chilly, wet, fog.
2	4 1/4				Heaved the lead a third time, no bottom.
3	4 ½				
4	4 3/4				Let out all the reefs in the topsails.
5	4		NE/E		
6	3 1/4				Wet, fog.
7	3 ½				
8	3 3/4				
9	3				Topgallantsail wind, chilly, weather as before.
10	3				
11	3		NE½E		Heavy fog, clear with passing clouds.
12	3 1/4				Carrying topsails, foresail, mainsail clewed up.

		I	n 24 ho		From Vaua				
VC 11/4	R	R DK DL DiK DLo Lat.						R	Long.
By Dead Reckoning	ENE0°02′N	102	N 39.3'	E 94.2	138′	47° 36′	284¾	E/S4°58′S	28° 32′

Н	K	W	С	L	
1	3 3/4	SW/W	NE½E		Topgallantsail wind, wet, fog, occasional sunshine; carrying topsails, foresail; mainsail is clewed up.
2	3 1/4				
3	3 ½				It was decided by the officers that the crew should have for dinner watery mush and in the evening thick mush, and because of the scarcity of water each man was to have a limited amount of it. Ensign Lagunov was commanded to see that the orders were obeyed.
4	3				
5	2 3/4				
6	2 1/4				
7	1 ½	NE/E			
8	2 3/4				
9	4				Rain.
10	4 ½				Set trysail.
11	4 1/4				No bottom at 90 fathoms.
12	4				
1	4		NE½E		Topsail wind, fog, heavy rain, high sea.
2	4				
3	4 1/4				Heaved lead, no bottom.
4	4 ½				Hoisted mainsail.
5	5 ½		NE/E		
6	5				Reef-topsail wind.
7	4				
8	3 ½				Clewed up trysail.
9	4 1/4				Did the same to mainsail.
10	4 1/4		NE½E		Wind and weather as before, light rain.
11	4 1/4				Sighted a piece of driftwood about two fathoms in length, and this leads us to believe that the shore is near.
12	3 ½				Sounded with two lead lines in 180 fathoms but did not touch bottom.

		Iı	n 24 hou		From Vaua				
VC 11/4	R	DK	DL	DGM	R	Long.			
By Dead Reckoning	ENE0°09'N	90.3	N 34.8′	E 83.4	125′	48° 11′	299¾	E/S2°24′S	30° 37′

#### 의 July 2, 1741. After Midday

# <u>Key</u>

Н	K	W	С	L	
1	3	S	NE/E		Topgallantsail wind, rain; carrying topsails, foresail, and trysail.
2	3				
3	2 1/4				
4	3				
5	4				Set jib and topmast-staysail, hoisted mainsail.
6	3 ½				
7	2 3/4		NE½E		Topgallantsail wind, foggy, damp.
8	2				Took reef in topsails, lowered staysails and jib.
9	1				
10	1 3/4				Sounded in 90 fathoms, no bottom.
11	1				
12	1 ½				Sounded again, no bottom.
1	3/4		NE/E		Little wind, SW swell, fog, and wet.
2	3/4				
3	1/2				Clewed and brailed up the foresail; did the same to mainsail; let out 180 fathoms of line, no bottom.
4	1/2				
5		calm			Calm; lowered topsails on the caps.
6	1/2	N	ENE	1	Light wind; hoisted topsails and let out the reefs in them, set jib and topmast-staysails.
7	1 ½			1	
8	2 1/4			1	
9	4	N/E	E/N	1	Topsail wind, drizzly.
10	3			1	Took two reefs in fore-topsail and one in main-topsail.
11	4			1	Lowered jib, took another reef in main-topsail.
12	3			1	Wind and weather as before.

		]	In 24 h	From Vaua					
VC 11/4	R	DK	DL	DGM	R	Long.			
By Dead Reckoning	E/N1°36′E	48	N 7.8′	E 46.9	70′	48° 19′	309½	E/S1°35′S	31° 47′

### ♀ July 3, 1741. After Midday

# <u>Key</u>

Н	K	W	С	Ι	_	
1	3 ½	N/E	ENE½E	1	1/2	Reef-topsail wind, cloudy.
2	3 1/4			1	1/2	Took third reef in main-topsail, furled fore-topsail and main-topmast-staysail.
3	3 1/4			1	1/2	
4	3			1	1/2	
5	3 1/4	N	ENE	1	1/2	Wind increased.
6	3 1/4			1	1/2	
7	2 1/4	N/W	NE/E½E	1	1/2	Heavy sea from N.
8	2 1/4	N/W		2		
9	1 1/4			2	1/2	Furled main-topsail.
10	1 1/4			2	1/2	
11	1 1/4			2	1/2	
12	1 1/4			2		
1	1 1/4		NE/E	2		Hoisted main-topsail and put three reefs in it, hoisted main-topmast-staysail.
2	1 1/4			2		
3	1 3/4			2		Hoisted fore-topsail and let out a reef in it, let out two reefs in main-topsail.
4	2 ½			1	1/2	
5	2			1	1/2	
6	1 3/4			1	1/2	Topgallantsail wind, sky overcast.
7	2			1	1/2	
8	2 1/4	NNW	NE½E	1	1/2	Let out a reef in the topsails.
9	2 3/4		NE	1	1/2	Northerly swell.
10	1 3/4			1	1/2	
11	2 ½	NW	NNE½E	1	1/2	Topsail wind, cloudy.
12	2 ½	NW/N	NE/N	1	1/2	

		I	n 24 ho	From Vaua					
VC 11/4	R	DK	DL	DiK	DLo	Lat.	DGM	R	Long.
By Dead Reckoning	E/S1°37′S	52.3	S 1.4′	E 52	76′	48° 18′	321¾	E/S1°16′S	33° 03′

Н	K	W	С	L	,	
1	2 3/4	NW/N	NE	1		Topgallantsail wind, cloudy; carrying all sails except spritsail and main-staysail.
2	3			1		
3	2 ½			1		Northerly swell.
4	2 1/4			1		
5	2			1		
6	2 1/4			1		
7	2 1/4		NE½N	1		Took reef in the topsails.
8	1 3/4		NE	1		
9	1 ½			1		Occasional rain.
10	1 1/4			1		
11	1 3/4			1		Heavy fog.
12	2 ½					
1	1		NE½E			Light wind, cloudy.
2	1 1/4			1	1/2	
3	1 ½			1	1/2	
4	1 ½			1	1/2	
5	1 1/4					
6	1		E/N	2		Wind and weather as before, clear with passing clouds.
7	1/2			2		
8	1/2			2		
9	2		SE	3		Clewed up lower sails, hauled down staysails and topsails.
10	2			3		Northerly swell.
11	2			3		
12	2			3		Cloudy and sunshiny. Took observation: zenith distance 26° 26′, declination of the sun 21° 38′ N, latitude 48° 04′, variation of the compass 1½ rhumb, because the difference in latitude by dead reckoning and observation is 21′ N. [22]

		In	24 ho	From Vaua					
VC 1½	R	DK	DL	DiK	DLo	Lat.	DGM	R	Long.
By Observation (Yushin)	ESE2°30'S	34	S 14'	E 30	45′	48° 04′	330¾	E/S1°25′S	33° 48′
By Observation (Khitrov)	SE/E1°10'S	36	S 21'	E 30	45′	47° 54′	322¾	E/S1°49′S	33° 57′

[22] As indicated in the 24-hour summary, Khitrov's journal gives latitude 47° 54′. This value has been used on the chart (Pl. 1).

Н	K	W	С	L	
1	1/4	No wind	SE	3	Cloudy and sunshiny, northerly swell.
2	1/4			3	Leeway until 8 o'clock was at the rate of 1/4 knot per hour.
3	1/4	"		3	
4	1/4	"		3	
5	1/4	66		3	
6	1/4	66		3	
7	1/4	66		3	
8	1/4	SE/E	NE		Light wind, sky overcast.
9	1/2				Hoisted topsails, staysails, and jib.
10	1				Hoisted foresail and trysail.
11	1 ½				
12	2		NE/E		Topgallantsail wind; set mainsail.
1	2 3/4		NE½E		
2	2 ½				
3	1 3/4	SSE			Light wind; lowered staysails and jib.
4	1				
5	1 ½	SE/E			Hoisted staysails and jib.
6	2				
7	1 ½				
8	1 3/4				Topgallantsail wind.
9	1 3/4				Cloudy.
10	2				
11	1 3/4				Carrying all sails except spritsail. [23]
12	2 1/4				

		Iı	n 24 h	From Vaua					
VC 1½	R	DK	DL	DiK	DLo	Lat.	DGM	R	Long.
By Dead Reckoning	ENE3°08′E	27	N 9′	E 25.6	38′	48° 13′	3341/4	E/S0°51'S	34° 26′

Khitrov's journal: "Filled 39 barrels with salt water for ballast."

#### C July 6, 1741. After Midday

# <u>Key</u>

==					
Н	K	W	С	L	
1	3	SE/E	NE½E		Topgallantsail wind, cloudy; carrying all sails except spritsail.
2	3 ½				
3	3 ½				
4	3 1/4				Let out the spritsail.
5	3 1/4				Unbent the fore-topsail and bent on the one we had before and took three reefs in it.
6	3 1/4				
7	3 1/4	SE/E			
8	3				Furled the spritsail.
9	2 ½				
10	2 1/4				
11	2 1/4				
12	2 1/4				Topgallantsail wind, cloudy.
1	2 ½				
2	2 ½				
3	4				Topsail wind, weather as before.
4	2 3/4				
5	2 3/4				Topgallantsail wind.
6	2 ½				
7	5				Topsail wind, chilly, cloudy.
8	3 ½				Clear with passing clouds.
9	3				
10	3 1/4	ESE	NE	1/2	Topgallantsail wind, weather as before; carrying all sails except spritsail and main-staysail.
11	3			1/2	
12	2 ½			1/2	

		In	24 ho		From Vaua				
VC 1½	R	DK	DL	DGM	R	Long.			
By Dead Reckoning	ENE1°13′N	72	N 29'	E 66	99′	48° 42′	3471/4	E/S0°48′E	36° 05′

#### 3 July 7, 1741. After Midday

# <u>Key</u>

Н	K		W	С	L	
1	2 3	3/4	ESE	NE	1/2	Topgallantsail wind, cloudy; carrying all sails except spritsail and main-staysail.
2	3 !	1/4		NE½E	1/2	
3	3				1/2	
4	2 3	3/4			1/2	
5	3				1/2	Topsail wind at times.
6	3				1/2	Weather as before.
7	2 3	3/4			1/2	
8	3				1/2	
9	2 3	3/4	E/S	NE/N	1/2	Took reef in the topsails.
10	3				1/2	Wind freshening; sounded in 90 fathoms, no bottom.
11	2 !	1/2			1/2	
12	3 !	1/4			1/2	
1	3 !	1/2	ESE	NE½N	1/2	
2	3				1/2	Let out reefs in topsail.
3	2 !	1/4	E/S	NE/N	1	
4	2		Е	NNE	1	Topgallantsail wind.
5	1				1	Light wind.
6	2 !	1/4	E/S	NE/N	1	
7	3		E	NNE	1	Topsail wind.
8	3 !	1/4			1	Let out 4 inches in the mainstay because we notice that when it was tight the vessel did not have a free movement.
9	3				1	
10	3				1 1/4	
11	3 !	1/2			1 1/4	Took reef in topsails.
12	3 !	1/2			1 1/4	Topsail wind, cloudy and rainy.

			In 24 hc	From Vaua					
VC 1½	R	DK	DL	DGM	R	Long.			
By Dead Reckoning	NE3°48′N	67	N 50.7′	E 44.4	68′	49° 33′	353	E/S3°04′E	37° 13′

### ♥ July 8, 1741. After Midday

### <u>Key</u>

Н	K		W	С	]	L	
1	4	3/4	Е	NNE	1		Topsail wind, cloudy and foggy, carrying reefed topsails, staysails, jib, mainsail, and trysail.
2	4	1/4			1		
3	4				1		
4	4	1/2			1		Reef-topsail wind.
5	4				1		Took two reefs in topsails.
6	2	3/4			1	1/2	Lowered jib.
7	3				1	1/2	
8	3				1	1/2	
9	2	1/2			2	1/2	Took three reefs in main-topsail.
10	2	1/4			2	1/2	Furled main-topsail.
11	2	1/4			2	1/2	
12	2	1/4			2	1/2	Topsail wind.
1	2				3		Foggy and wet.
2	1	3/4			3		
3	2	1/2	E/N	N/E	1	1/2	Hoisted fore-topsail with two reefs in it, let out three reefs in main-topsail.
4	3	1/4			1	1/2	
5	2	3/4			1	1/2	Sighted a good-sized piece of driftwood.
6	2	3/4			1	1/2	
7	3				1	1/2	Let out two reefs in main-topsail.
8	2	3/4			1	1/2	
9	3		ENE	N	1	1/2	
10	2	3/4			1	1/4	Sounded in 180 fathoms, no bottom.
11	2	3/4			1	1/4	
12	2	3/4		N½E	1	1/4	Topsail wind, drizzly, SE swell.

		]	In 24 h			From Vaua	ı		
VC 1½	R	DK	DGM	R	Long.				
By Dead Reckoning	N/E5°12′E	68.8	N 66'	E 19.4	30.4′	50° 39′	351½	E6°31′S	37° 43′

#### 의 July 9, 1741. After Midday

# <u>Key</u>

Н	K	W	С	L	
1	2 ½	ENE	N½W	2	Topsail wind, cloudy, wet; carrying reef-topsails and staysails, foresail, mainsail, and trysail.
2	2 3/4			2	
3	2 ½			2	
4	1 3/4	NE/E	N/W	2	Topgallantsail wind.
5	2			2	Weather as before.
6	2		N/W <sup>1</sup> / <sub>2</sub> W	2	
7	1	NE	NNW	2	Little wind.
8	1/2	No wind		2	Sounded in 180 fathoms, no bottom.
9	1/4	66			Lowered staysails, clewed up mainsail and trysail.
10	1/4	66			From 9 to 12 o'clock we drifted about 3/4 of a knot to NNW.
11	1/4	66			
12	1/2	SSW	NE		Light wind, drizzly.
1	1				Cloudy, stars out, topgallantsail wind.
2	1 1/4	SW			Fog, wet.
3	1 ½				
4	2 1/4				
5	1				Let out three reefs in main-topsail.
6	1 1/4				
7	1 ½				Heavy fog, clear with passing clouds.
8	2				
9	2 ½	SW/S			Topsail wind, weather as before.
10	3				
11	2 ½				
12	2 ½				Clear with passing clouds, sun shining. Took an observation: zenith distance 30° 34′, declination of sun 20° 46′, latitude 51° 20′. [24]

				From Vaua					
VC 1½	R	DK	DGM	R	Long.				
By Observation	NNE2°02′N	44	N 41′	E 15.3	24.3′	51° 20′	351¾	E3°50′S	38° 07′

[24] Khitrov's journal gives latitude 51° 27′.

### ♀ July 10, 1741. After Midday

### <u>Key</u>

Н	K	W	С	L	
1	2 3/4	S/W	NE		Topsail wind, cloudy, sunshiny, carrying all sails except spritsail and trysail.
2	3				
3	2 3/4				At times thick fog.
4	2 ½				Thick, wet fog.
5	2				
6	1 ½				
7	3				Cloudy, fog lifting.
8	3				
9	3 3/4				Topsail wind.
10	3 ½				Stars out.
11	3 1/4				Heaved lead, no bottom at 90 fathoms.
12	2 ½				Lowered staysails.
1	2 3/4	SW			
2	1 1/4				Topgallantsail wind.
3	1				
4	3/4				
5	1	SE/S			
6	1 ½				
7	2 1/4				Let out three reefs in the fore-topsail.
8	2 ½				Hoisted staysail and jib.
9	2 1/4				
10	2 ½	SE/E			Cloudy and sunshiny.
11	2 3/4	ESE			
12	3 1/4	_			Thick, wet fog.

			In 24			From Vaua	1		
VC 1½	R	DK	DL	DGM	R	Long.			
By Dead	NE/E½E	571/4	N	Е	81'	51°	3621/4	E2°39′S	39°
Reckoning			27'			28′			

#### ħ July 11, 1741. After Midday

### <u>Key</u>

Н	K	W	С	L	
1	4	SE/E	NE		Reef-topsail wind, cloudy, sunshiny.
2	5				
3	4				Heavy fog on horizon.
4	3				
5	2 3/4				
6	3 1/4				Sighted a dead whale afloat, and on it were many gulls.
7	4				
8	4 ½				Lowered main-staysail.
9	3 3/4				
10	3 ½				Topgallantsail wind.
11	4				
12	4 ½				Topsail wind.
1	5 1/4				Carrying all sails except mainsail and spritsail.
2	4				Hoisted main-staysail.
3	4 3/4				Reef-topsail wind, drizzly, heavy fog, rain.
4	4 3/4				Lowered main-staysail and jib, took two reefs in topsails; heaved lead, no bottom.
5	3 ½				
6	3 ½	SSE			Let out two reefs in topsails.
7	3 ½	S			Let out three reefs in main-topsail.
8	3 3/4				Topsail wind, raw, damp.
9	4	S/W			
10	4				
11	4				Carrying topsails, foresail, and mainsail.
12	3 3/4	SW/S			Clewed up mainsail, foresail, and trysail. [25]

		I			From Vaua	ı			
VC 1½	R	DK	DGM	R	Long.				
By Dead Reckoning	NE/E5°37′E	95	N 44.8′	E 83.8	137′	52° 32′	378	E0°49′S	41° 45′

### 

### <u>Key</u>

Н	ŀ	ζ.	W	С	L	
1	4	1/2	SW	NE		Reef-topsail wind, cloudy.
2	4	1/2				
3	4	1/2				
4	5					Passed much driftwood.
5	5					
6	5					Wind freshening; took two reefs in topsails.
7	4	3/4				
8	4	1/2				
9	4	1/2				Took three reefs in main-topsail.
10	3	3/4				
11	3	3/4				
12	3	1/2	SW/S			Clewed up foresail.
1	1					Furled foresail.
2	2			SE½E	6	
3	4	1/2		NE		At 3:30 we clewed up trysail.
4	5					Set main and fore-topsails with reefs in them.
5	4	1/2				Rain, reef-topsail wind, chilly.
6	5					
7	4	3/4				Let out a reef in main-topsail.
8	5					Let out a reef in foresail.
9	5					Let out two reefs in main-topsail.
10	5	1/2				Undersail wind.
11	6					Set fore-topsail reefed.
12	3					Reef-topsail wind, cloudy, and sunshiny.

		I		From Vaua					
VC 1½	R	DK	DL	DiK	DLo	Lat.	DGM	R	Long.
By Dead Reckoning	NE/E5°56′E	104	N 48.7′	E 92.3	154′	53° 21′	3941/4	E0°58′N	44° 13′

#### C July 13, 1741. After Midday

# <u>Key</u>

Н	K	W	С	L	
1	5	W/S	NE		Strong undersail wind, cloudy, sunshiny; took second and third reef in main-topsail.
2	5				
3	5	W			
4	5				Sighted a piece of driftwood three fathoms long.
5	4 3/4	WNW			
6	4 3/4				Heavy sea running.
7	4 ½				
8	4 3/4				Sunshine. Took the amplitude of setting sun W24°N; latitude 53° 39′; true bearing 35° 38′, variation of compass 11° 38′ E, or one rhumb.
9	4 ½	W			
10	4 ½				Sky clear, moon and stars shining.
11	3 3/4				Furled main-topsail.
12	3				Furled foresail because of darkness.
1	1/2	W/S	N/W <sup>1</sup> / <sub>2</sub> W	6 ½	Hove to, let out trysail.
2	1/2				Sounded, no bottom.
3	3				Got under way, set foresail and main-topsail and let out two reefs, clewed up trysail.
4	4 ½				Set mainsail and fore-topsail.
5	4 ½				
6	4 ½				Undersail wind, wet.
7	4 ½				Let out reef in mainsail, clewed it up and brailed it.
8	4 ½				Sunshine.
9	5	N/W			Reef-undersail wind.
10	6				Clear with passing clouds; set mainsail.
11	4 ½				
12	4 3/4				Wind going down.

			In 24	From Vaua					
VC 1	R	DK	DL	DiK	DLo	Lat.	DGM	R	Long.
By Dead Reckoning	NE/E	1011/4	N 56'	E 84	142′	54° 17′	415	E2°52′N	46° 41′

Н	K	W	С	L	
1	4 1/4	WSW	NE		Undersail wind, drizzly, sunshiny; carrying topsails reefed, foresail, and mainsail.
2	4 ½				
3	4 3/4				
4	4 ½				The Captain Commander, Lieutenant Waxel, Master Khitrov, and Navigator Eselberg had a consultation and decided to steer N by E to the land sighted. [26]
5	5 1/4		N/E		
6	5				Took two reefs in topsails.
7	5 1/4				Reef-undersail wind.
8	5 ½				
9	5 ½				
10	5 3/4				
11	5 1/4				
12	5 3/4				
1	4 ½	W			Furled topsails, lowered staysails on the yards because it was dangerous to navigate at night and in the fog.
2	4				
3	5 ½				Hoisted topsails with three reefs in each, hoisted staysails and trysail.
4	5 3/4				
5	6 ½	W/S			
6	6				Let out a reef in main-topsail, clewed up trysail.
7	5 ½				Sun shining; let out a reef in fore-topsail, hoisted jib, let out two reefs in main-topsail.
8	5				
9	4 ½			1	
10	4 ½				
11	4 ½				Let out two reefs in fore-topsail.
12	4 ½				Reef-topsail wind, clear. Took observation: zenith distance 36° 11', declination 19° 50', latitude 56° 01'; but no correction was made [in latitude by dead reckoning]. Variation of the compass 11/4 rhumb E.

		]	n 24 ho	From Vaua					
VC 1	R	DK	DL	DiK	DLo	Lat.	DGM	R	Long.
By Dead Reckoning	NNE4°50′E	119	N 106′	E 54.8	96′	56° 03′	423½	E6°20′N	48° 17′

[<u>26</u>]

Khitrov does not mention sighting land on this day. Steller says that he saw land on the 15th, but the officers paid no attention to him. It is possible that without Steller's being told about it orders were given to steer in the direction he indicated.

#### July 14, 1741.

#### Decision to Change Course<sup>[27]</sup>

Captain Commander Bering, Lieutenant Waxel, Fleet Master Khitrov, and Navigator Andreyan Eselberg had a meeting to discuss the decision reached on May 4, 1741, in the Harbor of St. Peter and St. Paul. At that time and place it had been agreed after leaving the said harbor to sail SE by E, true, to latitude 46° N, unless land was found before; but if no land was sighted to sail from that parallel E by N steadily until land was discovered. If land should be found either on a SE by E or E by N course we were to coast alongside of it for as long a time as possible so that we might return to the Harbor of St. Peter and St. Paul by the end of September. After we left the said harbor we kept the SE by E course not only to 46° but even to 45° without seeing any land. We then sailed E by N close to 9° of latitude and 35° of longitude, but on this course we equally failed to discover land. On that account we concluded to change our course one point and keep closer to N, that is to go ENE, which course we are now holding as far as the wind permits. By dead reckoning, we find ourselves at present in latitude 54° 34′ N, and longitude from Vaua near 48°, a distance of more than 400 German miles. We had on board 102 barrels of water of different sizes, and by today, July 14, half of it has been used up by the crew. What is left, even if the allowance were reduced, would not last longer than August 25 or at the most until September, for we do not know whether the barrels of water in the lower hold are full or whether some of the water has leaked out. Taking these points into consideration we have decided to sail northward by true compass on the rhumb ENE so that we might in good time examine those northern regions and see whether there is not some land, as we suppose there is, judging by various reports. If we were to continue on easterly courses we should be sailing farther and farther from Kamchatka and, not being able to replenish our supply of water, we should suffer great hardships and, may God preserve us, extreme misfortune. But in going northerly we stand a better chance of finding water for our needs.

> BERING Lieutenant WAXEL Fleet Master Sofron Khitrov Navigator Andreyan Eselberg

From Khitrov's journal. "The reasons for our action will be found in the exact copy of the minutes given on the next page." (Entry under July 14, 4 P.M.)

<sup>[27]</sup> 

Н	K	W	С	L	
1	5 ½	W/S	N/E		Topsail wind, cloudy, sunshiny; let out last reefs in topsails, hoisted trysail.
2	5				
3	4 3/4	W			
4	4 3/4				
5	3	NW	NE/E³/4E		Topgallantsail wind, weather as before.
6	3				
7	2	N	NE/E½E	1/2	Took a reef in topsails; sounded in 180 fathoms, no bottom.
8	1 ½		ENE	1/2	
9	1 1/2			1/2	
10	1 3/4		E/N		Light wind.
11	1				
12	1/4	No wind	NE/N		Lowered topsails on caps, took in all the other sails because of the calm.
1	1/4	"			
2	1/4	"			Sea running from SW. In 5 hours we drifted 1¼ knots towards NE by N.
3	1/4	"			
4	1/4	66			Amplitude of rising sun 59° 00′ N; latitude 56° 30′: true bearing 37° 30′; variation of compass 21° 30′, or 1½ rhumb, as we had a small sea.
5	3/4	E/S	N/E		Little wind, cloudy, sunshiny; hoisted topsails.
6	1 ½				Let out three reefs in topsails, set mainsail, hoisted jib and staysails.
7	3 ½				
8	4				Topsail wind, weather as before.
9	4		N½E		
10	4		N³/4E		
11	4		N/E		Sky clear, sun shining.
12	4 3/4				Overcast. Zenith distance 37° 08′, declination of the sun 19° 36′, latitude 56° 44′. [28]

		Ir	From Vaua						
VC 11/4	R	DK	DL	DiK	DLo	Lat.	DGM	R	Long.
By Observation	NE/N6°12′E	53.5	N 41′	E 32.8	62'	56° 44′	429	E/N3°30′E	49° 19′

[28] Khitrov's journal gives latitude by observation 56° 51'.

Н	K	W	С	L	
1	5	Е	N½E		Topsail wind, cloudy, sunshiny; carrying all sails except main-staysail.
2	4 3/4				
3	4 1/2				
4	4 3/4				Furled spritsail.
5	5 1/4				
6	5 1/4				Reef-topsail wind.
7	5 3/4				Cloudy.
8	4 ½				Took two reefs in topsails.
9	4 1/4				
10	4 1/4	E/N		1/2	Strong reef-topsail wind.
11	4 ½			1/2	Sounded in 90 fathoms, no bottom.
12	4			1/2	
1	3	ENE	N	1	
2	2 3/4	NE/E	N½W	1	Topsail wind.
3	3		N/W	1	
4	3 1/4		N½W	1	Let out two reefs in topsails.
5	3 ½		N	1	
6	3 ½		N	1	
7	3		N1/4W	1	
8	4		N¹/4W	1	Reef-topsail wind.
9	3 ½		N/W	1 ½	Cloudy, sunshiny.
10	3 ½			1 ½	Took two reefs in topsails.
11	3 1/4			1 ½	
12	2 3/4			1 ½	Drizzly, sunshiny. Took observation: zenith distance 38° 49′, declination of the sun 19° 23′, latitude 58° 12′. No correction made. [29]

			In 24 h		From Vaua				
VC 1½	R	DK	DL	DiK	DLo	Lat.	DGM	R	Long.
By Observation	N/E0°18′N	91.6	N 90'	E 17.4	32.4′	58° 14′	429¾	E/N0°31′E	49° 51′

Khitrov's journal gives latitude by observation 58° 17′.

♀ July 17, 1741. After Midday

Н	K	W	С	L	
1	3	NE	NNW	1	At 12:30 we sighted high snow-covered mountains and among them a high volcano N by W. <sup>[30]</sup> Topsail wind, clear with passing clouds; carrying topsails, staysails, foresail, and mainsail; sounded in 190 fathoms, no bottom.
2	4 1/4	NE/N	NW/N	1	
3	3			1	Let out three reefs in topsails.
4	2 ½	N/E	NW/W	1	Topgallantsail wind.
5	2			1	Cloudy.
6	1 1/4	N	WNW	1	Light wind.
7	1 ½	N/W	W/N	1	8 o'clock took amplitude of sun W15°00'N, true bearin 39° 30', variation of compass 24° 30', or 2 rhumbs E. A point of the sighted shore which we named St. Aphinogena <sup>[31]</sup> bore N by E about 10 German miles; the mountains on it are lower than those we had sighted before. The volcano bears now N about 18 miles, and miles inshore. At this same hour of 8 we sighted anoth point of the same shore in NW, about 12 miles from us and this point we called St. Mariny. From this point inshore there is a high elevation bearing NNW½W.
8	2	NNW	W	1	
9	1	NW	NNE½E	1	
10	1			1	Sounded in 180 fathoms, no bottom.
11	3/4		NNE	1	Sounded again, no bottom. Clewed up mainsail and trysail.
12	1/2	NNW	NE	1	Sounded, no bottom.
1	1/4	No wind			Lowered topsails on caps, lowered staysails because this no wind.
2	1/4	"			
3	1/4	"			Easterly swell, forcing us NE at the rate of $1\frac{1}{2}$ knots in six hours.
4	1/4	"			
5	1/4	"			
6	1/4	"			
7	1 3/4	E/S	NNE½E	1	Topgallantsail wind, clear with passing clouds; set topsails and mainsail, hoisted topmast-staysail and jib.
8	1 3/4	Е	NNE	1	St. Mariny bears NW by W, about 10 German miles.
_	2			1	
9	_				

11	3 ½	N	Topsail wind; let out reefs in topsails.
12	2		Clear with passing clouds, air thick, impossible to get a bearing because the shore is hidden by heavy clouds. In marking the above-mentioned points on the chart we took into consideration the variation of the compass as 13/4 rhumb easterly. [33]

		It	1 24 hc	From Vaua					
VC 1¾	R	DK	DL	DiK	DLo	Lat.	DGM	R	Long.
By Dead Reckoning	N/W0°08′N	30	N 29'	W 5.7	10.9′	58° 43′	426¾	E/N0°33′N	49° 40′

- [30] Mt. St. Elias. (Identifications in this and the next chapter by E. P. B.)
- [31] The bluffs just west of the entrance of Yakutat Bay.
- By the calendar St. Aphinogena day is July 16, and St. Mariny day is July 17. St. Mariny Point is Cape Suckling of today.
- [33] Khitrov's journal: "Took observation of setting sun, W15°N, latitude 58° 30'; true bearing 39° 30'; variation of compass 24° 30'."

#### ħ July 18, 1741. After Midday

# <u>Key</u>

Н	K	W	С	L	
1	1/2	N/E	NW/W <sup>1</sup> / <sub>2</sub> W	2	Light wind, cloudy; carrying topsails, foresail, jib, and topmast-staysail.
2	1/2			2	
3	1 ½			1	Heavy clouds, rain.
4	1 ½			1	
5	1 1/4			1	Topgallantsail wind.
6	1 ½			1	
7	3/4	NE/N	NW½W	1	Light wind, weather as before.
8	1 ½			1	Took two reefs in topsails, set mainsail.
9	2	N/E	NW/W <sup>1</sup> / <sub>2</sub> W	1	
10	1 1/4	N	WNW	1	Rain.
11	1			1	
12	1 1/4			1	Sounded in 190 fathoms, no bottom. Lost sight of land owing to fog and rain.
1	1/2			1	
2	1/2			1	Light and variable winds.
3	1	NNE	Е	1	
4	1 ½		NW	1	Tacked to starboard.
5	1 3/4			1	Let out all reefs in topsails.
6	1 ½			1	Topgallantsail wind, cloudy, rainy.
7	1 ½			1	Thick fog.
8	2 3/4	N/E	NW/W	1/2	
9	2 1/4			1/2	
10	2 ½	N	WNW	1/2	Passed a piece of driftwood 3½ fathoms long which we identified as pine.
11	1 3/4			1/2	
12	3 1/4	N/E	NW <sup>1</sup> / <sub>2</sub> W	1/2	Topsail wind, fog, rain. Though the land is not far away, yet because of the heavy fog and rain we could not see it.

		]	In 24 ho	From Vaua					
VC 2	R	DK	DL	DiK	DLo	Lat.	DGM	R	Long.
By Dead Reckoning	NW0°45N	32.8	N 23.5'	W 22.9	43′	59° 06′	419¾	E/N1°35′N	48° 47′

Н	]	K	W	C	Ι		
1	3	3/4	NNE	NW	1		Reef-topsail wind, drizzly, rainy.
2	1	1/4	NE/N	NW/N	7		Took two reefs in topsails.
3	1		SW/S	N			Fog.
4	3	3/4					Let out reef in topsails, hauled down staysails, clewed up mainsail and trysail.
5	4						
6	3	1/2	NW/N	SW/S			Tacked to port, hoisted jib and staysail.
7	3	1/2					Fog; sounded in 190 fathoms, no bottom.
8	3	1/2	SE	SSW½W		1/2	Sighted a small projection of land SW by W; <sup>[34]</sup> near it another point, seemingly on the mainland, SW by W½W, <sup>[35]</sup> a second point W; a third point NW by W½W, about 3 or 4 German miles from us.
9	2	3/4	E/S	S/E½E			Took two reefs in topsails, hauled down jib and staysails.
10	2	1/4			2		
11	2				2		Sounded and got 55 fathoms, bottom soft bluish clay.
12	2			NE/N	1	1/2	Tacked to starboard.
1	3	1/2		NNE½E	1		Set mainsail, let out a reef in topsails, hauled up jib and staysails.
2	2	1/2			1		
3	2			SE½E	1		
4	2	3/4		S/E			Tacked to port, let out two reefs in topsails; depth 60 fathoms. The projection of land is now W½S, and the point of land near it is W about 6 German miles.
5	3			SW/S			
6	3	1/2					Topsail wind, cloudy, sunshiny.
7	3		Е	SW			Let out three reefs in main-topsail, clewed up mainsail.
8	3	3/4		WSW			
9	3	1/2		WNW			Rainy and sunshiny. The projection bears N by W½W about 2½ German miles.
10	4	3/4	NE/E	NW/W			Took three reefs in main-topsail and two in fore-topsail; depth 60 fathoms.
11	4						
12	3	1/4					Reef-topsail wind. Projection is now E½S; the point near it is E and is named by the Captain Commander Bering Cape St. Elias; of the two other points, one bears N by E½E and the other NE by N. They are about 7 German miles, or a little farther.

		In	From Vaua						
VC 2	R	DK	DL	DiK	DLo	Lat.	DGM	R	Long.
By Dead Reckoning	WNW2°20′N	28	N 11.8′	W 25.5	48′	59° 18′	4171/4	E/N2°12′N	48° 09′

- [34] Pinnacle Rock off Cape St. Elias.
- [35] Cape St. Elias.

C July 20, 1741. After Midday

Н	]	K	W	С	L	
1	3		ENE	N	1/2	Topsail wind, cloudy, rainy.
2	2	3/4		SE½E	1	
3	2	1/4			1	Let out third reef in main-topsail and second in fore-topsail.
4	3			N½W	1/2	
5	4	1/2				Reef-topsail wind.
6	3	1/2			1/2	Cloudy.
7	3	1/2	E/N	SE/S	1/2	
8	4	1/2	NE/E	SE/E	1/2	Took second reef in fore-topsail and second and thir in main-topsail.
9	2			N/W <sup>1</sup> / <sub>2</sub> W		
10	2		NE	NNW½W	1/2	Topgallantsail wind, weather as before.
11	3	1/2	NE/N	E/S	1	Hauled up topmast-staysail.
12	1	1/2		NW/N	1/2	
1	1	1/2	NE	NNW	1/2	Light wind, cloudy.
2	1	1/2		ESE	1/2	
3	2	1/2				Let out two reefs in topsails.
4	1	3/4			1/2	
5	2		NE/N	E/S		Lowered the longboat and the yawl into the water.
6	1	1/2		At anchor		On our track we got 30, 26, 22 fathoms, bottom soft bluish clay. Came near the shore and dropped small bower anchor in 22 fathoms about ½ mile from land payed out ¾ of a cable. Khitrov, with the assistant navigator and several members of the crew, was sen ashore. The point of land near us bears S½W, ½ mil second point NNE½E 1 mile; the island in the midd of the bay bears N ¾ of a mile. [36]
7						
8						Khitrov and I were sent to the island bearing N <sup>3</sup> / <sub>4</sub> of mile, to survey the channel; for from where we were seemed as if there was a bay which would offer safe shelter in case of need.
9						During the day we came about every two or three hours in order to get closer to shore.
10			E/N			Sent the yawl ashore for water.
11						The yawl returned with water, and the crew reported having come across a fireplace, human tracks, and a fox on the run. Adjunct Steller brought various

12	1	I	Ī	I I	Topgallantsail wind, clear with passing clouds. Took
12					
					observation: zenith distance 41° 01′, declination of the
					sun 18° 26′, latitude 59° 27′, which we corrected on
					the 22nd.
					22

			In 2	4 hours	From Vaua				
VC 2	R	DK	DL	DiK	DGM	R	Long.		
By Observation	NE/E	16	N 8.9′	E 13.3	26′	59° 27′	4161/4	E/N2°24′N	48° 35′

Khitrov's journal: "At six o'clock we came within ½ mile of the island and dropped the small bower anchor in 22 fathoms of water. . . We called that island St. Elias. . . The Captain Commander sent me in the longboat to examine the strait and to find an anchorage among the islands seen by us in the N." July 20 is St. Elias day. "The island in the middle of the bay [which] bears N ¾ of a mile" is Wingham Island.

H	K	W	С	L	
1		E/N			Topsail wind, clear with passing clouds.
2					
3					
4					The men who returned on the small yawl announced the finding of an underground hut, something like a cellar, but no people. In this hut they discovered dried fish, bows, and arrows. The Captain Commander ordered the boatswain to take to that hut a number of government things: 16½ arshins <sup>[37]</sup> of green material, 2 knives, Chinese tobacco, and pipes. <sup>[38]</sup>
5					
6					
7					
8					
9					Khitrov returned and reported that he sounded on the way over to the island and got 20, 18, 15, 10, 8 fathoms; in the very narrowest place 3, 3½, and 4 fathoms; and from 4 to 4½ fathoms near the island; bottom sandy and in spots clayey. The island is sheltered from many winds. On the island was discovered a summer hut made of boards, and out of it was taken a wooden basket, a shovel, and a small copper-stained stone. [39] This island extends NW-SE. It measures 1 mile in length and ½ mile across.
10					
11					Clear with passing clouds.
12					Stars out.
1					
2					Topgallantsail wind.
3					Cloudy.
4					Took on board 35 barrels fresh water, have 70 barrels.
5		N/E			
6					Sunshine.
7	1 ½		W½N		Weighed anchor, set topsails and foresail, set jib and topmast- staysails.
8	3				
9	3 1/4				Took longboat and yawl aboard.
10	2				Hauled down staysails and jib.
11	2 ½	ENE	WSW		
12	3 ½	E/N			Topsail wind, clear with pasting clouds. Cape St. Elias bears

				SE½E, about 4 miles; of the two points sighted one, which I call $A^{[40]}$ bears WNW½W; and the second, which is marked B, [41] bears WSW. Between them is an island and near them a bay.
--	--	--	--	--

		In	24 hou		From Vaua				
VC 2	R	DK	DL	DiK	DLo	Lat.	DGM	R	Long.
By Dead Reckoning	WNW4°54′W	15	N 4.6′	W 14.5	28′	59° 31′	412½	E/N2°40′N	48° 07′

{p. 98}

- [37] An arshin is equal to 38 inches.
- In 1790, when the Billings expedition visited this island one of the old natives said that "he remembered that when he was a boy a ship had been close into the bay on the west side of the island and had sent a boat on shore; but on its approaching land the natives all ran away. When the ship sailed, they returned to their hut and found in their subterraneous storeroom some glass beads, leaves (tobacco), an iron kettle, and something else" (Martin Sauer: An Account of a Geographical and Astronomical Expedition to the Northern Parts of Russia . . . by Commodore Joseph Billings, London, 1802, p. 194.)

Bering's coming must have made quite a stir among the natives of Alaska. The inhabitants of one of the islands in Prince William Sound told Sarychev (one of Billings' officers) that a ship came to Kayak Island and that the people came ashore and left some knives (Sarychev: Account of a Voyage of Discovery, London, 1807, Vol. 2, p. 25).

Khitrov's journal: "I came aboard from shore in the longboat and reported to the Captain Commander that the channel to the island has a depth of 3, 3½, and 4 fathoms, that the bottom is sandy and in places slimy, and that it is sheltered from many winds. I reported also that I found on that island a hut made of hewn boards, the floor of the hut being also of boards. In place of an oven it had a kind of fireplace. From this hut I brought along to show Captain Commander Bering a wooden basket, a shovel, a small stone which had copper stains on it, and one common round stone with a hole. All of these things I gave to the Captain Commander. During the whole time that we remained at anchor we took in 35 barrels of water. At seven in the morning we weighed anchor, set the topsails, foresail, mainsail, jib, and staysails, took on board the small and large boats, and sailed away... That which happened to me on that island is noted down in the report which I made on the island of St. Elias."

- [40] A point on the mainland.
- [41] Cape Hinchinbrook.

#### July 21, 1741.

#### REPORT ON ST. ELIAS [KAYAK] ISLAND<sup>[42]</sup>

The island of St. Elias lies NE and SW. It is about 3½ miles from the mainland to the bay. It is about 3<sup>1</sup>/<sub>4</sub> German miles long and not more than 3<sup>1</sup>/<sub>2</sub> versts across. According to my calculation it is in latitude 59° 39' [or 49'—not clear] and 48° 42' of longitude from Vaua on the course E by N¼N, distant 416½ miles from the northerly point. This island stands out alone in the sea like a stone column; extending from it a submerged reef of rocks may be seen in low water. From its northerly point about ¼ of a mile there lie, in the bay between the island and the mainland, other islands which offer shelter from winds. To one of these islands the Captain Commander sent me with several men in the longboat to examine the strait and to find a good anchorage. In going there between N and E, the depth of the channel was 25, 22, 18, 10, 7, 6, 4, and 3\\( \frac{1}{2}\) fathoms where it is possible to anchor; and in going to it one should keep in the middle between St. Elias and the island and watch out for the projecting cape of the island, because running out from the middle of the island of St. Elias and this island are submerged reefs. On this island there are many trees, namely, fir, larch, cedar, and other kinds, but little of it is good for shipbuilding because we had occasion to look for a piece of timber for the topsail yards but did not find it. We came across (on the island) a hut which was made of hewn boards; the floor was also made of these boards. In place of an oven there was in one corner of the hut a fireplace. Near the hut was found a wooden basket in which were shell fish, which showed that the inhabitants here used them for food. We did not see any people, but it was quite evident that they had been here shortly before our arrival. I brought from this island, in order to show our Captain Commander, one basket, a shovel, a small stone with copper stains on it. It was not possible to tell whether there was or was not suitable timber for shipbuilding on the mainland, which land is two miles from this island. The mainland has high snow-covered mountains and volcanoes, and, from this as well as from the fact that the material for the hut and floor was of good wide boards, we may assume that there may be good timber there.

On St. Elias Island there is also plenty of wood. On that island there was discovered an earthen hut containing dried fish which were cured this summer. On the beach were seen human tracks in the sand, a fireplace, and running foxes. From all this it may be reasoned that the natives, on seeing us, ran away and hid or that they have their habitations on the mainland and come to the island in summer to catch fish and other sea animals. The Captain Commander decided to send to that hut, in order to please the people, several of the things which we had to give as presents: namely, 16½ arshins of green material, 2 iron knives, 20 Chinese strings of beads, 2 iron pipes for smoking Chinese tobacco, called "shar." All these things were left there. The attached sketch map gives the position of the bay and the islands and their relation to the mainland.

<sup>[&</sup>lt;u>42</u>]

From Khitrov's journal. Khitrov's sketch map, mentioned in the last sentence of this report, was published by Sokolov in *Zapiski Hydrogr. Depart.*, Vol. 9, St. Petersburg, 1851, and reproduced by Lauridsen in his "Vitus Bering," Chicago, 1889. In style of execution it resembles his hitherto unpublished map of the Shumagin Islands, our Fig. 11.

## § July 22, 1741. After Midday

Н	K		W	С	I		
1	3		E/N	WSW			Topsail wind, clear with passing clouds; carrying topsails and foresail.
2	2	3/4		SW/W <sup>1</sup> / <sub>2</sub> W			
3	3	1/4					Reef-topsail wind.
4	4						
5	4						
6	4			SW/W			Point A <sup>[43]</sup> bears N½E, about 4 miles, point B <sup>[44]</sup> bears W about 4½ miles.
7	3	1/2					Took a reef in topsails.
8	3	3/4	ENE	SW½S			Sighted a point of land opposite us SW <sup>1</sup> / <sub>2</sub> S <sup>[45]</sup> about 6 German miles; we see also a small bay <sup>[46]</sup> the middle of which is W <sup>1</sup> / <sub>2</sub> N about 5 German miles. <sup>[47]</sup>
9	4	1/2					Took second reef in topsails.
10	3	1/2					
11	3	1/2					Took third reef in topsails and furled.
12	2			SE	2	1/2	Set trysail and main-staysail.
1	1	1/2	NE/E	SE/E	2	1/2	Undersail wind, drizzly.
2	2				2	1/2	Sounded and got 40 fathoms, bottom sandy and rocky.
3	2	1/2	NE	ESE	2	1/2	
4	2				2	1/2	Stormy, squally, rainy. The strait which we had seen at 8 o'clock is now NW by W; one of the points of the bay NW½W, and the other NW by W½W, about 6 German miles or less. <sup>[48]</sup>
5	1	1/2	NE/E	SE/E	3		Took a reef in trysail and clewed it up.
6	1	3/4			3		
7	2		ENE	SE	3		
8	2				3		Set the trysail.
9	1	3/4		SE½S	2	1/2	Strong undersail wind, drizzly, rainy.
10	1	3/4			2	1/2	Wind going down.
11	1	3/4			2	1/2	
12	1	3/4			2	1/2	Sounded in 45 fathoms, bottom sand and small rocks.

		]	In 24 ho		From Vaua				
VC 2	R	DK	DL	DiK	DLo	Lat.	DGM	R	Long.
By Dead Reckoning	SW0°44′S	49.5	S 34.6′	W 35.5	68′	58° 57′	403	E/N1°44′N	46° 59′

- [43] Some point on the mainland. See log of July 21, last hour.
- [44] Cape Hinchinbrook. See log of July 21, last hour.
- [45] SE point of Montague Island.
- [46] The strait between Cape Hinchinbrook and Montague Island.
- [47] Khitrov's journal: "Point E [easterly point] bears SW½S, 6½ [miles]; the strait W½N."
- [48] Khitrov's journal: "The strait bears NW/W, Point D NW½W, 6 miles."

Н	K	W	С	L	
1	2 3/4	ENE	SE½S	2 ½	Undersail wind, drizzly; set topsail reefs; depth 50 and 60 fathoms, sandy bottom.
2	2			2 ½	
3	2	E/N	SE/S	2 ½	
4	2			2 ½	
5	1 3/4			2 ½	Topsail wind, heavy swell.
6	1 ½			2 ½	
7	1 3/4	Е	S/E½E	2 ½	
8	2			2 ½	Let out reef in trysail.
9	2			2 ½	Hauled up staysails.
10	2 1/4			2 ½	
11	2 ½			2 ½	Hauled down staysails, furled fore-topsail.
12	2 1/4			2 ½	
1	2 ½			2 ½	
2	3			2 ½	Set the fore-topsail reefed, hauled up fore-topmast-staysail.
3	2	E/N	SSE½E	2	Topsail wind.
4	2			2	Drizzly, rainy.
5	2 1/4			2	
6	2 1/4			2	Hauled down fore-topmast-staysail.
7	2 ½			2	
8	2 ½			2	
9	2 ½			2	Reef-topsail wind.
10	2 3/4			2	Drizzly, rainy.
11	3 1/4			2	Hauled up fore-topmast-staysail.
12	3			2	

		Iı	1 24 hou		From Vaua				
VC 2	R	DK	DL	DiK	DLo	Lat.	DGM	R	Long.
By Dead Reckoning	SSW0°35′S	54.6	S 50.7'	W 20.4	39′	58° 06′	400	E/N0°02'N	46° 20′

Н	K	W	С	L	
1	2	Е	SSE	2 ½	Reef-topsail wind, sky overcast, rain; carrying the fore and main-topsail reefed, trysail, and fore-topmast-staysail.
2	2			2 ½	
3	2			2 ½	
4	1 ½			2 ½	Light wind, easterly swell.
5	1 ½			2 ½	
6	1 ½			2 ½	
7	2 ½	E/S	S/E	2 ½	
8	1 3/4			2 ½	
9	3	Е	S/E½E	2	Strong wind and rain.
10	3	E/N	SSE½E	2	
11	3	NE/E	SE½E	2	
12	3			2	
1	2			2	Furled topsails.
2	1 1/4		SE	3	
3	1 1/4			3	
4	1 ½			3	Heaved the lead all night without finding bottom.
5	1 ½			3	Topsail wind, swell.
6	2			3	
7	2 1/4	E/N	SE/S	3	
8	1 3/4			3	Reef-topsail wind.
9	1 ½	ENE	SSE½E	3	Gloomy.
10	1 ½			3	Topsail wind.
11	1 ½			3	Easterly swell.
12	1 1/2			3	Furled foresail and hove to under the main-staysail and trysail on account of the drizzly weather and wind. It had been our purpose to sail between N and W to observe more carefully the coast, but the fog prevented us from doing so. The land we saw [on the 22nd?] bears by true compass N by E, distant 27 German miles.

	-	I	n 24 hou	·	From Vaua				
VC 2	R	DK	DL	DiK	DLo	Lat.	DGM	R	Long.
By Dead Reckoning	SSW3°01′S	45	S 42.3'	W 15	28′	57° 24′	397¾	E/N1°29′E	45° 59′

Н	K	W	С	L	
1	1 1/4	ENE	SE/S <sup>1</sup> / <sub>4</sub> E	5	Undersail wind, drizzly. We are hove to under mainstaysail and trysail; set the mainsail reefed.
2	1 1/4			5	
3	1 1/4			5	
4	1 1/4			5	Coming up to SE½E, falling off to SSE.
5	1 1/4			5	
6	1 1/4			5	
7	1 1/4			5	
8	1 1/4			5	
9	1			5	Wind going down, weather as before.
10	1			5	
11	1			5	
12	1			5	At times the stars are out.
1	1			5	
2	3/4			5	From noon until 4 A.M. the course was held between coming up to and falling off to.
3	3/4			5	
4	1/2	Е		5	Captain Commander had a consultation with his officers, and it was agreed, while the misty weather prevailed, to sail SW by compass, which would take us towards Kamchatka; but when the weather cleared and the wind turned fair to sail N and W in order to observe the American coast. [49]
5	2 1/4		SW		Furled mainsail, took two reefs in main-topsail and hauled up, set the foresail and let out a reef in it, hoisted the yards in place, clewed up trysail.
6	2 ½				
7	2 3/4	SE	WSW		Set fore-topsail with three reefs.
8	3 ½				Topsail wind, clear with passing clouds.
9	5 ½	SE/S	SW		Gloomy; set the main-staysail.
10	5				Strong reef-topsail wind; furled fore-topsail.
11	1 ½	SSE		1 ½	Took three reefs in main-topsail, furled reefed foresail.
12	2			1 ½	Undersail wind, drizzly, wet.

		In	24 hour		From Vaua				
VC 2	R	DK	DGM	R	Long.				
By Dead Reckoning	SW/W5°31W	39.9	S 18.9′	W 35.2	65′	57° 01′	389½	E/N1°59′E	44° 47′

[<u>49</u>]

Khitrov's journal: "Got under way again. With the Captain Commander it was agreed while this gloomy weather lasted to hold the course SW in order to keep off the land about which we knew nothing, but in clear weather to hold a W by N course in order to see the mainland."

Н	K	W	С	L	
1	2 1/	sE/S	SW	2	Undersail wind, cloudy, wet.
2	2 1/	1		2	Carrying main-staysail, trysail, and the foresail reefed.
3	2			2	
4	1 ½	2		2 ½	Light wind, heavy SE swell.
5	1 ½	2		2 ½	
6	1 ½	1		2 ½	
7	1 ½	1		2 ½	
8	1 ½	SE		2 ½	Drizzly, wet.
9	1 3/	1		2 ½	Undersail wind, weather as before.
10	1 3/	1		2 ½	
11	1 1/	1		2 ½	Reef-topsail wind.
12	1 3/	1		2 ½	
1	1 ½	E	SSE	2	Depth 40 fathoms, pebbly bottom. Hauled up topsails and let out the reefs, set mainsail, let out a reef in foresail, went on the starboard tack; depth 35 fathoms.
2	1 3/	1		2	
3	2		NNE	2	
4	2 1/	2	SSE	2	Tacked to port; depth 40 fathoms; took second reef in topsails; depth 40, 45, 50 fathoms, bottom gravelly; took third reef in topsails. Sighted high land NE by N <sup>[50]</sup> about 4 miles or more, but soon lost sight of it owing to the mist.
5	2 1/2	E/N	SE/S	1 ½	
6	3 3/	ENE	SE½S	1 ½	
7	4 3/	1		1 ½	
8	5		SE	1 ½	
9	4 ½	2	SE/S	1 ½	Strong reef-topsail wind.
10	4 ½	1		1 ½	
11	4	Е	SSE	1 ½	Strong topsail wind.
12	3 1/	2		1 ½	Gloomy.

		In	24 ho	From Vaua					
VC 2	R	DK	DL	DGM	R	Long.			
By Dead Reckoning	SW/S4°29'S	41	S 34'	W 24	53′	56° 31′	383½	E/N3°07′E	44° 12′

[<u>50</u>]

Black Point, the southern extremity of Sitkalidak Island. Khitrov's journal: "Sighted land NE by N, about 8 miles away."

## C July 27, 1741. After Midday

Н	K	W	С	]	L	
1	3	E/S	S½E	1	1/2	Reef-topsail wind, cloudy, wet; let out a reef in topsails.
2	2 3/4	SE/S	S/W	1	1/2	
3	3 ½	SE/S	SSW½W	1	1/2	Let out two reefs in topsails.
4	2 3/4		SW/S	1	1/2	Set jib and fore-topmast-staysail.
5	3 ½			1	1/2	
6	3 ½			1	1/2	Sounded and got 70 and 60 fathoms.
7	3 ½			1	1/2	
8	3 ½			1	1/2	Topsail wind, cloudy.
9	3 3/4			1	1/2	Took two reefs in topsails. <sup>[51]</sup>
10	2 ½	SE	SSW	2		Depth 40, 35, 40, 45 fathoms, gravelly bottom; hauled down staysail, took three reefs in topsails.
11	2 1/4			2		
12	2	ESE	S	2		Heaved lead, no bottom.
1	2		S½W	2		
2	3 ½			2		Hauled up fore-topsail; depth 40 fathoms; furled fore-topsail; undersail wind; lowered foretop-staysail, furled main-topsail.
3	3 ½	SE/E	S/W	2		
4	2 3/4	ESE	S½W	3		
5	2 ½	SE	SSW	3		
6	2 1/4			3		Set main-topsail; reef-topsail wind, clear with passing clouds.
7	2	SE/S	SW/S	2	1/2	
8	2 ½			2	1/2	Looked from crosstrees in all directions for land but saw none. In clear weather land might be seen about 5 or 10 German miles from us. The lead line is all we have to go on.
9	2			2	1/2	Sounded and got 50 fathoms, bottom of sand and small rocks; set fore-topsail.
10	3 ½			2		
11	3 ½			2		Let out two reefs in topsails.
12	3			2		Reef-topsail wind and a head swell, drizzly, rainy.

		In	24 ho		From Vaua				
VC 2	R	DK	DL	DGM	R	Long.			
By Dead Reckoning	WSW5°05′W	67	S 20'	W 63.8	114.7′	114.7' 56° 11'		E/N33°07′E	42° 17′

[51] Khitrov's journal: "Sounded, but no bottom. We are in danger of running on sand banks and therefore cannot keep close to land, hence have kept off a few points."

Н	K	W	С		L	
1	2 ½	S/E	E/S	1	1/2	Strong reef-topsail wind, drizzly; tacked to starboard.
2	2 ½			1	1/2	Carrying reefed topsails, reefed foresail, trysail, and main-topmast-staysail.
3	2 3/4			1	1/2	
4	3		E½S	1	1/2	
5	3 ½			1	1/2	
6	3 1/4			1	1/2	
7	3 1/4		E/S	1	1/2	Wind freshening, drizzly, wet.
8	3 1/4			1	1/2	
9	3 ½			1	1/2	Took three reefs in topsails, hauled down maintopmast-stay sail.
10	3 ½			1	1/2	SE swell.
11	3 ½	S	ESE½E	1	1/2	
12	3 1/4	S/E	E/S	1	1/2	Sounded in 90 fathoms, no bottom.
1	2 3/4			1	1/2	
2	3			1	1/2	
3	3 ½			1	1/2	Sounded again with the same result.
4	4 ½			1	1/2	Tacked to port, let out a reef in main-topsail.
5	2 3/4		SW/W	1	1/2	
6	2 1/4			1	1/2	Let out one reef in main-topsail and two in fore-topsail.
7	2 3/4			1	1/2	
8	2 3/4			1	1/2	Topsail wind; hauled up staysails.
9	3		SW/W <sup>1</sup> / <sub>2</sub> W	1	1/2	Reef-topsail wind, drizzly, wet.
10	3 ½	S	WSW	1	1/2	
11	2 ½		ESE½E	1	1/2	Tacked to starboard, took two reefs in main-topsail; southerly swell.
12	2 3/4	S/E	E/S	1	1/2	

			In 24 ho			From Vaua			
VC 2	R	DK	DGM	R	Long.				
By Dead Reckoning	ESE2°39′E	38	S 12.8′	E 35.4	65′	55° 58′	3801/4	E6°57′N	43° 23′

Н	K	W	С	L	
1	3 1/4	S	ESE½E	1	Topsail wind, clear with passing clouds; let out two reefs in topsails.
2	3 3/4			1	
3	3 ½			1	S swell.
4	3			1	Drizzly.
5	2 3/4			1	
6	2 3/4	S/E	E/S	1	
7	2 ½			1	Wind and weather as before, wet.
8	2 1/4			1	
9	2			1	Took two reefs in topsails.
10	1 3/4			1	
11	1 3/4			1	Sounded in 90 fathoms, no bottom.
12	1 3/4			1	Sounded a second time, no bottom.
1	1 3/4		E½S	1	Let out two reefs in main-topsail.
2	1 3/4			1	Set the jib.
3	1 ½			1	
4	1 1/2			1	Topgallantsail wind, let out third reef in main-topsail.
5	1	SE/S	E/N	1	At 4:30 we came about on the port tack.
	1	SE	SSW		
6	2			1	
7	2 ½			1	Topsail wind, drizzly.
8	2 ½			1	Took a reef in main-topsail.
9	4	SE/E	S/W1/2W	1	Reef-topsail wind, weather the same.
10	4 1/4			1	Took another reef in fore-topsail, hauled down jib.
11	5			1	Took another reef in main-topsail.
12	5 ½		_	1	Strong reef-topsail wind, drizzly.

		I	n 24 hc		From Vaua				
VC 1½	R	DK	DL	DGM	R	Long.			
By Dead Reckoning	SSE7°02′E	34.5	S 30'	E 17	30′	55° 28′	387½	E5°42′N	43° 53′

Н	K	W	С	Ι	_	
1	3 3/4	E/S	S/W		1/2	Strong reef-topsail wind, rain; hauled down staysails, took three reefs in fore-topsail, furled fore-topsail.
2	4				1/2	
3	5		S		1/2	Undersail wind; took three reefs in main-topsail, furled main-topsail and foresail.
4	3				1/2	
5	1 1/4		SSE	5	1/2	Hove to under main-staysail and trysail on account of the gale. Coming up to SE by S, falling off to S by E.
6	1 1/4			5	1/2	
7	1 1/4	SE/E	S/W	3		Strong reef-topsail wind; set foresail and mainsail.
8	1 ½		S/W1/2W	3		
9	1 ½			3		Hauled up the main-topsail reefed and main-topmast-staysail.
10	2 ½			2		
11	3	SE	SSW	2		Set the fore-topsail.
12	2 3/4		SSW½W	2		
1	2	SE/S	SW/S	2		Topsail wind, drizzly, wet.
2	1 3/4			2		
3	2			2		Heaved the lead all night, no bottom.
4	2 ½			1	1/2	
5	2 1/4			1	1/2	Let out a reef in topsails.
6	3		SW½S	1	1/2	Let out two reefs in topsails.
7	3 ½			1	1/2	Reef-topsail wind, drizzly, rain.
8	3 3/4			1	1/2	
9	2 3/4		SW/S	1	1/2	Took two reefs in topsails.
10	3			1	1/2	
11	2 ½			1	1/2	
12	3		SW½S	1	1/2	Tacked to starboard, let out a second reef in fore-topsail.

		In	24 hou	ırs			From Vaua			
VC 1½	R	R DK DL DiK DLo Lat.						R	Long.	
By Dead Reckoning	SW/W2°47′W	58	S 31'	W 50	90′	54° 57′	3751/4	E4°42′N	42° 23′	

Н	K	W	С	L	
1	2 ½	S	ESE	1 1/4	Topsail wind, clear.
2	3			1 1/4	
3	3 1/2	:		1 1/4	
4	3 1/2	:		1 1/4	Wind as before, overcast.
5	3			1 1/4	
6	3			1 1/4	Chilly, damp.
7	2 3/2	1		1 1/4	
8	2 3/2			1 1/4	Took an observation: amplitude of setting sun W7°0′N, true bearing 27° 30′, variation of compass 20° 30′, which is accepted as 1¾ rhumb.
9	2 1/2	:		1 ½	Reefed fore-topsail and trysail.
10	2 ½	:	ESE½E	1 ½	Hauled down staysails.
11	2 3/2			1 ½	Stars out.
12	2 ½	2	ESE	1 ½	
1	3			1 ½	
2	2 3/2			1 ½	Topsail wind; set the staysails.
3	2 ½	:	ESE½E	1 ½	
4	2 ½		ESE	1 ½	Drizzly.
5	2 ½	ļ.	ESE½E	1 ½	
6	2	S/I	E	1 ½	Let out a reef in topsails.
7	2 ½	:		1 ½	
8	2 ½	2		1 ½	At the end of the hour tacked to port.
9	1 3/2	S	WSW	2	Let out two reefs in main-topsail, set jib.
10	1 3/2	Ļ		2	
11	2 ½	s S/V	W/S	2	Clear with passing clouds; let out third reef in maintopsail.
12	2 3/2	i l		2	Topsail wind. Took an observation: zenith distance 39° 23′, declination of the sun 15° 26′, latitude 54° 49′. [52]

			In 24		From Vaua	a			
VC 13/4	R	DK	DL	DiK	DLo	Lat.	DGM	R	Long.
By Observation	E/S0°02'S	41	S 8′	E 40.3	70.5′	54° 49′	385½	E4°16′N	43° 33′

 $[\underline{52}]$  Khitrov's journal gives latitude by observation 54 $^{\circ}$  46'.

#### ħ August 1, 1741. After Midday

## <u>Key</u>

Н	K	W	С	L	
1	3	SE	W¹/4N		Topsail wind, clear with passing clouds; carrying all sails; the fore-topsail has one reef.
2	3				
3	3				Lowered two cannons with their carriages into the hold.
4	2				
5	1 ½				Topgallantsail wind, weather as before.
6	1 1/4				
7	1 1/4				Light wind, clear with passing clouds.
8	1 1/4				Took two reefs in main-topsail.
9	1 1/4		W		Hauled down jib and topmast-staysail.
10	1/2				Light wind, thick mist on the horizon.
11	1/4				
12					Calm, stars out.
1					Clewed up trysail.
2	1	ENE	W1/4N		Light wind, cloudy.
3	1 1/4				
4	1 3/4		WNW		Topgallantsail wind; let out two reefs in topsails.
5	2 3/4	NE			Set the trysail, jib, and topmast-staysail.
6	4				
7	3		NW/W <sup>1</sup> / <sub>2</sub> W		Topsail wind: let out third reef in main-topsail, hauled up spritsail.
8	5				Let out third reef in fore-topsail.
9	4 3/4				Reef-topsail wind.
10	5				Let out reefs in foresail and mainsail.
11	4 3/4				Drizzly.
12	4 1/4				Fog, damp.

		I		From Vaua					
VC 13/4	R	DK	DL	DiK	DLo	Lat.	DGM	R	Long.
By Dead Reckoning	N/W7°29W	54	N 33'	W 43	75′	55° 22′	373¾	E5°41′N	42° 18′

August 2, 1741. After Midday

Н	K	W	С	L	
				L	m '1 ' 1 1 ' 1 1 1 1 1 1 1 1 1 1 1 1 1 1
1	5 1/4	NE	NW/W <sup>1</sup> / <sub>2</sub> W		Topsail wind, clear with passing clouds; carrying all sails.
2	5				
3	4 3/4				
4	4 ½				
5	5				Furled spritsail.
6	4 ½				Hauled down staysail and jib, took two reefs in topsails.
7	3 3/4	ENE			
8	1 ½				Thick, wet fog; sounded and got 35 fathoms.
9	4 ½	E/N	SE/S	3/4	Tacked to port; depth 30, 35, 28 fathoms, sandy bottom.
10	4	ENE	SE	3/4	
11	3 1/4	E/N	SE/S	3/4	
12	2 ½			3/4	Sounded and got 30, 28 fathoms.
1	1			3/4	Light wind, fog, wet. Sighted land SE by E, but, owing to darkness and mist, it was difficult to determine whether it was an island or a part of the mainland. Tacked to starboard, furled the sails, and dropped the small bower anchor in 18 fathoms. [53] Tide was running from N to S.
2	2	Е	NNE	3/4	
3		No wind	At anchor		
4		"			
5		"			
6		"			
7		66			
8		cc			Decided it was an island, extending from E to W. It was about ¾ of a German mile in size and 1 mile from us. The W point of the island bore S½E, the E point ESE; near it is a reef about ¾ mile long. [54]
9		"			
10		"			Heavy, wet fog.
11		"			Clear with passing clouds.
12		"			Warm.

		In 2		From Vaua	,				
VC 1¾	R	DK	DGM	R	Long.				
By Dead Reckoning	NW/W4°56′W	23	N 11'	W 20	35′	55° 33′	368	E6°12′N	41° 43′

- Northern end of Chirikov Island, so named by Vancouver on April 4, 1794, in honor of the commander of the *St. Paul* (George Vancouver: A Voyage of Discovery to the North Pacific Ocean . . ., 3 vols. and atlas, London, 1798; reference in Vol. 3. p. 87). For the names given by Bering and his officers, see footnote 56, below.
- [54] Khitrov's journal: "8 o'clock in the morning. One point of the island bore S½E, 1½ miles, another point ESE, 2 miles. From the first-mentioned point there is a rocky reef to the N, 1 mile."

Н	K	W	С	]	L	
1		No				Clear with passing fog.
		wind				
2		66				
3		"				Weather as above, wet.
4		"				
5		SW				Light wind, weather as before.
6		No				
		wind				
7		66				
8	1	S/W	NNE			Topgallantsail wind, cloudy. 8:30, weighed the anchor, set topsails, foresail, and got under way, having 18, 20 fathoms of water on our track, bottom sandy and shelly.
9	2					
10	2					
11	2		N/E			Depth 20, 24, 26 fathoms, bottom as above.
12	2					
1	1/2	S	NNE			Light wind, 25, 22 fathoms, bottom of small rocks. Topgallantsail wind, cloudy. Depth 20, 21, 19, 18; bottom as before, in places shells. <sup>[55]</sup>
2	2		N/E			
3	2					
4	3	SW	NNW			
5	3 1/4		WNW	1	1/2	Fog, wet; 17 fathoms of water.
6	3 ½			1	1/2	20, 23, 25 fathoms of water, bottom of small rocks.
7	3 3/4		WNW½W		1/2	The island where we stood, and which we named Archdeacon Stephens, [56] bears now, the center of it, S about 7 German miles. From the crosstrees we could see no other land because the air was not clear. 28 and 30 fathoms.
8	3 ½				1/2	
9	3		WNW		1/2	Topsail wind, cloudy, foggy.
10	2 ½				1/2	35 and 40 fathoms, sandy bottom; carrying trysail, staysail, jib, mainsail; sounded, no bottom.
11	2 ½				1/2	
12	2 3/4				1/2	

		In		From Vaua					
VC 13/4	R	DK	DL	DiK	DLo	Lat.	DGM	R	Long.
By Dead Reckoning	N/W6°06′W	33.5	N 32'	W 10	17.8′	56° 05′	3641/4	E/N3°43′E	41° 25′

- [55] Khitrov's journal: "The going out of the tide as well as the fog and rocky bottom made our situation critical. On that account we changed our course to NNW."
- [56] Archdeacon Stephen day is August 2. This island, the modern Chirikov Island, would, according to Khitrov (see footnote 60, below), seem to have been named Tumannoi (Foggy) Island. Cf. also Waxel's report, p. 272.

## ♂ August 4, 1741. After Midday

TT	т.	ζ	W	С	L	
H				_		1:1, :10
1	1	1/2	SW	WNW	1/2	Light wind, fog.
2	2	1/4			1/2	Clear with passing fogs and clouds. Sighted a high volcano <sup>[57]</sup> in WNW½N, about 15 German miles away.
3	2	1/2	S/W	W/S	1/2	Have all sails set except spritsail.
4	3	1/4			1/2	Topgallantsail wind.
5	2	3/4	S	WSW <sup>1</sup> / <sub>2</sub> W	1/2	Let out three reefs in topsails.
6	3				1/2	
7	2	1/2		WSW	1/2	
8	2	3/4	S/W	W/S	1/2	Went on the starboard tack.
9	1	3/4		SE/E	1/2	Took reef in topsails.
10	2			SE/E½E		Hauled down jib.
11	1	1/2	S	ESE		Light wind, stars out.
12			Calm			Calm, wet, fog.
1	2		SE/S	E/N	1/2	Hauled down fore-topmast-staysail.
2	1	1/2			1/2	
3	1	1/4			1/2	Topgallantsail wind.
4	1	3/4				
5	2		SE	SSW	1/2	Came about on the port tack, set jib, let out reefs in topsails.
6	2	1/2	ESE	S	1/2	
7	2	1/2				Heavy, wet fog.
8	4		Е	S/E		Topsail wind, clear with passing clouds. Sighted two points of the shore; one bore NNW about 8 miles, the other WSW½S about 9 miles; between them was an island W½N about 4½ miles from us. About noon we sighted five islands <sup>[58]</sup> not far from the above-mentioned island. These five islands bear SSW¾W about 5 miles; the most northerly bears WSW 4 miles, and we named it Theodosius Island. [59]
9	4	3/4				
10	3	3/4		S½E		Light fog.
11	3	1/2		S/E½E		Every hour of the day we sounded but found no bottom.
12	2	1/4	E/N	SSE½E		The island Archdeacon Stephen bears E by S. <sup>[60]</sup>

		Iı	From Vaua						
VC 13/4	R	DK	DGM	R	Long.				
By Dead Reckoning	SSW6°11′W	26.7	S 23.4'	W 12.8	22.4′	55° 42′	362	E6°41′N	41° 03′

- [<u>57</u>] Mt. Chiginagak.
- [58] Semidi Islands. Named the Eudoxia Islands according to Sokolov, *Zapiski Hydrogr. Depart.*, Vol. 9, St. Petersburg, 1851, p. 388.
- [59] Khitrov's journal: "Sighted five islands; the southern one SSW3/4W 5 miles, the northern WSW1/2W 5 miles."
- [60] Khitrov's journal: "Foggy Island where we stood at anchor bore E by S."

#### ¥ August 5, 1741. After Midday

## <u>Key</u>

		_				
Н	K		W	С	L	
1	2 3	4	Е	SSE	1	Topsail wind, fog, wet, rain.
2	3 1	2			1	
3	4 1/	4			1	Took two reefs in topsails.
4	3				1	Reef-topsail wind.
5	3 1	2		S/E½E	1	Fog, rain.
6	3 1	2			1	
7	4		E/S	S/E	1	Strong reef-topsail wind.
8	4		ESE	S	1	Carrying topsails, foresail, mainsail, and staysail.
9	3 3	4			1	
10	1 3	4	SE	NE/E½E	1	10:30, tacked to starboard.
11	3 1	4			1	
12	3 1	2				
1	2 3	4			1	Topsail wind.
2	2 3	4			1	Wet fog.
3	2 3	4		SSW	1	At the end of the hour came about on port tack.
4	2 1	2			1	
5	4				1	From noon to this hour we sounded but found no bottom; let out a reef in main-topsail.
6	3		SE/E	S/W <sup>1</sup> / <sub>2</sub> W	1	Sounded and got 40 fathoms, bottom of gravel.
7	2 1	4	SE/S	E/N	2	Came about on starboard tack.
8	2 1	2			2	Heavy S swell.
9	2			ENE½E	2	Topgallantsail wind, heavy fog.
10	2				2	
11	2				2	Clear with passing fog. Since 12 o'clock we have sounded but found no bottom.
12	3		SE/S	E/N		

			In 24 ho	From Vaua					
VC 1¾	R	DK	DL	DiK	DLo	Lat.	DGM	R	Long.
By Dead Reckoning	S/E3°58′E	30½	S 29.4′	E 8	14′	55° 13′	364¾	E5°28′N	41° 17′

## 의 August 6, 1741. After Midday

## <u>Key</u>

	1	1		1	
Н	K	W	С	L	
1	2	SE/S	ENE½E		Topgallantsail wind, wet, fog.
2	2 3/4	SE	ENE		Set jib; carrying topsails and staysails, foresail, mainsail, and trysail.
3	3	ESE	S1/4W	1 ½	Came about on the port tack.
4	3			1 ½	
5	2	SE	SSW	1 ½	Sighted sea otters, whales, and sea lions.
6	1 3/4	SE/S	SW/S		Light wind.
7	1 ½	SSE	SW		
8	1 3/4	S	SW/W <sup>1</sup> / <sub>2</sub> W	2	
9	1			2 ½	Tacked to starboard.
10	1			2 ½	Light wind, heavy fog, wet.
11	1			2 ½	Stars out.
12	1			2 ½	S swell.
1	1/4		E/S	3	Heavy, wet fog.
2	1/4			3	
3	1/4			3	Clewed up mainsail, foresail, and trysail.
4	1/4		Е	3	Hauled down staysails because of lack of wind.
5	1/4			3	
6	1/4		ENE	3	Lowered topsails on the caps.
7	1/4			3	
8	1/4		NE	3	Sounded in 120 fathoms, sandy bottom.
9	1/2			3	
10	1/2			3	From 1 o'clock in the morning until noon we took into consideration, in making our calculations, the heavy swell from S to N.
11	1/2				
12	1/2				

			In 24 h	From Vaua					
VC 1¾	R	DK	DL	DiK	DLo	Lat.	DGM	R	Long.
By Dead Reckoning	SE3°49′E	2	S 1.4'	E 1.6	2'	55° 12′	366	E5°22′N	41° 19′

## ♀ August 7, 1741. After Midday

## <u>Key</u>

Н	]	K	W	С		L	
1	1	1/2	SE/S	E/N	1	1/2	Light wind, clear with passing fogs and rain.
2	1	3/4			1	1/2	
3	1	3/4	SE	ENE	1	1/2	Set the jib; carrying all sails except spritsail and main- staysail; let out three reefs in topsails.
4	2				1	1/2	
5	2	3/4			1		Topgallantsail wind, wet fog.
6	3	1/2			1		Topsail wind, took a reef in topsails.
7	4	1/2			1		
8	3				1		Hauled down jib.
9	4		SE/E	S/W <sup>1</sup> / <sub>2</sub> W	1		Tacked to port.
10	3				1		Took two reefs in topsails.
11	3				1		
12	2	1/2					
1	2	1/4	SE/S	SSW½W			Topsail wind, drizzly.
2	2	1/4					
3	2	1/2	SSE	E½S	1	1/2	Tacked to starboard.
4	2	1/2			1		Let out two reefs in topsails.
5	3		S/E	E/S	1		
6	3		S/E	ESE½E	1		Let out third reef in main-topsail, set the jib.
7	3	1/2			1		Topsail wind, drizzly.
8	3				1		Clear.
9	3				1		Heaved the lead all day but found no bottom.
10	3	1/2					
11	3						Saw a small dead whale.
12	3		S	SE/E½E	1		

		In 24 hours						From Vaua		
VC 13/4	R	DK	DL	DiK	DLo	Lat.	DGM	R	Long.	
By Dead Reckoning	ESE1°04'S	39	S 15.7'	E 36	64′	54° 55′	376	E4°37′N	42° 23′	

## ħ August 8, 1741. After Midday

# <u>Key</u>

Н	K	W	С	L	
1	4	S/W	SE/E½E	1	Topsail wind, cold, wet.
2	3		SE/E	1	Carrying all sails except sprit and main-staysail.
3	2 3/4			1	
4	3			1	
5	3 1/4			1	Topgallantsail wind, weather the same.
6	2 3/4			1	
7	2			1	
8	1 3/4			1	Took two reels in topsail.
9	1 ½			1	
10	1 ½			1	
11	2			1	
12	1 3/4				
1	2 3/4				Topsail wind.
2	2 3/4	SSW	SE½E		Let out two reefs in topsails.
3	2 ½				Heavy wet fog.
4	2 3/4	SW/S	SE/S	1	
5	2 1/4			1	
6	1 3/4			1	Topgallantsail wind, drizzly.
7	1 ½				Sunshine.
8	1 1/4	SW	SSE		
9	2	SW/S	SE/S		Sounded all day, no bottom.
10	2 3/4	SW	SSE½E	1	
11	2		SSE		Topgallantsail wind, clear with passing clouds.
12	2				Took an observation: zenith distance 41° 24′, declination of the sun 12° 57′, latitude 54° 21′. [61]

			In 24		From Vaua	ì			
VC 13/4	R	DK	DL	DGM	R	Long.			
By Observation	SE0°23′S	47.8	S 34'	E 33.5	58′	54° 21′	386¾	E3°12′N	43° 21′

[<u>61</u>]

Khitrov's journal gives latitude by observation 54° 11′.

## August 9, 1741. After Midday

## <u>Key</u>

Н	K	W	С	L	
1	1 3/4	SW/W	S3/4E	1	Light wind, clear with passing clouds; carrying all sails except spritsail and main-staysail.
2	1 3/4			1	
3	1 ½			1	
4	1 1/4			1	Fog, wet.
5	1			1	
6	1 ½			1	
7	1 ½	WSW	S½E	1	
8	1 ½	SW/W	S/E	1	Took a reef in topsails.
9	2		S/E½E	1	
10	1 3/4		S/E	1	Topgallantsail wind.
11	1 3/4			1	Fog, stars out.
12	1 ½			1	
1	1 1/4	WSW	S	1	Light wind.
2	1 1/4			1	
3	1 ½			1	
4	1 1/4	W/S	S/W	1	Let out reefs in topsails.
5	1 1/4			1	Cloudy.
6	1 1/4			1	
7	1 1/4	WSW	S½W	1	
8	3/4		S	1	
9		Calm		1	Calm, foggy.
10	1/2	SW	SSE	1	Light wind.
11	1 ½	WSW	S	1	Fog, wet.
12	2	W/S	S/W	1	Topgallantsail wind, weather as before.

			In 24 h		From Vaua				
VC 1¾	R	DK	DL	DGM	R	Long.			
By Dead Reckoning	S4°25′W	30	S 29.8′	W 2.3	3'	53° 51′	386¾	E2°04′N	43° 18′

## C August 10, 1741. After Midday

## <u>Key</u>

Н	K	W	С	L	
1	2 3/4	W/N	SSW½W		Topgallantsail wind, cloudy.
2	2		SW/S	1	Carrying topsails, staysails, foresail, and mainsail.
3	1/2				
4	1	NW/W	SW½W		Wet, foggy on the horizon.
5	1	W/N	SSW½W	1	Light wind, weather the same.
6	2 3/4		SW/S	1/2	Topgallantsail wind.
7	2			1/2	
8	2 ½			1/2	Took a reef in topsails.
9	3	WNW	SSW	1/2	Cloudy.
10	4			1/2	Topsail wind.
11	3 ½				Moon and stars out.
12	4				
1	4 1/4	W/N			Reef-topsail wind.
2	3 3/4				
3	4				
4	4 1/4				
5	3		SW/S½W		Topsail wind, cloudy.
6	2 3/4	WNW	SW	1/2	Let out reefs in topsails.
7	2				
8	1 ½				Topgallantsail wind.
9	1	NW/W	SW/W <sup>1</sup> / <sub>2</sub> W	1 1/2	
10	3/4		_	1 1/2	
11	1 1/4	W/S	S/W <sup>1</sup> / <sub>2</sub> W		Topgallantsail wind, cloudy.
12	1 3/4		S/W	1	Variation of compass 1½ rhumb easterly. <sup>[62]</sup>

			In 24 ho	From Vaua					
VC 1½	R	DK	DL	DGM	R	Long.			
By Dead	SW3°12′S	58.3	S 43.5'	W	64.6′	53° 08′	3811/4	E0°32′N	42°
Reckoning					13′				

[62] Khitrov's journal: "Captain Bering with the rest of us signed the decision we came to, an exact copy of which is here attached." (See next page.)

#### August 10, 1741

#### DECISION TO HASTEN RETURN<sup>[63]</sup>

Captain Commander Bering, Lieutenant Waxel, Fleet Master Khitrov, and Navigator Eselberg met to discuss the agreement reached by us, together with Captain Chirikov and the officers of the *St. Paul*, on May 4, 1741, in the Harbor of St. Peter and St. Paul. It was then agreed that while at sea we should keep in mind to return to the above-named port towards the end of September. Now it is August 10, which is regarded as already autumn, and according to all calculations we are not very far short of 400 German miles [from our destination]. Although, according to our former decision, we should still spend some time in examining the discovered American coast, yet we find this to be dangerous because of the violent autumn storms and continuous heavy fogs. It is not safe to approach the land, for we do not know the lay of it. There are many sand banks and islands, as may be seen from the chart which we have drawn up. We do not even know where to look for shelter. The assistant surgeon, Betge, has submitted a report in which he says that there are five men on the sick list, totally unfit for duty and that, of the others, sixteen are badly affected with scurvy and if we continue at sea until the late autumn these men too will be unfit for service.

On examining the log book we notice that up to now the winds have been easterly, and we fear lest the westerly winds may set in soon and prevent us from reaching port before the late autumn. We summoned before us Ensign Lagunov and all petty officers, namely, Assistant Navigator Yushin, Assistant Skipper Khotyaintsov, Assistant Constable Roselius, Boatswain Nils Jansen, Boatswain's Mate Alexei Ivanov and read to them our arguments just mentioned. They agreed with them; also in the idea that we should steer for the Harbor of St. Peter and St. Paul along the 53rd parallel of latitude, or as near to it as the winds will permit, because the last we saw of the American coast was on the 55th parallel and by going to the 53rd we may learn if the coast extends that far.

BERING Lieutenant Waxel Fleet Master Sofron Khitrov Navigator Andreyan Eselberg

[<u>63</u>]

Khitrov's journal.

# 🖒 August 11, 1741. After Midday

#### <u>Key</u>

Н	K	W	С	L	
1	1	W/S	S/W	1	Light wind, cloudy; carrying topsails, staysails, foresail, mainsail, and main-staysail.
2	1			1	
3	1			1	
4	1			1	
5	1			1	
6	1/2	SW	SSE	1	At times no wind.
7	1	WSW	S	1	
8	1			1	
9	3/4		S½E	1 ½	Moon and stars out.
10	1/2	SW/W	S/E	1 ½	
11	1/2			1 ½	
12	3/4	SW	SSE	1 ½	Light wind, cloudy.
1	1/2			1 ½	
2	1/4			1 ½	
3	1/4			1 ½	
4	1/4	No wind	WSW		Weather as before. Clewed up mainsail and trysail, hauled down jib because of lack of wind, sounded in 180 fathoms without striking bottom; heavy passing clouds overhead.
5	1/4	66			
6	1/4	"			
7	1/4	"			
8	1 ½	S/E	SW/W	1	Set the jib and hauled up foresail, mainsail, and trysail.
9	1 ½	Е	WSW		-
10	2				Topgallantsail wind.
11	2 1/4				Cloudy.
12	2 ½				[64]

			In 24 ho	From Vaua					
VC 1½	R	DK	DL	DiK	DLo	Lat.	DGM	R	Long.
By Dead Reckoning	SW2°57′S	16½	S 12.2′	W 11	18′	52° 55′	379	E0°02′N	41° 55′

[ $\underline{64}$ ] Khitrov's journal gives latitude by observation 52° 40′. This value has been used on the chart ( $\underline{P1.1}$ ).

## ♥ August 12, 1741. After Midday

## <u>Key</u>

Н	ŀ	ζ	W	С	I		
1	2	1/4	Е	WSW			Topgallantsail wind, cloudy; carrying topsails, foresail, mainsail, trysail, and topmast-staysail.
2	2	1/4					Clewed up mainsail and trysail.
3	2						
4	1	3/4					
5	1	1/2	SE				
6	1	1/4					
7	1	1/4					Light wind, drizzly, wet.
8		1/2					
9		1/4	No wind	SW	2		Clewed up foresail, lowered topsail on caps because of little wind.
10		1/4	66		2		
11		1/4	66		2		E swell. From 9 o'clock until 3:20 we allowed ¼ knot to S.
12		1/4	66		2		
1		1/4	66		2		
2		1/4	66		2		
3		3/4	WSW	S½E	1	1/2	Light wind; set topsails.
4		1/4			1	1/2	Cloudy, atmosphere heavy.
5		1/2	SSW	W	1	1/2	
6		3/4	SW	WNW	1	1/2	Set foresail and trysail.
7	1		SW/S	W/N	1	1/2	Hauled up mainsail, set jib and staysails.
8	1	1/2	SSW	W	1		
9	1	1/2		W1/2N	1		
10	2		SW	WNW	1		Topgallantsail wind, cloudy.
11	1	3/4			1		Clear with passing clouds.
12	1	1/2	SW/W	NW/W	1		Light wind, weather as before.

		In		From Vaua					
VC 1½	R	DK	DGM	R	Long.				
By Dead Reckoning	WNW9°32′W	22	N 4.9′	W 21.3	36′	53° 0′	373½	E0°12′N	41° 19′

#### 의 August 13, 1741. After Midday

## <u>Key</u>

Н	K	W	С	L	
1	3/4	SW	WNW		Light wind, cloudy; carrying topsails, foresails, mainsail, trysail, jib, and topmast-staysail.
2	1	SW/S	W½N		
3	1 1/4	SSW	W	1 ½	
4	1		W½S		
5	1 3/4	SW/S	W½N		Topgallantsail wind, weather as before.
6	2 ½		W/N	1 ½	Topsail wind.
7	3	SSW	W½N		Took a reef in topsails.
8	2 3/4				
9	3	SW	WNW		Sounded in 150 fathoms, no bottom.
10	4 ½		WNW <sup>1</sup> / <sub>2</sub> W	1 ½	Reef-topsail wind, wet.
11	2 1/4		S½E		Made a starboard tack at 11:30.
12	2 3/4				
1	3	SW/W	S/E		Drizzly.
2	2 3/4				Hauled down jib.
3	2 ½				Wind going down.
4	2 ½		S½E	1 ½	Set jib.
5	4			1 ½	
6	2		WNW¹⁄2W		Came about on the port tack at 6:30.
7	2 ½				
8	2 ½				Clear with passing fog.
9	2 3/4				
10	3	WSW	NW½W		At the end of the hour tacked to starboard.
11	3	W/S	NW/W	1 ½	Let out reef in main-topsail.
12	2 1/4	WSW	S		

		In 2	From Vaua						
VC 1½	R	DK	DL	DiK	DLo	Lat.	DGM	R	Long.
By Dead Reckoning	NW/W8°56′W	19.5	N 8′	W 17.7	28.7′	53° 08′	372½	E0°32′N	40° 50′

## ♀ August 14, 1741. After Midday

# <u>Key</u>

Н	K	W	С	I	L	
1	2	W/S	S½W	1	1/2	Topsail wind, cloudy.
2	2 1/4			1	1/2	Carrying topsails, staysails, foresail, mainsail, and trysail.
3	2			1	1/2	
4	2 ½			1	1/2	
5	2 ½	W	S/W1/2W	1	1/2	Foggy and wet.
6	2 3/4			1	1/2	SW swell.
7	2 ½	W/S		1	1/2	
8	2					Took a reef in main-topsail.
9	2 ½			1	1/2	
10	2		S/W	1	1/2	
11	2 ½			1	1/2	Cloudy.
12	2 ½			1	1/2	Stars out.
1	2 ½			1	1/2	
2	2 ½					
3	2 1/4	W	S/W <sup>1</sup> / <sub>2</sub> W			Topsail wind, drizzly, wet.
4	2 ½			1	1/2	
5	2		SSW	1	1/2	Let out reef in main-topsail.
6	1 ½			2		
7	1 1/4		S/W½W			Lowered jib.
8	1	WSW	S			Thick wet fog.
9	2 1/4	W	S/W½W	2		Clear with passing clouds.
10	2 1/4			2		
11	1 3/4		SSW	2		Lowered two cannon with their carriages into the hold; topgallantsail wind.
12	2					Drizzly.

		I	n 24 hou			From Vaua	ı		
VC 1½	R	DK	DGM	R	Long.				
By Dead Reckoning	S/W1°13′W	51	S 49.8′	W 11	18′	52° 18′	372¾	E1°23′S	40° 32′

## ħ August 15, 1741. After Midday

## <u>Key</u>

Н	K	W	С	L	
1	1 ½	WSW	S	1 ½	Topsail wind, cloudy, wet.
2	2 1/4	SW/W	NW/W <sup>1</sup> / <sub>2</sub> W		Tacked to port.
3	2 3/4			1	Carrying topsails, foresail, mainsail, trysail, jib, and topmast-staysail.
4	2 ½		NW/W		
5	2 1/4	WSW	NW½W		Fog, wet.
6	3		NW	1	
7	1 ½		NW½W		
8	4 ½	W	S/W <sup>1</sup> / <sub>2</sub> W		Starboard tack.
9	2 1/4			1	
10	3				Light wind.
11	2 3/4		SSW		
12	2 3/4			1	Drizzly, wet.
1	3 1/4				
2	2 3/4				
3	2 ½				
4	2 ½			1 ½	Let out a reef in topsails.
5	2 ½				
6	2 1/4				
7	1 3/4				Topgallantsail wind.
8	1 1/4			2	
9	1 1/2				
10	3	W/S	NW½N		Topsail wind, fog, wet.
11	2 1/4			1	
12	2 ½	_			SW swell.

		Ir			From Vaua	l			
VC 1½	R	R DK DL DiK DLo Lat.							Long.
By Dead Reckoning	SW/W3°21W	26	S 13.2'	W 22.5	35.8′	52° 05′	366¾	E1°56′S	39° 56′

## August 16, 1741. After Midday

## <u>Key</u>

Н	K	W	С	L		
1	2 ½	WSW	NW	1		Topsail wind, cloudy, wet; carrying all sails except main-staysail and trysail.
2	3			1		
3	3	SW/W	NW/W	1		
4	3 1/4			1		
5	3 1/4		WNW½N	1		Hauled down jib.
6	3 1/4			1		
7	2			1		
8	3			1		Reef-topsail wind.
9	2 ½					
10	2 1/4			1	1/2	
11	2	WSW	NW	1	1/2	
12	2 ½			1	1/2	Sounded but did not strike bottom.
1	2 ½		NW½N	1	1/2	
2	2 ½		NW	1	1/2	Hauled up jib.
3	2 1/4	SW/W	NW/W	1	1/2	Let out a reef in main-topsail.
4	2	SW	WNW	1	1/2	
5	2		WNW½N	1	1/2	Topsail wind.
6	3 1/4			1	1/2	Reef-topsail wind, fog, wet; took a reef in main-topsail.
7	3			1		
8	2 ½			1		
9	3		WNW	1		Hauled down jib.
10	3			1		Clear, chilly.
11	2 ½		W½N	1		
12	2 ½		W/N	1	1/2	Sounded in 90 fathoms, no bottom.

		In			From Vaua				
VC 1½	R	R DK DL DiK DLo Lat.							Long.
By Dead	NNW7°06′W	62.3	N	W	50.3′	-	3531/2	E0°12′N	39°
Reckoning			54.2'	30.8		59′			06′

## C August 17, 1741. After Midday

## <u>Key</u>

Н	K	W	С	L	
1	3 ½	SW/S	W/N	1 1/4	Reef-topsail wind, fog, wet.
2	3 1/4	SW	WNW <sup>1</sup> / <sub>2</sub> W	1 1/4	Carrying reef-topsails, foresail, mainsail, trysail, and staysails.
3	3 ½			1 1/4	
4	3 1/4	SW/S	W/N	1 1/4	
5	2 3/4			1 1/4	
6	2 ½	SW	WNW <sup>1</sup> / <sub>2</sub> W	1 ½	Took two reefs in topsails.
7	2			1 ½	Hauled down staysails.
8	2		WNW	1 ½	Furled topsails, strong gale.
9	1	SW/W	S/E½E	5	Reefed foresail and mainsail and hove to under mainsail, trysail, furled foresail.
10	1			5	Coming up to S, falling off to SE by S.
11	1			5	
12	1			5	
1	1 1/4		S½W	5	Real storm.
2	1 1/4	W/S		5	Coming up to SSW, falling off to S by E.
3	1 1/4			5	
4	1 1/4			5	Cloudy.
5	1 1/4	W	SSW	5	
6	1 1/4			5	Coming up to SW by S, falling off to S by W.
7	1 1/4	W/N	SSW½W	5	Coming up to SW, falling off to S by W.
8	1 1/4			5	
9	1 ½	WNW	SW½S	5	Coming up to SW by W. falling off to SSW.
10	1 ½			5	Gale, cloudy.
11	1 ½			5	Clear with passing clouds.
12	1 ½			5	

			I	n 24 hou		From Vaua	ı
VC 1½	R	DK	DL	DiK	DGM	R	Long.
By Dead Reckoning	W	351¾	E0°12′N	38° 54′			

# <u>Key</u>

Н	K	W	С	]	L	
1	1	WNW	SW½S	5	1/2	Gale, clear with passing clouds; carrying mainsail.
2	1			5	1/2	
3	1			5	1/2	Reefed trysail. [65]
4	1/2			5	1/2	Coming up to SW by W, falling off to SSW.
5	1/2			5	1/2	Wind falling off, heavy SW swell.
6	1/2			5	1/2	
7	1 ½	W	SSW½W	3		Hauled up fore and main-topsails reefed.
8	1 ½			3		
9	1 1/4		SSW	3		Topsail wind, cloudy.
10	1 1/4			3		
11	1 1/4	W/S	S/W <sup>1</sup> / <sub>2</sub> W	3		Moon out.
12	1			3		
1	1 3/4			2		Set fore-topsail.
2	2			2		Hauled up topmast-staysail.
3	2			2		
4	1 3/4			2		Topgallantsail wind, heavy swell.
5	1 ½		S/W	2		Cloudy.
6	1 3/4			1	1/2	Let out two reefs in topsails.
7	2			1	1/2	Set jib.
8	1 ½			1	1/2	
9	2		SSW	1	1/2	Five men on the sick list.
10	2 1/4		SW	1		Clear with passing clouds.
11	2		SW½W	1		Lowered into the hold two cannons with their carriages.
12	2					The assistant constable, Roselius, reported that all is well in the powder magazine. Took an observation: zenith distance 42° 40′, declination of sun 9° 37′, latitude 52° 17′. [66]

		]		From Vaua					
VC 1½	R	DK	DGM	R	Long.				
By Observation	S/W2°20′W	42.7	S 42'	W 8.5	14.4′	52° 17′	3531/4	E1°30′S	38° 40′

- [65] Khitrov's journal: "Hove to."
- [ $\underline{66}$ ] Khitrov's journal gives latitude by observation 52° 07′.

#### ¥ August 19, 1741. After Midday

## <u>Key</u>

Н	K	W	С	L	
1	1 ½	WNW	SW	1 ½	Topgallantsail wind, clear with passing clouds.
2	1 3/4			1 ½	Carrying topsails, foresails, mainsails, trysail, jib, and topmast-staysail.
3	1 ½			1 ½	
4	1 1/4	W/N	SW/S	1 ½	Let out reefs in foresail and mainsail.
5	1 ½			1 ½	N swell.
6	1 3/4	WNW	SW½S	1 ½	
7	1 ½	W	SSW	2	Took a reef in fore-topsail
8	1/2	W/S	NNW½W	2	Tacked to port at 8:30.
9	1	W	NNW	2	Hauled down jib.
10	1			2	
11	3/4	WSW	NW	2	Light wind.
12	3/4	SW/W	NW½W	2	Drizzly and rainy.
1	1/2			2	
2	1/4				
3	1/4				Clewed up mainsail and trysail.
4	1	Е	W/S		Lowered staysail.
5	2 ½		W		Topgallantsail wind, rain.
6	3 ½		W		Set mainsail.
7	5 1/4				Hauled up fore-topmast-staysail, set trysail.
8	5 ½	NE			
9	5 ½				Reef-topsail wind; let out reef in fore-topsail, hauled up spritsail and jib.
10	5 3/4				
11	5 ½				
12	4	NNE			Clear with passing clouds.

		In			From Vaua	ı			
VC 1½	R	DK	DGM	R	Long.				
By Dead Reckoning	W/N1°21′W	43.6	N 7.4′	W 43	66′	52° 24′	342½	E1°16′S	37° 34′

#### 의 August 20, 1741. After Midday

## <u>Key</u>

Н	K	W	С	L	
1	3 ½	NNE	W		Topsail wind, clear with passing clouds; carrying all sails.
2	1 ½				
3	1 3/4			1	Topgallantsail wind.
4	1 3/4	NW/N	W/S	1	
5	1 3/4			1	Furled spritsail.
6	1 1/4		WSW <sup>1</sup> / <sub>2</sub> W	1	Sounded in 180 fathoms, no bottom.
7	1			1 ½	
8	1/2	No wind	NNW	2	Heavy SW swell.
9	1/4	"		2	
10	1/4	"		2	Sounded, no bottom.
11	1	SW/W	NW/W	1 ½	
12	1 1/4			1 ½	Light wind, clear with passing clouds.
1	2	WSW	NW	1 ½	Topgallantsail wind and unsteady.
2	2 1/4	W	NNW	1	Passing clouds.
3	1 3/4			1	
4	1 ½	W/N	N/W	1	
5	1 3/4	W	NNW	1 ½	Wind and weather as before.
6	1 ½	NW	SW	1 ½	Tacked to starboard.
7	1	NW/W	SW/W	1 ½	
8	1 1/4			1 ½	
9	1 ½	WNW	SW½W	1 ½	Topgallantsail wind, cloudy.
10	1 1/4			1 ½	Passing clouds.
11	1		SW	1 ½	SW swell.
12	1 3/4	W/N	SW/S	1 ½	

		]		From Vaua					
VC 1½	R	DK	DL	DiK	DLo	Lat.	DGM	R	Long.
By Dead Reckoning	W/N2°23′N	21	N 4.9′	W 20.2	33.8′	52° 29′	3371/4	E1°04′S	37° 0′

## ♀ August 21, 1741. After Midday

## <u>Key</u>

Н	K	W	С	I	_	
1	1	W	SSW	1	1/2	Light wind, cloudy, heavy SW swell; carrying topsails, foresail, mainsail, trysail, and topmast staysail.
2	1 3/4			1	1/2	
3	2		SSW½W	1	1/2	
4	1 3/4	W/N	SW/S	1	1/2	
5	1 3/4	W	SSW	1	1/2	Topgallantsail wind.
6	1		S/W <sup>1</sup> / <sub>2</sub> W	1	1/2	Drizzly.
7	1 3/4	WNW	N	1	1/2	Tacked to port.
8	2 ½	NW	WSW	1	1/2	Tacked to starboard.
9	2 1/4		WSW½S	1	1/2	Took reef in topsails.
10	1 1/4			1	1/2	
11	1	W/N	SW/S	1	1/2	Light and shifting wind.
12	1/2	W	SSW	1	1/2	Sounded, no bottom.
1	1		S/W <sup>1</sup> / <sub>2</sub> W	1	1/2	
2	2 ½		N/W <sup>1</sup> / <sub>2</sub> W	1	1/2	Tacked to port.
3	4			1	1/2	Hauled down jib.
4	1 ½		SSW½W	1	1/2	Starboard tack at 4:30.
5	1 3/4	W/N	SW/S	1	1/2	
6	1	W	S/W <sup>1</sup> / <sub>2</sub> W	1	1/2	Light wind and unsteady, drizzly, wet.
7	2 ½	W/S	NNW½W	1		Port tack.
8	2 ½		NW/N	1		Topsail wind.
9	2 ½	W	SSW	1	1/2	Starboard tack.
10	2 ½		NNW½W	1		Port tack.
11	1 3/4	W/S	NW½N	1		
12	2		_	1		Topsail wind, cloudy, SW swell.

			In 24		From Vaua				
VC 1½	R	DK	DL	DiK	Lat.	DGM	R	Long.	
By Dead Reckoning	W4°16S	13.5	S 1'	W 13.4	21′	52° 28′	334½	E1°07′S	36° 39′

#### ħ August 22, 1741. After Midday

## <u>Key</u>

Н	K	W	С	L	
1	3 3/4	WSW	NW		Topsail wind, drizzly, wet.
2	2 3/4				Carrying topsails, foresail, mainsail, trysail, and staysails.
3	2 ½	SW/W	NW½W	1	
4	3 1/4				SW swell.
5	2 3/4		NW/W		
6	2 3/4	SW	NW/W <sup>1</sup> / <sub>2</sub> W		
7	3	SW/W	NW½W	1	Reef-topsail wind, drizzly, wet.
8	3			1 ½	
9	4			1 ½	
10	1 ½	W/S	S½W	1 ½	Light wind, sounded but no bottom, starboard tack.
11	1		S/W	5 1/2	Furled sails and hove to under mainsail and trysail because of darkness and danger.
12					Coming up to SSW, falling off to S.
1	1	W		5 1/2	
2	1 ½	WSW	NW½N		Set topsails, foresail, and staysails; tacked to port. [67]
3	2		NW/N	1	
4	2 1/4		NW½N	1	Sounded, no bottom.
5	2 ½			1	
6	1 3/4	W/S	NW/N		Topgallantsail wind, cloudy.
7	1 3/4	WNW	N/W½W SW	1 ½	Came about on starboard tack at 7:30.
8	1 3/4	NW/W	SW/W	1 1/2	Let out reefs in topsail.
9	1 3/4	WNW	SW	1 1/2	<u> </u>
10	2	NW/W	SW½W	1 1/2	
11	1 3/4			1 1/2	SW swell. <sup>[68]</sup>
12	2 ½	WNW	SW		

		In		From Vaua					
VC 1½	R	DK	DL	DiK	DLo	Lat.	DGM	R	Long.
By Dead Reckoning	NW/N1°47′W	32.7	N 26.6′	W 19	31'	52° 55′	326¾	E0°03′N	36° 08′

- [67] Khitrov's journal: "At the beginning of this hour we got under way again and tacked to port."
- [68] Khitrov's journal: "On sick list, two sailors, two grenadiers, two marines, one Siberian soldier."

## August 23, 1741. After Midday

## <u>Key</u>

Н	K	W	С	L	
1	2 ½	WNW	SW	1 3/4	Reef-topsail wind, clear with passing clouds; took a reef in topsails.
2	2 ½			1 3/4	
3	2 ½			1 3/4	
4	2 ½			1 3/4	
5	2 ½	NW/W	SW/W		W swell.
6	2 ½			1 3/4	
7	2 3/4		SW½W	2	Took two reefs in topsails.
8	2			2	
9	1 ½			2	Topgallantsail wind and unsteady.
10	1 ½	WNW	SW	2	Heavy SW swell.
11	2 ½	W/N	SSW½W	1 3/4	
12	2	W	SSW	2	Clear with passing clouds.
1	1 ½	W/S	NNW½W		Tacked to port.
2	1 3/4	WSW	NW½N	1 ½	Let out two reefs in topsails.
3	1 3/4				
4	2	SW			Topgallantsail wind, cloudy.
5	3	SW/S	NW½W		Topsail wind, drizzly, wet.
6	2 ½		NW/W		
7	2 ½	SSW			Let out third reef in topsails.
8	2 3/4				
9	3 3/4		WNW		
10	4 1/4				Topsail wind, drizzly, rainy.
11	4	SW/S	WNW¹⁄2W	1/2	
12	4	SW/W	NW/W	72	Took a reef in topsail, weather as before.

		I		From Vaua					
VC 1½	R	DK	DGM	R	Long.				
By Dead Reckoning	W/N4°59′W	38	N 6.1'	W 37.4	61′	53° 01′	3171/4	E0°19′E	35° 07′

## C August 24, 1741. After Midday

## <u>Key</u>

Н	K	W	С	L	,	
1	4 1/4	SW/W	NW/W	1		Topsail wind.
2	4 ½			1		Took two reefs in fore-topsail.
3	4 1/4		NW/W <sup>1</sup> / <sub>2</sub> W	1		
4	4			1		Reef-topsail wind; reefed mainsail and foresail, hauled down jib.
5	4 ½			1		
6	4 1/4			1		Took two reefs in main-topsail.
7	3 3/4	SW		1		Sounded in 90 fathoms, no bottom.
8	4					
9	1 ½		SSE	2		Starboard tack.
10	1 3/4			2		Because it was not safe to go fast at night we clewed up the mainsail and hauled down the staysails.
11	1 ½			2		
12	1 3/4					Sounded in 90 fathoms, no bottom.
1	3					
2	3 ½		SSE½E	1	1/2	At end of the hour tacked to port.
3	3 3/4	SSW	W	1		Let out two reefs in main-topsail.
4	3 3/4			1		
5	3 1/4			1		Heavy rain.
6	3 ½	SW/S	W/N	1		Reef-topsail wind and unsteady.
7	4	SW/W	NW/W <sup>1</sup> / <sub>4</sub> W	1		
8	4			1		Took two reefs in main-topsail.
9	3 ½		NW/W	1		Sun out; took three reefs in topsails.
10	3 3/4	SW	WNW	1		
11	1		NW½W	5	1/2	Reef-undersail wind, furled sails and hove to under mainsail and trysail.
12	1			ر	72	From 11 to 12, coming up to WNW, falling off to NW by N. [69]

		In		From Vaua					
VC 1½	R	DK	DL	DiK	DLo	Lat.	DGM	R	Long.
By Dead Reckoning	NW/N5°22′W	49.6	N 38.5′	W 31.3	53′	53° 39′	307	E2°06′N	34° 14′

[<u>69</u>]

Khitrov's journal gives an observation for latitude, 53° 37′.

## & August 25, 1741. After Midday

# <u>Key</u>

Н	K	W	С	L	
1	1 1/4	WSW	S½E	5 ½	Gale, clear with passing clouds. <sup>[70]</sup>
2	1 1/4			5 1/2	Carrying trysail and main-staysail.
3	1 1/4			5 1/2	Heavy squalls and waves wash over the deck.
4	1 1/4			5 1/2	
5	1 1/4			5 1/2	Coming up to S by W, falling off to SSE.
6	1 1/4			5 1/2	
7	1 1/4	W/S	S½W	5 1/2	
8	1 1/4			5 1/2	
9	1 1/4			5 1/2	Gale, squalls.
10	1 1/4			5 1/2	
11	1 1/4			5 1/2	Clear and chilly.
12	1 1/4			5 1/2	Coming up to SSW, falling off to S by E.
1	1 1/4			5 1/2	
2	1 1/4			5 1/2	Rain.
3	1 1/4			5 1/2	
4	1 1/4			5 1/2	
5	1 1/4	W	S/W½W		Gale and heavy sea.
6	1 1/4			5 1/2	Hauled down main-staysail, set up mainsail.
7	1 1/4			5 1/2	Wind going down.
8	1 1/4			5 1/2	
9	1 1/4			5 1/2	Coming up to SW by S, falling off to S.
10	1 1/4				[71]
11	1 1/4				Strong reef-undersail wind, clear with passing clouds;
					began to count 11/4 rhumb as the variation of compass.
12	1 1/4				

		I	From Vaua						
VC 1½	R	DK	DL	DiK	DLo	Lat.	DGM	R	Long.
By Dead Reckoning	SE/S4°40′E	29.6	S 23.2'	E 18.4	30.6′	53° 16′	313	E1°01′N	34° 45′

- [70] Khitrov's journal: "Hove to."
- [71] Khitrov's journal states that nine were on the sick list.

## ¥ August 26, 1741. After Midday

## <u>Key</u>

_						
Н	K	W	С	]	L	
1	1	W	S/W	5	1/2	Strong undersail wind, squalls, clear with passing clouds.
2	1			5	1/2	Carrying mainsail and trysail; coming up to SW by S, falling off to S by E.
3	1			5	1/2	
4	1			5	1/2	
5	3/4	W/S	S½W	5	1/2	Wind falling off, passing clouds; coming up to SSW, falling off S by E.
6	3/4			5	1/2	
7	1/2			5	1/2	
8	1/2			5	1/2	Topsail wind, cloudy.
9	1/2			5	1/2	
10	1/2			5	1/2	
11	3/4	WSW	NW			At 11:30 hauled up topsails reefed and foresails and made a port tack. [72]
12	1 3/4		NW½W	2		
1	2 1/4			2		
2	2 ½			2		
3	2	SW/W	NW¾W	2		Drizzly; let out second reef in main-topsail and first in fore-topsail.
4	2 ½			1	1/2	Hauled up topmast-staysail.
5	2 3/4	WSW	NW	1	1/2	Reef-topsail wind, cloudy.
6	3			1	1/2	
7	2 ½			1	1/2	Light rain.
8	2 ½			1	1/2	Took second reef in main-topsail.
9	3 ½	W/S	NW1/2W	1	1/2	Took three reefs in fore-topsail.
10	3 ½		NW/N	1		Hauled down staysails.
11	3	W	NNW	1		Hauled up main-topmast-stay sail; clear with heavy passing clouds, SW swell.
12	3 3/4			1		
	_	_	_	_	_	

			In 24 ho	From Vaua					
VC 11/4	R	DK	DL	DiK	DLo	Lat.	DGM	R	Long.
By Dead Reckoning	N3°53′W	29.6	N 29.5′	W 2	3'	53° 45′	311	E2°21′N	34° 42′

[72] Khitrov's journal: "Got under way again."

## 의 August 27, 1741. After Midday

## <u>Key</u>

Н	K	W	С	L	
1	3	W	N/W <sup>1</sup> / <sub>2</sub> W	1	Reef-topsail wind, clear with passing clouds, wet.
2	3 ½				
3	2 1/4	NW/W	SW/W	1 ½	Starboard tack, squalls.
4	1 3/4	WNW	SW		Took third reef in main-topsail.
5	1 ½		SW½S	2 ½	Hauled down staysails, topsails, and furled.
6	1 1/4			2	
7	2		SW	2	Hauled up main-topsails reefed.
8	1 ½	W/N	SW/S	2	Reef-topsail wind.
9	1 3/4			2 ½	Squalls and heavy passing clouds.
10	1 3/4			2 ½	
11	2 1/4			2 ½	
12	2 1/4			2	Stars out.
1	1 ½			2 ½	Furled main-topsail.
2	1 1/4			3 ½	
3	1			3 ½	
4	1			3 ½	
5	1 3/4			2	Set main and fore-topsails reefed.
6	2			2	
7	3	WNW	SW½S	2	Topsail wind, clear with passing clouds.
8	3			1 ½	Hauled up topmast-staysail, let out reef in topsails.
9	2 ½		N/W <sup>1</sup> / <sub>2</sub> W	1	Tacked to port. <sup>[73]</sup>
10	4		N	1/2	
11	4 ½		N/E	1/2	
12	4 ½			1/2	Let out another reef in main-topsail.

			From Vaua						
VC 11/4	R	DK	DL	DiK	DLo	Lat.	DGM	R	Long.
By Dead Reckoning	SW2°07′S	11.5	S 8.4'	W 7.8	12.5′	53° 37′	310	E1°59′N	34° 30′

[<u>73</u>]

Khitrov's journal: "Together with the Captain Commander we signed today that which we agreed upon, a copy of which is here attached." (See next page.)

#### August 27, 1741

#### DECISION TO LAND IN ORDER TO TAKE ON WATER [74]

Captain Commander Bering, Lieutenant Waxel, Fleet Master Khitrov, and Navigator Eselberg met to talk over the decision, which we with our petty officers came to on August 10, relative to our returning to Avacha harbor. Our decision at the time to start back, though it was yet early, was based on the fear that west winds would begin to blow and hinder us. Since then this has happened, and now we have of the water taken in America only 25 barrels, which is not enough for returning to Avacha if the contrary west winds continue to blow.

The American coast which we last saw was between latitude 55° and 56° N, and according to our reckoning it is not more than 60 German miles from us. Therefore we, the undersigned, have unanimously agreed for safety's sake to go nearer the land with a view to finding good anchorage where we might take on water enough to last until our return so that in case of head winds we should not suffer extremely.

BERING
Lieutenant WAXEL
Fleet Master Sofron KHITROV
Navigator Andreyan Eselberg
and petty officers.

[74] Khitrov's journal.

# <u>Key</u>

Н	K	W	С	]	L	
1	3 3/4	W/N	N/E		1/2	Topsail wind, clear with passing clouds; let out two reefs in fore-topsail.
2	2 ½	WNW	SW½S		1/2	Tacked in succession.
3	5	W/N	N/E	1	1/2	racked in succession.
4	5				1/2	Carrying topsails, foresail, mainsail, trysail, and staysail.
5	4 ½				1/2	Took all the reefs in topsails.
6	4				1/2	Clear with heavy passing clouds, squalls, rain.
7	4				1/2	
8	3 3/4	W			1/2	
9	2		NNW	1	1/2	Furled topsails.
10	1 1/4			1	1/2	Strong and cold topsail wind, squalls, passing clouds and rain.
11	1			3		
12	1			3		Heavy passing clouds and rain.
1	1 ½		N/W <sup>1</sup> / <sub>2</sub> W	2	1/2	
2	1 3/4			2	1/2	During the night we heaved the lead but struck no bottom.
3	1 3/4			2	1/2	
4	1 1/4	W/N	N/W	2	1/2	Topsail wind, cloudy.
5	3		N	2	1/2	Set topsails, hauled up staysails and jib.
6	3 3/4				1/2	
7	3 ½				1/2	Let out all reefs in topsails.
8	4			1	1/2	
9	4	W		1		Clear.
10	3 3/4				1/2	
11	3				1/2	Hauled up spritsail.
12	4				1/2	Clear with passing clouds. Took an observation: zenith distance 48° 14′, declination of the sun 5° 51′, latitude 54° 05′, variation of the compass 1½ rhumb easterly because at noon the observation was S by E½E. [75]

			In 24 h	From Vaua					
VC 1½	R	DK	DL	DiK	DLo	Lat.	DGM	R	Long.
By Observation	NE2°55′E	41.7	N 28'	E 31	52.7′	54° 05′	314½	E3°14′N	35° 23′

[75] Khitrov's journal gives latitude by observation 54° 07′.

Н	K	W	С	L	
1	2 3/4	W	N		Topgallantsail wind, clear with passing clouds; carrying topsails, staysails, and lower sails.
2	3				
3	3 1/4	SW			
4	4				Light rain.
5	3				Squalls, rain; took a reef in topsails, furled spritsail.
6	1 3/4				
7	3 1/4	SSW			
8	3				Wind freshening; took two and three reefs in topsails.
9	3				
10	1/2				Heavy passing clouds; furled foresail and topsails and hove to under trysail and main-staysail because of the night time.
11	1 ½				
12	2				Clewed up trysail.
1	1 ½				
2	1 ½	SW			During the night we sounded with a 90 fathom lead line but found no bottom.
3	1 3/4				
4	1/2				Sounded in 75 fathoms, bottom of sand, clay, and in places gravel.
5	1 ½		NW/N		Topgallantsail wind, heavy passing clouds.
6	3 1/4	WSW	NW		Sounded and got 73 fathoms, set the foresail and topsails, and let out a reef in each.
7	3 1/4				
8	3 1/4	SW			Let out two and three reefs in topsails, sighted many islands of which the most easterly was NE about 6 German miles. [76]
9	3				Depth 65 fathoms. The easterly island bore NW by N about 4 German miles. <sup>[77]</sup>
10	4 ½				Topsail wind, clear with passing clouds; depth 55, 50, 45 fathoms, sandy bottom.
11	1 ½	W	N/E½E		
12	2				Light wind, weather as before; depth the same. The easterly island bears NE by E 5 German miles, the westerly island WNW½W 2½ German miles; between them are 5 or 6 islands which seem to be neither very high nor very large. [78]

			In 24 h	From Vaua					
VC 1½	R	DK	DL	DiK	DLo	Lat.	DGM	R	Long.
By Dead Reckoning	N3°57′E	54	N 53.7'	E 3.7	5.8′	54° 59′	314½	E5°50′N	35° 29′

- [76] Shumagin Islands. Khitrov's journal: "Saw many islands of which the southernmost bore NE."
- [77] Khitrov's journal: "Looked for islands toward the N; the last bore NW by N."
- [78] Khitrov's journal: "Southernmost island NE by E. Northernmost WNW1/4W."

August 30, 1741. After Midday

Н	K	W	С	L	
1	1 ½	W/S	NNE		Light wind, clear; carrying all sails except spritsail and main- staysail. On sounding we got from 40 to 15 fathoms.
2	1 3/4				
3	2		N		I was sent in the yawl into a small bay about ½ mile from us. [79]
4	1 ½	W			[80]
5	1				That bay does not offer safe anchorage because of the rocks and gravelly bottom. <sup>[81]</sup>
6	2		N½E		I was sent again on the same boat to find anchorage in the strait between the islands.
7	1		NNE		[82]
8			At anchor		Dropped the small bower anchor among the islands in 20 fathoms of water. It was not safe to go farther because of the darkness. For the same reason we could not get our bearings. I returned to the ship and reported that I found a good place for anchoring which was secure from many winds and had a good bottom and was less than ½ mile from us.
9					
10					
11					We made ready the spare anchor in case of need.
12					Clear with passing clouds.
1		W			Light wind, cloudy and chilly.
2					
3					Fire on an island NNE about 1½ mile away. <sup>[83]</sup>
4					
5					We sent the longboat in charge of the navigator with 10 casks to bring fresh water.
6					
7					The navigator returned and reported that he found a lake about 100 fathoms from shore. We took on board the 10 full casks and sent back 16 empty casks. At this hour we took the bearings of the island where we were at anchor; [84] one point of the large island bore S½W 2 miles, the second point N by E 1½ mile, the small island with its projections NE½E 1½ mile. The small but high island near us bore E by S¼ mile or ½ mile. The boat returned from shore with 10 barrels of water.
8					
9					
10					
11					Khitrov went in the boat to the island on which fire was seen,

			and with him went the constable, one sailor, one cannoneer, one interpreter, one armed soldier. The Captain Commander gave them instructions what to do and in addition gave them various articles such as tobacco, small bells, boxes, needles, red cloth, mirrors, and knives. <sup>[85]</sup>
12			

#### **Key**

			From Vaua						
VC 1½	R	DK	DL	DiK	DLo	Lat.	DGM	R	Long.
By Dead Reckoning	NNE4°33′E	10.6	N 9.4′	E 4.8	7.7′	55° 08′	3151/4	E6°06′N	35° 37′

- [79] Khitrov's journal: "Lowered the small yawl and sent the assistant navigator in search of good anchorage."
- [80] Khitrov's journal: "Took in all sail, dropped the anchor in 24 fathoms, and payed out ¼ cable. The assistant navigator returned and reported that he failed to find a good place to anchor. Put over the longboat into the water."
- [81] Khitrov's journal: "Weighed anchor, set sails, and steered between the islands into the bay, getting as we went along 24, 25, 20, 15 fathoms, bottom gravelly and shelly."
- [82] Khitrov's journal: "Went in tow; and, when we came within ½ mile of one of the islands, we anchored in 20 fathoms and payed out ½ cable. Because of the fog we could not get our bearings."
- [83] Khitrov's journal: "Saw a fire on one of the islands about 2½ miles away on the rhumb NNE."
- Between Near Island and Nagai Island. This anchorage is marked on Khitrov's map, reproduced in Fig. 11, by an inverted anchor at the 19 and 20 fathom soundings. Khitrov's journal: "When fog cleared it was possible to get bearings: the southern point of the large island bore S½W; the northern point of the same island bore N by E; the small island with its projections N by E½E; the southern point of the island where we are at anchor bore E by S."

[85]

Khitrov's journal: "Captain Commander sent me to the island on which fire was seen and which is from us NNE. In case I found human beings I was told to be kind to them and was given for distribution various presents, namely ½ pound Chinese tobacco, 5 copper bells, 160 beads, 20 needles, 2 arshins red material, 5 small mirrors, and 5 knives. I went in the small yawl and took with me 1 assistant constable, 1 sailor, 1 cannoneer, 1 soldier, 1 Chukchi, and 1 Koriak interpreter."

## C August 31, 1741. After Midday

Н	K	W	С	L	
1		S/W			Light wind, clear with passing clouds; 10 more casks of water brought on board; the sick were taken ashore.
2					
3					
4		SE/S			Light rain.
5					The boat returned with 10 more casks of water.
6					
7		SE			10 empty casks sent ashore.
8					
9					
10		S			The quartermaster returned to the ship with 10 more casks and reported that the sailor Nikita Shumagin died on shore. He was buried on the island, which was named Shumagin after him. [86] The small boat was tied astern.
11					
12					
1					
2					
3					31 casks were filled.
4					During the night we had a lantern on the gaff so Khitrov could see it.
5		SE			Sent the boat for more water.
6		S			
7					11 more casks were brought from shore.
8					
9					Sent 10 empty casks ashore.
10					Wind freshening, payed out ¾ of a cable.
11					10 more casks taken on board with which we filled the casks in the hold.
12					
		_		_	

[<u>86</u>]

Khitrov's journal: "He was buried on the island, and over his grave a wooden cross was erected." The name Shumagin is now given to the whole group of islands, and the island which used to be called Shumagin is now known as Nagai.

Н	K	W	С	L	
1		E/N			Topsail wind, clear with passing clouds.
2					
3					Boat sent ashore with empty casks.
4		ENE			Wind freshening; tightened the topmast shrouds because they were weak, greased the topmasts, overhauled the ropes. The boat returned with the water.
5					
6					Altogether we have taken on 52 casks of water. The boat was sent back for the sick and others who were ashore, and when it returned we took it on deck and lashed it secure.
7					
8					
9					
10					Storm; made ready the best bower anchor.
11					
12					
1		NE			Gale.
2					
3					
4					The yawl on which Khitrov went has not returned, probably because it could not get off shore.
5					
6					Heavy fog, wet; had a lantern on the gaff all night.
7					
8					12 men on the sick list.
9					Gale blowing.
10					Took two reefs in topsails; and furled on the yards, reefed foresail, and made ready for whatever might come.
11					
12					3 inches of water in the hold.

#### § September 2, 1741. After Midday

#### <u>Key</u>

H	K	W	С	L	
1		NE			Reef-topsail wind, cloudy and rainy.
2					
3					
4					Wind going down.
5					4 inches of water in the hold.
6					
7					
8					Wind comes in gusts.
9					
10					Squally.
11					
12					
1					
2					
3		E			Unsteady wind.
4					Began to warp the anchor because it was dangerous to remain where we were.
5		SE			
6					Weighed anchor, set the sails, and started for the island in order to protect ourselves from the wind. From 6 o'clock until 8:20 we sounded as we went along and got 20, 17, 15, 13 fathoms: rhumb E by N½N; advanced ¾ of a German mile.
7					Thick wet fog.
8					Dropped anchor in 16 fathoms, [87] took in the sails, payed out ¾ of a cable; bottom sandy. Because of the fog could not get the bearings.
9					
10					Put over the boat into the water, sea going down.
11					
12		SSE			Sent the boat ashore for Khitrov. <sup>[88]</sup>

[<u>87</u>]

This second anchorage is the one marked on Khitrov's map ( $\underline{\text{Fig. 11}}$ ) by an anchor lying on its side at the 16 fathom sounding.

[88]

Khitrov's journal: "The longboat was put into the water and sent for me on Shumagin Island because I could not get on board in the small boat, owing to the gale. High sea going down. Bearings from anchor: S point Shumagin Island S by W, N point of the same island  $N\frac{1}{2}E$ , the N point of the two islands from Shumagin NNE."

## 의 September 3, 1741. After Midday

Н	K	W	С	L	
1		SSE			Topsail wind, clear with passing clouds; let go the spare anchor and payed out ¼ of a cable.
2		SE/S			
3					
4					Fog, wet.
5					Put the anchor which we raised in its proper place.
6					Wind has shifted, squally; saw two fires on shore not far from one another, and we decided that one was made by Khitrov and the other by the party sent to him. Heavy sea running; lowered the main and fore yards, payed out ½ of a cable on the small bower anchor and on the spare anchor, made ready the best bower anchor. A regular gale blowing.
7					
8					
9					
10					
11		SSW			Terrific squalls.
12					Payed out ¾ of a cable on spare anchor.
1					
2					Wind going down a bit.
3					
4					Topsail wind.
5		SW/S			Weighed the spare anchor, heaved in cable of small bower.
6		SW			Made fast the best bower anchor at ¾ of a cable as before.
7		WSW			Khitrov and his party returned, but the yawl was left ashore. He reported that he could not bring it because of the heavy surf. He also made a report of his expedition to the Captain Commander. [89]
8		W/S			
9					
10		W			Took the boat on deck, weighed the small bower anchor.
11					Hoisted the sails and made for the open sea, for we were afraid to remain here longer waiting for fair winds. We sounded and had 16, 18, 19, 20 fathoms; course ENE; bottom small rocks, sand, and shells.
12					

[<u>89</u>]

Khitrov's journal: "I reported to the Captain Commander that while I was on the island to which I was sent I saw a fireplace and many other signs of human beings but no human beings themselves. I sighted the mainland back of the islands about 12 miles away."

Н	K	W	C	L	
1		SW			Light wind, clear with passing clouds.
2					
3					Reef-topsail wind, weather as before.
4					
5					Realizing that we could not get out and that it was not safe to remain under sail during the night, we dropped the small bower anchor in 20 fathoms <sup>[90]</sup> and payed out <sup>3</sup> / <sub>4</sub> of a cable. Bottom sandy and shelly.
6					
7		SSW			
8					
9					
10		Calm			Calm.
11					
12					Light wind; took all the reefs in topsails to be ready for whatever might happen; but, in the meantime, furled topsails.
1		S			
2					Heaved in the small bower cable to ½.
3					
4					Put the boat into the water, and I was sent to examine what seemed a bay in NE in order to find shelter from whatever wind may come along.
5		SSE			
6					
7		SE			I returned to the ship and reported that what we sighted was not a bay but an open passage and that the depth was 15 and 16 fathoms.
8					Weighed the small bower anchor, set the sails, and steered W; let out all the reefs in topsails. From 8 to 11 o'clock we sounded as we went along and had 15, 20, and 25 fathoms.
9		SSE			
10					Topsail wind, clear.
11					
12					Came about on the starboard tack, because we could not get around the island with the wind as it stood, and went easterly.

<u>[90]</u>

Off Bird Island. This third anchorage is marked on Khitrov's map ( $\underline{\text{Fig. 11}}$ ) by an anchor at the end of the arrow pointing north.

ħ September 5, 1741. After Midday



_	1	1	1	<u> </u>	
Н	K	W	С	L	
1		SSE			Topgallantsail wind, sunshine; carrying topsails, staysails, and lower sails.
2					On our track we get 16, 13, 26, 30, 38, 25, 22 fathoms; gravelly bottom, in places shelly; rhumb E by N.
3					It is clear that we cannot get out to sea because of the contrary and shifting winds.
4					We sailed back to the island where we were the night before and let go the small bower anchor in 21 fathoms, bottom sandy, and payed out ¾ cable. We heard the shout of human voices, and a little later two baidarkas, [91] one man in each, paddled towards us and shouted as before. [92] Our interpreter called to them in Chukchi and Koriak, but they could not understand him and pointed to their ears. After this they went ashore, and we followed them in the ship's boat in charge of Waxel, who took with him different things to give as presents. When he returned he reported that they would not accept his presents and that they tried to drag our boat on shore and detain our interpreter, but Waxel did not know the reason for their actions. Under the circumstances he gave orders to fire from two guns. At the discharge they fell on the ground and let go of the interpreter. One of the natives was offered a drink, and after tasting it he spat it out. Because of the heavy surf our men could not go ashore. In the end our men had to cut the cable in order to get away. [93]
5					
6					
7					
8					
9					
10					
11					
12					Fire is seen on the island.
1		E/S			Of the two men who were near the ship one stood closer and the other farther from the ship. The Captain Commander ordered that they be given $4\frac{1}{2}$ arshins of red cloth, 2 mirrors, 3 strings of Chinese beads, small bells. These things were tied on a board and lowered into the water. He accepted these presents with pleasure. He threw on deck 2 polished rods; one had tied to it falcon's feathers, and the other a bird's claw. After this they left us and waved their hands to shore. Waxel followed them at 7 o'clock as has already been noted.
2					
3					
4					

5			
6			
7			
8	ESE		Heavy squalls so that we were obliged to lower the main and fore yards.
9	SE		Topsail wind.
10			Drizzly.
11	S		Warped the small bower to ½ cable, put the yards back in their places.
12	SSW		Light wind, foggy.

{p. 148}

[91]

A baidar (Russ. baidára) is a large open skin boat able to accommodate a number of passengers and a considerable amount of freight. A baidarka (Russ. baidárka) is a small skin boat covered all over, except the round openings at the top to admit the paddler or paddlers (cf. Fig. 12). The baidar is related to the Eskimo umiak, the baidarka to the kayak. Baidars may be seen today in the Bering Sea and baidarkas in the Aleutian Islands. When the Russians first came in contact with the Aleuts the baidarkas were all of the "one-hatch" type, that is, large enough for one person. This type has almost entirely disappeared and has been succeeded by the "two-hatch" baidarka, and occasionally one may even see a "three-hatch" baidarka. These little boats are very light and strong, and the Aleuts are very skillful in handling them.

Sauer, who visited Unalaska in 1790, has left a full description of these skin boats: "The baidars, or boats, of Oonalashka, are infinitely superior to those of any other island. If perfect symmetry, smoothness, and proportion constitute beauty, they are beautiful; to me they appeared so beyond anything that I ever beheld. I have seen some of them as transparent as oiled paper, through which you could trace every formation of the inside, and the manner of the native's sitting in it; whose light dress, painted and plumed bonnet, together with his perfect ease and activity, added infinitely to its elegance. Their first appearance struck me with amazement beyond expression." (Martin Sauer: An Account of a Geographical and Astronomical Expedition to the Northern Parts of Russia . . . by Commodore Joseph Billings, London, 1802, p. 157.)

[<u>92</u>]

This was a form of greeting more or less common to all the natives of the northwest coast of America. Cook met with it in Nootka Sound. "On their first coming, they generally went through a singular mode of introducing themselves. They would paddle, with all their strength, quite round both ships, a Chief, or other principal person on the canoe, standing up with a spear or some other weapon in his hand and speaking, or rather hollowing, all the time." (James Cook: A Voyage to the Pacific Ocean, London, 1784, Vol. 2, p. 273.)

Khitrov's journal: "At 4:30 we heard shouts of human voices from the island alongside of which we were at anchor.

"At 6 o'clock two baidarkas were seen coming towards us, one man in each boat, and when they were within 50 fathoms of the ship they stopped and called in their own tongue, but our Chukchi and Koriak interpreters could not make out what they said nor could they make themselves understood when they shouted to them [the islanders], because they pointed to their ears and to the island. On the island people were also calling. One of the two men just mentioned paddled up close to the ship but not quite alongside. At the order of Captain Commander Bering we threw overboard a piece of board on which were tied a number of presents, namely, 5½ arshins of red material, 2 small mirrors, 2 strings of Chinese iron beads, 20 small copper bells and 5 [knives?]. The American received these things with pleasure and in return threw to us as a present two thinly shaped rods to one of which were tied bird's feathers and to the other bird's claws with feathers on them. The feathers we identified as those of the falcon. When we had taken these things they paddled away for the shore and called to us and pointed to the land. We lowered the longboat into the water for the purpose of going ashore. In the boat was sent, by the order of the Captain, Lieutenant Waxel, who took with him several members of the crew, (who were armed), a few presents, and Russian liquor. He was gone about two hours, returning at 8 o'clock and reporting to the Captain Commander that when he came to the island on which were the Americans he offered them presents but they would not take them. He offered one of the islanders a glass of liquor, but as soon as he tasted it he spat it out and returned the glass. The lieutenant allowed several of the men, among them being the interpreter, to land; but he himself remained in the boat which he anchored out a little distance from shore, for owing to the strong wind and submerged rocks near the beach it was dangerous to approach it. The Americans led the interpreter to their camp and gave him whale blubber, but when he attempted to leave them to return to the boat. nine of the Americans seized him and would not let him go, which shows that they regarded him as one of their own people even though he is a Kamchadal by origin. In order to free the interpreter an order was given to fire off several guns in the air, and when that was done the Americans fell down on the ground, letting go of the interpreter, who hurried to the boat. When our party was ready to leave the Americans seized the painter and started to haul the boat ashore. Seeing this, the order was given to cut the painter and leave the anchor and pull for the ship. In the drawing attached is given the position of the bay and the island [Fig. 11], and a sketch of the Americans and their hair-seal skin boats." (See Fig. 12, upper.)

בווין בעל מם של אולנס תל בוווים מוניום מואים לצובה שולם ממלקיים בוולמים Тороми бет жанаев астому внубые веть наберал наводнорено пом स्क्रविती । विक्रिय कार्य द्वार क्षेत्रावित क्षात्मित सरावित्व स्वामिक क्ष्मित тастов астоя вмись обрана наянаргоный америнанцы вазим во עוביבים מפעונים בבדום מפת עלמת בנון וואדדוסבים בי ביום מוופתו ספים לם ממצב דוקוחה ל לאוא מש מולף לתש בה עלעלע אמלל דווסנים צר מתוקאו משווים וום Порвей ввего дейвия сего ображам инстусном насодия потому морто наго 460 онд 6612 наментисной тркообы Гогдадетна для спобор हितारकारिया हर्षा निर्देश्य काल हरी प्रावमा सवन्ते वार्मा स्टार्म कार्या INN EOS Epalence Madel's amound of a managens warms unauters tomy molgass oct out opocounce reportues dome unse charter tulingue Sornes Torgade och one opoccumes mone doma use deurene les MEN TIPULIASANT OPPLUTTE RICAPS HOPBARTE PARENE HEOSEPARTUMTHA עודומנורו לפדוץ מנומנות דוסיסורנות בכלעו ביצור מנובם בכודייום ע לפנינים ביובים וושלבדוקליופו עונו ושעויום ואקליום בידוסיסיות ביבוש עסווםוו чествувты написованные триств.

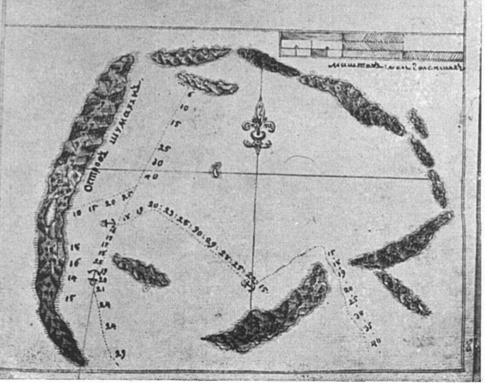



Fig. 11—Facsimile of a page of the log book of the <i>St. Peter</i> kept by Khitrov: end of entry of September 5, 1741. with map of the Shumagin Islands (for text, see opposite page, footnote 93).






Fig. 12—Upper: An Aleut in his *baidarka*, or one-hatch skin boat. From an unpublished drawing on the chart of the voyage of the *St. Peter*, by Waxel and Khitrov, 1744, in the Archives of the Hydrographic Section of the Ministry of Marine, Petrograd, No. 1940. Lower: A native of Unalaska in a *baidarka*. From a book of unpublished drawings of Alaskan scenes by Levashev, 1767-1768, in the Archives of the Hydrographic Section of the Ministry of Marine, Petrograd.

Н	K	W	С	L	
1		SSW			Light wind, fog.
2					
3		WSW			Topgallantsail wind; weighed anchor and tacked with a view to finding shelter from the wind. When we had come to 17 fathoms we took in the sail and let go the small bower anchor, bottom sandy, and payed out 3/4 cable. Seven baidarkas, one American in each, came near the ship, two of them quite close. The Captain Commander ordered that they be given an iron kettle and needles. They gave us two wooden hats, on one of which was fastened a small ivory image resembling a man.
4					
5					
6					
7		W/S			
8					
9					
10					
11		W			
12					
1					Light wind.
2					Cloudy.
3					
4					Began to heave in the cable.
5					
6			S		Heaved anchor and set the sails. <sup>[94]</sup>
7		W/S	SSE		Let out all the reefs in the topsails and got under way. having under us 18, 20, 23, 25, 30 fathoms.
8			S		
9		WSW			
10			S½E		
11					
12					Topsail wind, clear with passing clouds. At noon we were by cross bearings, from Shumagin Island, where we stood on the 30th, NW½N about 7 German miles.

			In 2	4 hours	From Vaua				
VC 1½	R	DK	DL	DiK	DiK DLo Lat.		DGM	R	Long.
By Dead Reckoning	SSE	28	S 26′	E 11	18′	54° 42′	3191/4	E4°51′N	35° 55′

[<u>94</u>]

Khitrov's journal: "Got under way."

# © September 7, 1741. After Midday

## <u>Key</u>

Н	K		W	С		L	
1	3	1/4	SW/W	S/E	1	1/4	Reef-topsail wind, clear with passing clouds; carrying lower and upper sails; SW swell.
2	3	1/4	WSW	S½E	1	1/4	Took two reefs in topsails.
3	3				1	1/4	
4	3	1/4			1	1/4	
5	3	1/4			1	1/4	Wind and weather as before.
6	3	3/4			1	1/4	
7	3				1	1/4	
8	3						Wind comes in gusts, moon and stars out.
9	2	3/4					
10	2	1/2	SW/W	SE½E	1	1/2	Westerly swell.
11	2	1/2			1	1/2	Hauled down staysails.
12	1 !	1/2	SW	SSE	1	1/2	Changeable wind, squalls, rain; furled topsails.
1	2	1/2	SW/W	S/E	3		
2	2		SW	SSE½E	3		Heavy passing clouds with squalls.
3	2	1/2	WSW	S	3		Stars out.
4	2	1/2			3		
5	1 3	3/4	W/S	S/W	1	1/4	
6	2	1/2			1	1/4	Set topsails.
7	3				1	1/4	Took three reefs in fore-topsail, hauled up topmast-staysails.
8	3	1/4		S½W	1	1/4	Reef-topsail wind, cloudy; lowered staysails.
9	3	1/2	WSW	S	1	1/4	
10	3				2		Undersail wind, squally; took three reefs in maintopsail, furled both topsails.
11	2	1/2			2		
12	1	3/4	_		2		

			In 24 h	nours			From Vaua			
VC 1½	R	DK	DL	DiK	DLo	Lat.	DGM	R	Long.	
By Dead Reckoning	S5°57′E	61	S 60.5'	E 6.3	11'	53° 42′	3221/4	E2°08′N	36° 06′	

## 3 September 8, 1741. After Midday

# <u>Key</u>

Н	K	W	С	L	
1	1 3/4	W	S/W <sup>1</sup> / <sub>2</sub> W	2 ½	Reef-undersail wind, clear with passing clouds, westerly swell; reefed foresail, furled foresail and mainsail, and hove to under main-staysail and trysail.
2	2			2 ½	Coming up to SW by W, falling off to SSW.
3	1 ½	W/N	SSW½W		
4	1 ½			5 ½	
5	1 ½	WNW	SW½S	5 ½	Heavy storm.
6	1 ½			5 ½	
7	1 ½			5 ½	Cloudy, air thick.
8	1 ½			5 ½	Stars out.
9	1 1/4				
10	1 1/4				Wind decreasing.
11	1 1/4	W/N	SSW½W		Coming up to SW, falling off to S by W.
12	1 1/4			5 ½	
1	1			6	Undersail wind, weather as before.
2	1			6	
3	1			6	
4	1				Topsail wind.
5	1 ½		SW/S	1 ½	Hoisted topsails, let out a reef in topsails.
6	2 3/4	WNW	SW½S	1 1/4	Hoisted topmast-staysails, set foresail and mainsail.
7	3	W/N	SW/S	1 1/4	Wind unsteady and in gusts.
8	2 ½			1 1/4	
9	2 3/4			1 1/4	
10	3			1 1/4	Clear with passing clouds.
11	2 3/4				
12	2 3/4		SW½S	1 1/4	Westerly swell.

		I	n 24 hou	ırs			From Vaua			
VC 1½	R	DK	DL	DiK	DLo	Lat.	DGM	R	Long.	
By Dead Reckoning	S/W2°37′W	39	S 37.7'	W 9	15′	53° 04′	3231/4	E0°24′N	35° 51′	

## 

## <u>Key</u>

Н	K		W	C	]	L	
1	2	3/4	W/N	SW/S			Topsail wind, cloudy; let out two reefs in topsails: carrying topsails, staysails, foresail, mainsail, and trysail.
2	2	1/4					
3	2	1/2	W	SSW	1	1/2	
4	2	1/2					
5	3		W/N	SSW½W	1	1/2	Wind comes in gusts, westerly swell.
6	2	3/4			1	1/2	
7	2	1/4		SW/S	1	1/2	
8	2				1	1/2	Topgallantsail wind, cloudy.
9	2			SSW½W	1	1/2	Took two reefs in topsails.
10	2				1	1/2	
11	1	1/4	W	SSW	1	1/2	Light wind, cloudy.
12	1	1/4			1	1/2	
1	1		W/S	S½W	2		Drizzly, rainy.
2	1		WSW	S½E	2		
3		3/4	SW	SSE	2		
4		1/2	SW/S	SE/S	2		Hauled down staysails.
5			No wind				Clewed up mainsail and trysail.
6			"				
7	2		ESE	W/S			Topgallantsail wind, weather as before.
8	2						Let out two reefs in fore-topsail.
9	3						Let out three reefs in main-topsail.
10	4	1/2					Reef-topsail wind, wet; took two reefs in fore-topsail, set trysail.
11	5	1/4					
12	5	1/2					

		In	24 ho	urs			From Vaua			
VC 1½	R	DK	DL	DiK	DLo	Lat.	DGM	R	Long.	
By Dead Reckoning	SW/W1°42′S	41.7	S 24'	W 34	55.8′	52° 40′	316¾	E0°38′S	34° 55′	

#### 의 September 10, 1741. After Midday

## <u>Key</u>

Н	K	W	С	L	
1	5 ½	ESE	WSW		Undersail wind, drizzly, rainy; carrying reefed topsails, foresail, and trysail.
2	5 1/2				
3	5	SE			
4	5	SE/S	SW/W	1 ½	Set mainsail and topmast-staysails.
5	2	S/E	S	1 1/2	
6	1 3/4	S	WSW	1 ½	Topgallantsail wind, weather as before, damp, heavy swell from SE.
7	2 1/4			1 ½	
8	2 1/4	S/E	SW/W	1 ½	
9	2 1/4			1 ½	Drizzly, wet.
10	2			1 ½	
11	1 ½	S	WSW	1 ½	Southerly swell.
12	1 3/4			2	
1	1 ½			2	Light wind, weather as before.
2	1 1/2			2	
3	1	S/W	W/S	1	
4	2 ½	SSW	W	1	Topgallantsail wind.
5	2			1	Let out two reefs in fore-topsail.
6	2 3/4			1	Set the jib.
7	2 3/4			1	Topsail wind, clear with passing clouds.
8	3 ½			1	
9	3 1/4	S	WSW	1 1/4	Southerly swell.
10	3 1/4			1 1/4	
11	2 ½			1 1/4	Wind decreasing.
12	2 3/4		WSW <sup>1</sup> / <sub>2</sub> W	1 1/4	Fog, wet.

		Iı	1 24 ho	urs				From Vaua		
VC 1½	R	DK	DL	DiK	DLo	Lat.	DGM	R	Long.	
By Dead Reckoning	W/N3°02′W	6.1	N 8.7′	W 60	98′	52° 49′	301½	E0°14′S	33° 17′	

# ♀ September 11, 1741. After Midday

# <u>Key</u>

Н	K		W	С	L	
1	3		S/W	W½S		Topsail wind, foggy, clear with passing clouds: carrying reefed topsails, foresail, mainsail, and staysails.
2	2 !	1/2				
3	3		SSW	W½N		Wind unsteady and in gusts.
4	3					
5	3 !	1/2				Reef-topsail wind.
6	3 3	3/4		W		
7	3		S/E	SW/W	1	
8	2 !	1/2	S	WSW		Topgallantsail wind, wet.
9	1 !	/4	S/E	SW/W	1	
10	1		ENE	SW		Light wind, weather as before.
11	2		NNE	SW/W		Sounded, but no bottom.
12	2 !	1/2				Topsail wind, cloudy.
1	3					Occasionally the stars are seen.
2	3 !	1/2	N			Let out two reefs in main-topsail.
3	3	3/4				Drizzly, wet.
4	4		NW/N			
5	5		NNW	WSW		Wind unsteady.
6	5 !	1/2	N			
7	5					Let out two reefs in fore-topsail.
8	5					
9	5					Strong reef-topsail wind.
10	5					
11	5		NNW			Drizzly.
12	5					Wet.

		Iı	1 24 ho	urs			From Vaua			
VC 11/4	R	DK	DL	DiK	DLo	Lat.	DGM	R	Long.	
By Dead Reckoning	W/S5°13′W	83.7	S 8.8'	W 83	140′	52° 40′	2831/4	E0°43′S	30° 57′	

## ħ September 12, 1741. After Midday

# <u>Key</u>

Н	K	W	С	L	
1	3 3/4	N	WSW	1	Topsail wind, drizzly, wet; carrying topsails, staysails, foresails, mainsail, and trysail.
2	3 ½			1	
3	3	NNW		1	
4	1 ½	NW	SW/W	1	Northeasterly swell.
5	3	NNW	WSW	1	
6	2 ½			1	Topgallantsail wind, cloudy.
7	1 3/4			1	
8	1				Light wind, weather as before.
9	3/4				Northerly swell.
10		Calm			Cloudy.
11	1 ½	W/S	S½W	1	Took two reefs in topsails.
12	2			1	
1	2 ½		S/W	1	
2	2			1	Weather as before, moon and stars out.
3	1 ½	WSW	S	1	
4	2	W	SSW	1	Heavy clouds from the west.
5	2			1	
6	2	W/S	S/W	1	Topgallantsail wind.
7	1 3/4		S½W	1	Changeable wind, cloudy.
8	2 3/4	WSW	S½E	1	Clear with passing clouds.
9	1 ½	SW/W	NW½W	1	Let out second reef in topsails, tacked to port.
10	2			1	
11	2			1	Topgallantsail wind.
12	2	WSW	NW	1	Cloudy, wet.

		In 2	From Vaua						
VC 11/4	R	DK	DL	DiK	DLo	Lat.	DGM	R	Long.
By Dead Reckoning	SW/W3°06′W	31½	S 16'	W 27	44′	52° 24′	276¾	E1°34′S	30° 13′

Н	K	W	С	]	L	
1	1	SW/W	NW½W	1	1/2	Topgallantsail wind, cloudy, wet; came about on the starboard tack.
2	1	W	SSW	1	1/2	
3	1/4			3		
4	1/4			3		Drizzly, wet.
5	1	SW/W	S/E	1	1/2	Light wind.
6	2 3/4		S/E½E	1		
7	1	WSW	NW½W	1	1/2	Came about on the port tack.
8	1/2	SW/W	NW/W <sup>1</sup> / <sub>2</sub> W			Cloudy.
9	1 ½			1		Moon out; took two reefs in topsails.
10	2			1		Topgallantsail wind.
11	2 1/4			1		
12	2		NW/W			
1	1 ½		S/E	1	1/2	Made the starboard tack.
2	1 1/4		S/E½E	1		
3	1	SW	SSE	2		
4	1			2		
5	1/2		WNW	3		
6	1/2			3		Light wind.
7	3/4	S	WSW <sup>1</sup> / <sub>2</sub> W	1	1/2	Let out second and third reefs in topsails.
8	3/4			1	1/2	
9	2 3/4	S/E	WSW			Topgallantsail wind.
10	3 1/4					Clear with passing clouds.
11	3 1/4					
12	3 3/4					Topsail wind, weather as before. <sup>[95]</sup>

		In 2	From Vaua						
VC 11/4	R	DK	DL	DiK	DLo	Lat.	DGM	R	Long.
By Dead Reckoning (Yushin)	W/S6°29′W	18.3	S 1.5'	W 18	28.8′	52° 23′	2721/4	E1°38′S	29° 44′
By Observation (Khitrov)	SW/S2°38′W	29.8	S 24'	W 17.7	28.8′	52° 01′	2711/4	E2°48′S	29° 35′

[<u>95</u>]

As indicated in the 24-hour summary, Khitrov's journal gives latitude by observation 52° 01′. This value has been used on the chart (<u>Pl. 1</u>).

# © September 14, 1741. After Midday

## <u>Key</u>

Н	K	W	С	I	,	
1	4 ½	SSE	WSW			Topsail wind, clear with passing clouds.
2	5					
3	5 1/4					Let out a reef in main-topsail.
4	5 3/4					Took three reefs in main-topsail.
5	5	S/E				Reef-topsail wind, drizzly, wet.
6	4					
7	2 1/4	SSW	W	1		Topsail wind; reefed mainsail; foggy, wet.
8	1 3/4	WSW	NW	1	1/2	
9	2			1	1/2	Clear with passing clouds.
10	1 1/4		WN½N	1	1/2	
11	1/2	W	S½E	2		Light wind and unsteady; came about on the
						starboard tack.
12	1 ½		S/W <sup>1</sup> / <sub>2</sub> W	2		
1	1/2	W/N	SW/S	2		Clear with passing clouds.
2	1 1/4					Let out two reefs in topsails.
3	3	WNW	SW		1/2	Topsail wind, wet.
4	3 ½				1/2	
5	3 ½				1/2	Hauled down jib; westerly swell.
6	3 1/4				1/2	
7	2 3/4	NW/W	SW/W		1/2	Reef-topsail wind, cloudy.
8	3 1/4	NW	SW/W <sup>1</sup> / <sub>2</sub> W	1		Took second reef in topsails.
9	2 3/4	NW/W	SW/W	1	1/2	Clear with passing clouds.
10	2 ½	NW	WSW	1	1/2	Took third reef in topsails.
11	2 ½			1	1/2	Reefed foresail, furled fore-topsail.
12	2 1/4			2		Gale; furled main-topsail.

		In	From Vaua						
VC 11/4	R	DK	DL	DiK	DLo	Lat.	DGM	R	Long.
By Dead Reckoning	WSW5°52′W	60	S 17'	W 57.6	92′	52° 06′	258	E2°40′S	28° 12′

Н	K	W	С	L	
1	2	NW	WSW½S	2 ½	Reef-undersail wind, clear with passing clouds; hauled down staysails: squally; furled foresail, hove to under mainsail and trysail; coming up to W, falling off to SW by W.
2	2 ½			2 ½	
3	1 ½	NW/N	WSW <sup>1</sup> / <sub>2</sub> W	2 ½	
4	1 1/2			5	
5	1 ½			5	
6	1 1/2			5	Lowered the foreyard.
7	1 1/4				Stormy.
8	1 1/4			5 ½	Furled main-staysail.
9	1 1/4			5 ½	
10	1 1/4			5 ½	Clear with passing clouds.
11	1 1/4			5 ½	At times light rain.
12	1 1/4				
1	1				Wind decreasing.
2	1			6	
3	1			6	Stars out.
4	1			6	Chilly, damp.
5	1 1/2				Undersail wind; hauled up foreyards.
6	3/4	NW	WSW	3	Set foresail and mainsail.
7	1 ½			3	
8	1/2			3	Sun shining.
9	2		WSW½S	2 ½	Topsail wind, cloudy; set main-topsail and let out two reefs.
10	1 ½			2 ½	Set fore-topsail reefed.
11	2		WSW	2	
12	2 ½			2	Northwesterly swell. Took an observation: zenith distance 52° 20′, declination of the sun 1° 06′, latitude 51° 14′.

			In 24 h	From Vaua					
VC 11/4	R	DGM	R	Long.					
By Observation	SSW1°28′S	56	S 52'	W 20	32'	51° 14′	2561/4	E5°36′S	27° 40′

## 

# <u>Key</u>

Н	K	W	С	L	
1	2	WNW	SW½W	1 ½	Topsail wind, clear with passing clouds; let out a reef in fore-topsail.
2	2 ½			1 ½	
3	2		SW	1 ½	Sea running from NW; carrying topsails, staysails, foresail, mainsail, and trysail.
4	2 ½			1 ½	
5	1 3/4			1 ½	Topgallantsail wind, weather as before.
6	1 ½			1 ½	
7	1 ½	W	SSW	1 ½	Took three reefs in fore-topsail.
8	1 ½	WSW	S	1 ½	
9	1		NW		Light wind, made the port tack.
10	1 ½	SW	WNW	2	Drizzly, clear.
11	2 1/4	SW/S	W½N		
12	1 1/4			1 ½	
1	1 ½	SSE	W/S		Let out two reefs in fore-topsail.
2	2				
3	3 ½	ESE			Let out a reef in main-topsail.
4	4 ½				Topsail wind, drizzly.
5	4 ½				
6	4 3/4	SE			
7	5 1/4				Reef-topsail wind, weather as before. <sup>[96]</sup>
8	5 3/4	SE/S			Let out a reef in foresail, set jib.
9	5 ½	SSE			
10	3 ½	SW/S	W/N		Topsail wind.
11	3 3/4	SW	WNW	1/2	Took reef in main-topsail.
12	4 ½	SW/W	WNW½N		Reef-topsail wind, drizzly.

			I	n 24 hou	From Vaua				
VC 11/4	R	DK	DL	DiK	DGM	R	Long.		
By Dead Reckoning	W	60	0′	W 60	96′	51° 14′	2411/4	E5°57′S	26° 04′

## 의 September 17, 1741. After Midday

## <u>Key</u>

_					
Н	K	W	С	L	
1	4	SW	NWN½N	1	Reef-topsail wind, drizzly, rain.
2	3 3/4	SW/W	NW/W	1	Took second and third reef in topsails.
3	3	WSW	NW	1	Hauled down jib.
4	3 3/4	SW	WNW½N	1	Let out reef in topsails.
5	3 1/4		WNW	1	
6	4	SW/S	W/N	1	
7	3 ½	SW	WNW	1	Took third reef in topsails and in foresail.
8	3 3/4			1	
9	3 ½	SW/W	NW/W	1	Reef-topsail wind, drizzly, clear with passing showers.
10	4			1	
11	3 3/4		NW/W <sup>1</sup> / <sub>2</sub> W	1	Wind comes in gusts.
12	2 ½	WSW	NW	1	Rain, southwesterly swell; tacked to starboard.
1	2 3/4		S	2	
2	2 1/4	W/S	S/W	2	Heavy rain; let out a reef in main-topsail.
3	1 ½	W	SSW	2	
4	1 3/4	W/N	SSW½W	2	Topsail wind; let out two reefs in main-topsail.
5	1 ½			2	
6	1 ½			2	Let out a reef in fore-topsail.
7	2		SW/S	2	Topgallantsail wind, cloudy.
8	1 ½			2	Heavy sea, light rain.
9	2	W	SSW	2	Let out third reef in main-topsail and second in fore-topsail.
10	1 1/4			2	
11	2 1/4	W/N	SW/S	2	Wind freshening; took first and second reefs in main- topsails and second and third reefs in fore-topsail.
12	1 3/4	W	SSW½W	2	

		In	From Vaua						
VC 11/4	R	R	Long.						
By Dead Reckoning	WNW1°03′N	33	N 13'	W 30	48′	51° 27′	2331/4	E5°21′S	25° 16′

# ♀ September 18, 1741. After Midday

## <u>Key</u>

Н	K	W	С		L	
1	2	WNW	SW	1	3/4	Strong reef-topsail wind, westerly swell; carrying reefed topsails, foresail, mainsail, trysail, and staysails.
2	1 3/	1		1	3/4	
3	2 1/	1		1	3/4	
4	2 1/	NW/W	SW/W	1	1/2	Took three reefs in topsails.
5	3 1/	1		1	1/2	
6	2 3/	NW	WSW	1	1/2	
7	2		WSW½S	1	3/4	Hauled down fore-topmast-staysail.
8	2			2	1/4	Gale, heavy passing clouds.
9	1 1/	2		2	1/4	Wet; furled fore-topsail.
10	1 3/	1		2	1/4	Wind decreasing, air chilly.
11	1 3/	NW/W	SW/W	2	1/4	Hauled up fore-topmast-staysail.
12	1 3/	1		2	1/4	
1	1 3/	WNW	SW	2	1/4	Set fore-topsail.
2	1 3/	w/N	SW/S	1	3/4	
3	2			1	3/4	Topsail wind.
4	2	W	SSW½W	1	3/4	
5	2 1/	2	SSW	1	3/4	Let out a reef in main-topsail.
6	2	W/S	S/W	1	3/4	At the end of the hour we made the port tack.
7	2	WSW	NW½N	1	1/2	
8	2 1/	w/S	NW/N	1	1/2	Topsail wind.
9	3 1/	2		1	1/2	[97]
10	3 1/	WSW	NW½N	1	1/2	Reef-topsail wind.
11	3 1/	2		1	1/2	Drizzly.
12	3		NW	1	1/2	Wind comes in gusts.

		In	From Vaua						
VC 11/4	R	DK	DL	DiK	DLo	Lat.	DGM	R	Long.
By Dead Reckoning	WSW1°19′W	27	S 10'	W 25.6	41′	51° 17′	227½	E6°07′S	24° 35′

## ħ September 19, 1741. After Midday

# <u>Key</u>

Н	K	W	С	L	
1	3 1/4	WSW	NW	2	Reef-topsail wind, squally, drizzly; took three reefs in main-topsail.
2	2		NW½N	2	
3	2 ½			2	Squally; furled topsails; heavy westerly swell.
4	1 1/4	W/S	NW/N	3	
5	1 ½	W/N	SW/S	3	Topsail wind and unsteady: came about on starboard tack, set topsails reefed.
6	1 ½	WNW	SW	3	
7	1 ½		SW½S	3	Gale, cloudy.
8	1 ½	W/N	SW/S	3	
9	3/4	W	SSW	6	Furled topsails and lowered sails, hove to under trysail and main-staysail; coming up to SW by S, falling off to S by W.
10	1			6	
11	1			6	
12	1	W/N	SW/S	6	Coming up to SW. falling off to SSW.
1	1	WNW	SW½W	6	Coming up to WSW, falling off to SW by S.
2	1			6	Clear with passing clouds.
3	1	NW	SW/W <sup>1</sup> / <sub>2</sub> W	6	
4	1			6	Coming up to W by S, falling off to SW.
5	1			6	Reef-topsail wind, cloudy.
6	1 ½		WSW	2	Set foresail and mainsail.
7	2 ½			1 ½	Set topsails and let out a reef in them.
8	2 ½			1 ½	
9	2 ½	NW/N	W/S	1 ½	Reef-topsail wind, cloudy.
10	3 1/4	NW	WSW	1 1/4	
11	3 ½			1 1/4	Clear with passing clouds.
12	3			1 1/4	

		In 2		From Vaua					
VC 11/4	R	DK	DL	DiK	DLo	Lat.	DGM	R	Long.
By Dead Reckoning	SW/W0°04′W	21.5	S 12'	W 18	28′	51° 05′	2243/4	E6°58′S	24° 07′

## <u>Key</u>

Н	K	W	С	L	
1	3	NW	WSW	1 ½	Topsail wind, cloudy.
2	2 3/4			1 ½	Let out two reefs in topsails.
3	3	NW/W	SW/W	1 ½	At the order of the Captain Commander there were shifted from the hold aft to the bow 31 sacks of provisions and 3 jacks because the bow was not sufficiently down in the water.
4	3			1 ½	
5	2 3/4			1 ½	
6	3 1/4			1 ½	
7	2 ½	NW/W	WSW½S	1 ½	Gusts of wind and rain.
8	2			1 ½	Topgallantsail wind, heavy passing clouds from the west.
9	3	NW/W	SW/W	1 ½	Took two reefs in topsails.
10	3	NW	WSW½S	1 ½	Light topsail wind.
11	2 ½	NW/W	SW/W	1 ½	In the south was seen something that looked like flashes of lightning.
12	2 ½		SW½W	1 ½	
1	2 3/4		SW/W	1 ½	Chilly, clear.
2	2 3/4			1 ½	Squally and rainy.
3	3	NW	WSW	1 ½	
4	3			1 ½	
5	3 1/4		WSW½S	1 ½	
6	3		WSW½W	1 ½	Let out two reefs in main-topsail.
7	3			1 ½	
8	3			1 ½	Sunshine.
9	2 3/4	NW/N	W/S	1 3/4	13 men on the sick list.
10	2	NNW	W	1 3/4	
11	2	NW/N	W/S	1 3/4	Topsail wind, cloudy.
12	2	NW	WSW½W	1 3/4	Clear with passing clouds.

		In 2	·		From Vaua	·			
VC 11/4	R	DK	Lat.	DGM	R	Long.			
By Dead Reckoning	SW/W4°47′W	62	S 30'	W 55	85′	50° 35′	213½	E/S1°53′E	22° 42′

### C September 21, 1741. After Midday

### <u>Key</u>

Н	K	W	С	L	
1	1 ½	NW/N	W/S	1 ½	Topsail wind; let out three reefs in main-topsail; air thick.
2	2 ½		WSW <sup>1</sup> / <sub>2</sub> W	1 ½	
3	2 3/4	NW	WSW	1 ½	Wind in gusts.
4	2 ½		SW/W <sup>1</sup> / <sub>2</sub> W	1 ½	Heavy westerly swell.
5	2 1/4		WSW	1 ½	
6	2 ½			1 ½	Took one and two reefs in main-topsail, a second reef in fore-topsail.
7	2	NW/N	WSW³/4W		
8	2 1/4			1 3/4	
9	2			1 3/4	Light wind, clear with passing clouds.
10	1			1 3/4	
11	3/4			1 3/4	
12	3/4	NNW	W	1 3/4	Let out the second and first reefs in main-topsail, hoisted jib.
1	1/2	NW/N	WSW	2	
2		No wind			Clewed up trysail, hauled down topsails and staysails because there was no wind.
3		"			
4		"			
5		"			Northwesterly swell.
6		"			
7		"			
8		66			Unbent trysail because it needed repairing and in its place bent on another.
9		"			
10		"			13 men on the sick list.
11		"			
12	3	S/W	W/N		Topsail wind; set topsails, staysails, and lower sails.

			In 24		From Vaua				
VC 11/4	R	DK	DL	DGM	R	Long.			
By Dead Reckoning	W/S5°0′S	25	S 7'	W 24	37'	50° 28′	208½	E/S1°10′E	22° 05′

### 3 September 22, 1741. After Midday

## <u>Key</u>

Н	K		W	С	]	L	
1	1	3/4	S	W/N			Topgallantsail wind, clear with passing clouds.
2	1	1/4					
3	1		SE				Let out three reefs in fore-topsails.
4		3/4					
5		3/4	ENE				Hauled down staysails and jib, clewed up mainsail and trysail.
6	1	1/4					
7	1	1/4					
8	1	1/4					Took two reefs in fore-topsail and one in main-topsail.
9	1	1/4	NNE				Set mainsail, trysail, and staysails.
10	1						
11	1	1/4	N				
12		3/4					Light wind.
1	2		N/W				
2	1	1/2					
3	1	1/2	NNW	W	1		Hoisted jib, let out a second reef in fore-topsail.
4	1	1/2			1		Moon and stars out.
5	2	1/4	NW	SW/W <sup>3</sup> / <sub>4</sub> W	1		Chilly and damp.
6	2	1/4			1		Let out third reef in main-topsail.
7	3		WNW	SW½W	1		
8	2	1/4			1		Topsail wind, squally.
9	2	1/2	NW/W	SW/W	1	1/4	Took a reef in main-topsail.
10	2	3/4	NNW	W	1	1/4	
11	2	3/4			1	1/4	Hauled down jib; reef-topsail wind.
12	2	1/2	NW/N	W/S	1	1/4	Took second reef in fore-topsail. <sup>[98]</sup>

			I	n 24 hours	From Vaua				
VC 11/4	R	DK	DL	DiK	DLo	Lat.	DGM	R	Long.
By Dead Reckoning	200	E/S0°44′E	21° 08′						

[<u>98]</u>

Khitrov's journal gives latitude by observation  $50^{\circ}$  27'. The noon position for this day is therefore indicated on the chart (Pl. 1) as based on observation.

### ♥ September 23, 1741. After Midday

# <u>Key</u>

Н	K	W	С	Ι	_	
1	2 3/4	NW/N	W/S	1	1/2	Topsail wind, clear; carrying reefed topsails, staysails, and lower sails.
2	1 3/4	NW	WSW	1	1/2	
3	2			1	1/2	Westerly swell, reef-topsail wind.
4	2 1/4		SW/W <sup>1</sup> / <sub>2</sub> W	1	1/2	
5	3	WNW	SW½W	1	1/2	
6	2 1/4			1	1/2	Took a second reef in main-topsail.
7	2		SW	1	3/4	
8	2			1	3/4	Came about with the wind and made the port tack.
9	1 3/4	W	NNW½W	2		
10	1 3/4			2		
11	2 1/4	WSW	NW½N	1	1/2	Took three reefs in topsails.
12	2 ½			1	1/2	
1	2	SW/W	NW/W			Furled topsails; wind freshening.
2	2			2	1/2	Squally.
3	1 ½		NW½W	2		Set the main-topsail reefed; reef-topsail wind.
4	1 3/4	SW	NW/W <sup>1</sup> / <sub>2</sub> W	2		
5	1 3/4	SW/W	NW/W	2		Set fore-topsail.
6	2 ½			1	3/4	
7	1 1/4		NW/W <sup>1</sup> / <sub>2</sub> W	1	3/4	Topsail wind.
8	2 ½			1	3/4	Drizzly.
9	1 3/4		NW/W	1	3/4	
10	2			1	3/4	Wind freshening.
11	2 ½		NW/W <sup>1</sup> / <sub>2</sub> W	1	3/4	Undersail wind.
12	2 ½		_			Heavy swell from SW; furled topsails.

		I	n 24 ho	From Vaua					
VC 11/4	R	DK	DL	DiK	DLo	Lat.	DGM	R	Long.
By Dead Reckoning	NW6°11′W	30	N 19′	W 23.5	37'	50° 47′	192¾	E/S14°06′E	20° 31′

#### 의 September 24, 1741. After Midday

# <u>Key</u>

Н	K	W	С	L	
1	1 3/4	SW	NW/W½W	2 ½	Strong undersail wind, drizzly, wet; furled foresail and mainsail, hove to under the main-staysail and trysail; coming up to W½N, falling off to NW.
2	1 ½	SW/S	NW/W <sup>3</sup> / <sub>4</sub> W	5 ½	
3	1 ½			5 ½	
4	1 ½			5 ½	Gale.
5	1 ½	WSW	NW <sup>1</sup> / <sub>4</sub> N	5 ½	By the will of God died of scurvy the grenadier Andrei Tretyakov.
6	1 ½			5 ½	Coming up to NW by W, falling off to NNW.
7	1 1/4		NW½N	6	
8	1 1/4			6	Wind going down a little.
9	1 1/4			6	
10	1 1/4			6	Drizzly.
11	1 1/4			6	
12	1 1/4			6	
1	1 1/4			6	Undersail wind.
2	1 1/4			6	
3	1	W	NNW½W	3 ½	Set foresail, mainsail, hauled down staysail.
4	2 1/4			1 3/4	Set main-topsail with three reefs in it.
5	2			1 3/4	
6	2			1 3/4	
7	3			1 ½	Set fore-topsail with three reefs.
8	2 ½			1 ½	Hauled up topmast-staysails.
9	3			1 ½	Reef-topsail wind, cloudy.
10	2 3/4	W/S	NW/N	1 1/4	Let out reef in topsails.
11	2 3/4			1 1/4	Lowered the dead body into the sea.
12	3 ½	WSW	NW	1 1/4	Clear with passing clouds. <sup>[99]</sup>

			In 24 ho		From Vaua				
VC 11/4	R	DK	DL	DiK	DLo	Lat.	DGM	R	Long.
By Dead Reckoning	N/E1°06′E	40.7	N 39.7'	E 8.7	14′	51° 27′	199¾	E6°30′S	20° 45′

<u>[99]</u>

Khitrov's journal gives latitude by observation  $51^{\circ}$  30'. The noon position for this day is therefore indicated on the chart (Pl. 1) as based on observation.

## ♀ September 25, 1741. After Midday

Н	]	K	W	С	]	L	
1	2	3/4	WSW	NW	1	1/4	Topsail wind, clear with passing clouds; let out two reefs in main-topsail.
2	3	1/4			1	1/4	
3	2	1/2	SW/W	NW/W	1	1/4	Sighted land W by S and ENE about 7 miles. We take them to be islands, [100] and between these islands are other islands. On the land in sight there is a high snow-covered volcano WNW½N 12 German miles. [101] We think the volcano is on the American mainland. [102]
4	2	1/2	SW	SSE	1	1/2	Sounded but did not find bottom, made the starboard tack.
5	2	1/4	SW/S	SE½S	1	1/2	
6	2	1/4	S/W	SE/E½E	1	1/2	
7	2	3/4	S/E	E/S	1	1/2	Took two reefs in main-topsail.
8	3	1/2			1	1/4	Undersail wind, drizzly, wet; we were obliged to carry topsails because of the land sighted in the far distance.
9	3	1/4	S	ESE	1	1/4	
10	3	1/4		SE/E½E	1	1/4	Took three reefs in topsails.
11	2	3/4	S/W	SE/E	1	1/4	
12	2	1/4		SE/E½E	1	1/4	Heavy rain.
1	2	3/4			1	1/4	
2	2	1/2		SE/E³/4E	1	1/4	Squally, rainy, gale blowing; furled topsails.
3	2	1/2	S	ESE	1	3/4	
4	2				1	3/4	
5	1	3/4			3		Strong undersail wind and a heavy swell.
6	1	3/4			3		
7	1	3/4			3		Clear with passing clouds; looked for land from the main-topmast but did not see any though we could see 5 or 6 German miles away.
8	1	3/4	S/W	SE/E	2	1/2	
9	2		S	ESE	2	1/2	
10	2	3/4	S/W	SE/E	2	1/2	
11	3		S	ESE	2	1/2	
12	2	1/2		SE/E½E	2	1/2	Wind freshening, heavy swell.

		]	In 24 ho		From Vaua				
VC 11/4	R	DK	DGM	R	Long.				
By Dead Reckoning	ESE8°07′E	40.5	S 10.4′	E 34.3	62.7′	51° 17′	202½	E6°53′S	21° 48′

- [100] Probably Adak and Atka Islands.
- [101] Probably the volcano on Great Sitkin Island.
- [102] Khitrov's journal: "Sighted land, W point W by S, and E point ENE about 8 miles, which seems to be an island; a snow-covered mountain, which we think is on the mainland, WNW½N 12 German miles."

## ħ September 26, 1741. After Midday

# <u>Key</u>

Н	K	W	С	I	,	
1	2 1/4	SW	SSE½E	3		Reef-undersail wind, squally; carrying foresail, mainsail reefed, and trysail.
2	2			3		
3	1 3/4			3		
4	1 3/4			3		
5	2			3		Heavy storm.
6	2			3		Furled foresail and mainsail, hauled up main-staysail, and hove to.
7	1 3/4	W	SSW	5	1/2	
8	1 3/4			5	1/2	
9	1 3/4			5	1/2	
10	1 3/4			5	1/2	Wind going down a little, drizzly and chilly.
11	1 ½			6		
12	1 ½			6		
1	1 ½			6		
2	1			6		
3	1			6		
4	1 ½			3		Set foresail and mainsail, lowered main-staysail.
5	1 3/4	W/S	S/W	3		Reef-topsail wind, set reefed topsails with all reefs in them.
6	1 1/4		S	2		
7	1 1/4			2		
8	1 ½	SW/W	S/E½E	2		16 men on the sick list.
9	1 3/4	SW	SSE¼E	1	1/2	
10	2			1	1/2	Reef-topsail wind, cloudy.
11	2 ½	SW/S	SE/S	1	1/2	
12	2 3/4			1	1/2	

		I	n 24 h	From Vaua					
VC 11/4	R	DK	DL	DiK	DLo	Lat.	DGM	R	Long.
By Dead Reckoning	SE/S0°04'S	49	S 34'	E 22.6	36.7′	50° 43′	210½	E/S2°18′S	22° 25′

## ☼ September 27, 1741. After Midday

#### <u>Key</u>

Н	K	W	С	L	
1	2 3/4	SSW	SE	1 ½	Topsail wind, cold, cloudy; carrying reefed topsails, staysails, and lower sails.
2	2 3/4		SE½E	1 ½	
3	2 3/4			1 ½	Took three reefs in topsails.
4	2 3/4			1 1/2	Lowered staysails.
5	2 ½	S/W	SE/E	3	Gale, squalls, heavy swell; furled topsails.
6	1 3/4			3	
7	1 3/4			3	
8	1 ½			3	Wind going down a little.
9	1 ½	SSW	SE	3 1/4	Reef-topsail wind, cold.
10	1 ½			3 1/4	
11	1 ½			3 ½	Rain.
12	1 ½	SW	SSE	3 1/4	Shifting winds, drizzly.
1	1 1/4		SSE½E	3 1/4	
2	1 3/4	SSW	SE	3 1/4	
3	2	SW/S	SE/S	3	Squally, stars out.
4	2 1/4			3	Set topsails with three reefs in them.
5	2 1/4	SW	SSE½E	1 ½	
6	2 3/4			1 ½	Strong reef-topsail wind, cold.
7	3			1 ½	
8	2 1/4			1 ½	Furled fore-topsail; clear with passing clouds; furled main-topsail
9	1 3/4			5 ½	Heavy storm; furled foresail and mainsail; hauled up main-staysail, and hove to.
10	1 3/4			5 ½	Coming up to S by E, falling off to SE.
11	1 3/4			5 ½	Strong gale blowing, heavy sea running, clear with passing clouds; carrying trysail and main-staysail.
12	1 3/4			5 ½	

		In	24 ho	From Vaua					
VC 11/4	R	DK	DL	DGM	R	Long.			
By Dead Reckoning	SE/E2°23′E	46.7	S 24'	E 40	60.4′	50° 19′	221¾	E/S1°11′E	23° 25′

## © September 28, 1741. After Midday

### <u>Key</u>

Н	K	W	С	L	
1	2	WSW	S½E	5 ½	Heavy storm, clear with passing clouds; carrying main- staysail and trysail.
2	2			5 ½	
3	2			5 ½	
4	2			5 ½	Coming up to S by W, falling off to SSE.
5	2			5 ½	Wet.
6	2			5 ½	
7	2		S	5 ½	Lowered fore and main yards on account of the storm.
8	2			5 ½	
9	2			5 ½	Squalls, rain and hail.
10	2			5 ½	Coming up to SSW, falling off to SSE.
11	2			5 ½	
12	2			5 ½	Stars out, chilly.
1	2	W/S	S½W	5 ½	Coming up to SSW, falling off to S by E.
2	2	W	S/W1/2W	5 ½	Coming up to SW by S, falling off to S.
3	2			5 ½	
4	2	W/N	SSW½W	5 ½	Coming up to SW, falling off to S by W.
5	2		SSW¹⁄4W	5 ½	Coming up to SW by S, falling off to S½E.
6	2			5 ½	
7	2			5 ½	
8	2			5 ½	
9	2		SSW	5 ½	Coming up to SW, falling off to S.
10	2			5 ½	Heavy storm, occasional rain.
11	2			5 ½	
12	2	_		5 ½	Carrying main-staysail and trysail.

		I	n 24 hoi		From Vaua				
VC 11/4	R	DK	DL	DiK	DLo	Lat.	DGM	R	Long.
By Dead Reckoning	SE/S4°48′E	46.5	S 36.6′	E 29.2	46′	49° 42′	231¾	E/S0°42′S	24° 11′

# 3 September 29, 1741. After Midday

## <u>Key</u>

Н	K	W	С	I	L	
1	2	W/N	SSW	5	1/2	Heavy storm, squalls, rain, and hail.
2	2			5	1/2	
3	2			5	1/2	Carrying trysail and main-staysail.
4	2			5	1/2	
5	2			5	1/2	Coming up to SW, falling off to S.
6	1 3/4			5	1/2	Heavy clouds overhead, chilly, clear with passing clouds.
7	1 3/4			5	1/2	
8	1 3/4			5	1/2	
9	1 3/4			5	1/2	At times the wind comes in gusts.
10	1 3/4			5	1/2	Clear with passing clouds.
11	1 3/4			5	1/2	Occasional rain.
12	1 3/4			5	1/2	Strong reef-undersail wind, weather as before.
1	1 ½	WNW	SSW¹/4W	5	1/2	
2	1 ½			5	1/2	
3	1 ½			5	1/2	Coming up to SW1/2W, falling off to S.
4	1 ½			5	1/2	Squalls.
5	1 1/4	W	S/W1/4W	6		Undersail wind, clear with passing clouds.
6	1 1/4			6		
7	1 1/4			6		Coming up to SW by S, falling off to S½E.
8	1 1/4			6		Clear with passing clouds.
9	1	W/S	S	5	1/2	Wind going down; set mainsail, hauled down staysail.
10	1			5	1/2	Coming up to SSW, falling off to SSE.
11	1			5	1/2	Wind in gusts, heavy passing clouds.
12	1	W	S½W	5	1/2	Coming up to SSW½W, falling off to SE½E; heavy swell from W.

		]	In 24 ho		From Vaua				
VC 11/4	R	DK	DL	DiK	DLo	Lat.	DGM	R	Long.
By Dead Reckoning	SSE6°08′E	36	S 31.5′	E 17.2	26′	49° 11′	238½	E/S2°16′S	24° 37′

## <u>Key</u>

Н	K	W	С	]	Ĺ	
1	1	SW/W	SSE½E	5	1/2	Topsail wind, cloudy; carrying mainsail and trysail.
2	1			5	1/2	
3	1			5	1/2	Wind tore the catharpings of the shrouds on the right side of the two main shrouds, on which we made a shroud with knob.
4	1			5	1/2	
5	1			5	1/2	
6	1			5	1/2	Westerly swell.
7	3/4			5	1/2	Wind going down.
8	3/4			5	1/2	Weather as before; from noon until midnight we laid the course on the average between coming up to and falling off to the wind.
9	3/4	SW/S	SE¼E	5	1/2	
10	3/4			5	1/2	
11	3/4	S	ESE	5	1/2	
12	3/4	SW	SE/S	5	1/2	
1	1 ½	SSE	SW	2	1/2	Undersail wind; set foresail, made the port tack, set mainsail.
2	2			2	1/2	
3	2 1/4			2	1/2	
4	2 ½			2	1/2	Reef-undersail wind, squalls, wet.
5	4	SW/S	SW½S	1		
6	5		SW/S	1		Heavy storm, rain and squalls.
7	1 1/4	SE	SW¹/4W	6	1/2	Furled foresail and mainsail, hove to under trysail; coming up to SW by S, falling off to S by W½W.
8	1 1/4			6	1/2	
9	1 ½		SW/S	6	1/2	Coming up to S by W, falling off to SW by W.
10	1 ½			6	1/2	Because of the gale the fore and mainyards were lowered to half-mast.
11	1 3/4	S/W	W	6	1/2	Reefed trysail.
12	1 3/4			6	1/2	Terrific storm and squall.

			Iı	1 24 hou	From Vaua				
VC 11/4	R	DK	DL	DiK	DLo	Lat.	DGM	R	Long.
By Dead Reckoning	W	11	0′	W 11	236	E/S2°25′S	24° 20′		

#### 의 October 1, 1741. After Midday

# <u>Key</u>

Н	K	W	С	L	
1	2	SSW	W	6 ½	Frightful storm, heavy squalls, waves washing over the deck.
2	2			6 ½	
3	2			6 ½	
4	2			6 ½	Clear with passing clouds.
5	2	SW/S	W½N	6 ½	Heavy clouds, squalls.
6	2			6 ½	
7	2	SW	WNW³/4W	6 ½	
8	2			6 ½	Terrific storm and great waves.
9	2			6 ½	
10	2			6 ½	
11	2			6 ½	Heavy rain.
12	2			6 ½	Drizzly.
1	2			6 ½	
2	2		WNW½W	6 ½	
3	2			6 ½	
4	2			6 ½	Heavy clouds, wet, stormy; one of the lanyards to the main shroud on the left side tore loose; also the main-topmast stay, which we repaired.
5	2	SW/S	NW/W <sup>1</sup> / <sub>2</sub> W	6 ½	
6	2			6 ½	
7	2			6 ½	
8	2			6 ½	
9	2	SW/W	NW½W	6 ½	On the right side the gun port bulwark was carried out to sea, and we nailed boards in its place.
10	2			6 ½	
11	2			6 ½	Heavy gale, wet, squally; all day the waves from both sides washed over the deck.
12	2	SW	NW	6 ½	

		]	In 24 ho	•		From Vaua			
VC 11/4	R	DK	DL	DGM	R	Long.			
By Dead Reckoning	N/E5°13′E	46	N 44.2′	E 13	20′	49° 55′	230½	E/S0°16′E	24° 40′

## <u>Key</u>

Н	K	W	С	L	
1	2	WSW	NW½N	6 ½	Terrific storm, heavy squalls and high seas, drizzly; carrying trysail.
2	2			6 ½	
3	2			6 ½	Unbent the sprit and took a reef in it and made it ready in place of the trysail, because in this storm it was not likely that the trysail could hold out.
4	2			6 ½	
5	2			6 ½	
6	2			6 ½	
7	1 3/4	W/S	NW/N	6 ½	Sea going down a bit.
8	1 3/4			6 ½	Weather as before.
9	1 3/4			6 ½	
10	1 3/4			6 ½	Heavy clouds, rain.
11	1 3/4	WSW	NW½N	7	
12	1 3/4			7	Strong sale, stars out.
1	1 ½			7	Cloudy, chilly.
2	1 1/2			7	
3	1 1/2			7	A regular storm.
4	1 1/4			7	
5	1 1/4			7	Cloudy.
6	1 1/4	SW/W	NW¾W	7	
7	1			7	Clear with passing clouds.
8	1	SW	S/E½E	6	Gale blowing. At 8:30 set fore-staysail, came about with the wind, and hove to on the starboard tack; examined the damaged shrouds on the left side and repaired them.
9	1		SSE	6	
10	1			6	
11	1			6	
12	1			6	Clear with passing clouds.

		In	24 ho		From Vaua				
VC 11/4	R	DK	DL	DiK	DLo	Lat.	DGM	R	Long.
By Dead Reckoning	NE/E0°23′E	34½	N 19′	E 28.7	44′	50° 14′	2401/4	E/S1°40′E	25° 24′

#### ħ October 3, 1741. After Midday

## <u>Key</u>

Н	K	W	С	L	
1	1	S/W	SE/E	5 ½	Undersail wind, heavy SW swell.
2	1			5 ½	Drizzly, rainy; carrying trysail and main-staysail.
3	1/2			5 ½	Wind going down; set mainsail, lowered main-staysail, patched the trysail which had been damaged.
4	1/2			5 ½	
5	1/2			5 ½	
6	1/2			5 ½	Set trysail.
7	3/4	S/E	E/S	5 ½	
8	3/4			5 ½	
9	3/4			5 ½	Undersail wind.
10	1			5 ½	Wind freshening.
11	1			5 ½	
12	1			5 ½	
1	4 ½	ESE	SW	5 ½	Set foresail, came about with the wind on the port tack, and went our way; heavy rain.
2	3 ½			7	
3	1	SW	SSE½E	7	Undersail wind; starboard tack, hove to under trysail, furled foresail.
4	1			7	
5	1 1/2	SSW	SE1/4E	6	
6	1 ½			6	Heavy clouds, rain; set main-staysail.
7	1 ½			6	
8	1 ½			6	Very chilly and damp.
9	1 ½			6	
10	1 ½	SW	SSE	6	Gale.
11	1 ½			6	This day while we were hove to we laid the course on the average between coming up to and falling off to the wind.
12	1 ½		S/E½E	6	

		]	In 24 l	From Vaua					
VC 11/4	R	DK	DL	DiK	DLo	Lat.	DGM	R	Long.
By Dead Reckoning	E/S7°21′E	15	S 1'	E 14.7	23'	50° 13′	243¾	E/S1°45′E	25° 47′

### Cotober 4, 1741. After Midday

# <u>Key</u>

Н	K	(	W	С	L	
1	1	1/2	SW/W	S/E	6 ½	Strong undersail wind, rain; carrying trysail and, main-staysail.
2	1	1/2			6 ½	
3	1	1/2	W/S	S½W	6 ½	Squalls.
4	1	1/2			6 ½	Storm; hauled down main-staysail.
5	1	1/2	W	SSW	6 ½	
6	1	1/2			6 ½	Wind as before, drizzly and very chilly.
7	1	1/2			6 ½	
8	1	1/2			6 ½	
9	1	1/2	W/N	SSW³/4W	6 ½	
10	1	1/2			6 ½	Light rain.
11	1	1/2			6 ½	Clear with passing clouds.
12	1	1/2			6 ½	
1	1	1/2			6 ½	
2	1	1/4		SW/S	7	Reef-undersail wind, heavy sea, drizzly and rainy.
3	1	1/4			7	
4	1	1/4			7	Wind comes in gusts.
5	1			SSW½W	6	Undersail wind, chilly.
6	1				6	Hoisted main-staysail.
7	1				5 ½	Set mainsail, hauled down main-staysail.
8	1				5 ½	At the end of the hour set the foresail.
9	1	1/4	W/S	S/W	1 ½	Hoisted topsails with three reefs in each.
10	1	1/4	WSW	S	1 ½	
11	1	1/4			1 ½	
12	1	1/2	SW/W	S/E	1 ½	Strong reef-topsail wind, drizzly.

		I	n 24 h		From Vaua				
VC 11/4	R	DK	DL	DiK	DLo	Lat.	DGM	R	Long.
By Dead Reckoning	SSE7°29′E	30	S 26'	E 15	23.3′	49° 47′	249¾	E/S0°28′E	26° 10′

#### C October 5, 1741. After Midday

# <u>Key</u>

Н	I	K	W	С	I		
1	2	1/2	SW	SSE½E		3/4	Reef-topsail wind, westerly swell; carrying foresail, mainsail, reefed topsails, trysail, and top-mast-staysails.
2	3		SSW	SE		3/4	
3	3					3/4	
4	2	3/4	S/W	SE/E	1	1/2	Lowered staysails; rainy.
5	3		S	WSW	1	1/2	At the beginning of the hour made the port tack.
6	3		S/W	WSW½W	1	1/2	
7	3	1/2	SSE	SW½W	1	1/2	Strong reef-topsail wind and rain.
8	3		S/E	S/W	1	1/2	Squalls.
9	3	1/4			1	1/2	Furled fore-topsail.
10	3		SSE	SW	2	1/2	Furled main-topsail; reef-undersail wind, heavy downpour.
11	2				2	1/2	
12	1	1/2			2	1/2	Furled mainsail, hauled up main-staysail.
1	1	1/2	S	WSW	2	1/2	Light rain.
2	2		SSW	W	2	1/2	Set main-topsail reefed.
3	2		SW	WNW <sup>1</sup> / <sub>2</sub> W	2	1/2	Chilly, clear with passing clouds.
4	2	1/2			2	1/2	
5	2	3/4	SW/W	NW/W	2	1/2	Storm, furled main-topsail.
6	1		WSW	S	4		Made starboard tack.
7	1	3/4		S½E	4		
8	1	1/2			4		Strong reef-topsail wind.
9	1	3/4	SW/W	S/E½E	4		
10	1	1/4			4		
11	1	1/4			4		Storm; furled foresail, hove to under main-staysail and trysail.
12	1		WSW	S½E	5	1/2	

		Ir	24 ho	From Vaua					
VC 11/4	R	DK	DL	DiK	DLo	Lat.	DGM	R	Long.
By Dead Reckoning	WSW0°39′S	16	S 6.2'	W 14.5	22'	49° 41′	246½	E/S0°02'S	25° 48′

### ♂ October 6, 1741. Alter Midday

## <u>Key</u>

Н	K	W	С	L		
1	1 ½	WSW	S½E	5 1	1/2	Stormy, clear with passing clouds, wet; carrying trysail and main-staysail.
2	1 ½			5 1	1/2	
3	1 ½	SW/W	S/E½E	5 1	1/2	
4	1 1/2			5 1	1/2	Reefed trysail.
5	1 ½			6		Squalls.
6	1 ½			6		Heavy clouds, chilly.
7	1 ½			6		Waves from both sides washing over the deck.
8	1 ½			6		
9	1 ½	SW	SSE½E	6		Heavy storm, wet.
10	1 ½			6 1	1/2	Hauled down main-staysail.
11	1 ½			6 1	1/2	
12	1 ½			6 1	1/2	Clear with passing clouds.
1	1 ½			6 1	1/2	
2	1 ½			6 1	1/2	
3	1 ½	WSW	S/E	6 1	1/2	Wind going down a bit.
4	1 ½			6 1	1/2	
5	1 ½			6 1	1/2	Light rain.
6	1 ½			6 1	1/2	
7	1 ½	W/S	S½W	6		Stormy, set main-staysail.
8	1 ½			6		
9	1 1/4			6		Clear with passing clouds.
10	1 1/4			6		
11	1 1/4			6		Weather as before, wet.
12	1 1/4			6		Heavy westerly swell.

		]	In 24 ho	From Vaua					
VC 11/4	R	DK	DL	DGM	R	Long.			
By Dead Reckoning	ESE0°08′E	33	S 12.5′	E 30.4	45.7′	49° 29′	2551/4	E/S0°21'S	26° 34′

#### ♥ October 7, 1741. After Midday

## <u>Key</u>

Н	K	W	С	L	
1	1 ½	W/S	S½W	6	Heavy storm, clear with passing cloud; carrying trysail and main-staysail.
2	1 ½			6	
3	1 ½			6	Chilly.
4	1 ½			5 ½	Rain.
5	1 3/4			5 ½	Terrific storm.
6	1 3/4			5 ½	
7	1 3/4			5 ½	Squalls and rain.
8	1 3/4			5 ½	
9	1 ½			6	
10	1 ½			6	
11	1 1/4			6	Storm going down a bit.
12	1 1/4	WSW	S½E	6	
1	1	W/S	S½W	6	Undersail wind.
2	1			5	
3	1 ½	W	S/W <sup>1</sup> / <sub>2</sub> W	5	Set mainsail, lowered main-staysail.
4	1 ½			5	
5	1 ½	WNW	SW½S	5	Reef-topsail wind, cold.
6	2 1/4	NW/W	SW/W	1 3/4	Set foresail and reefed topsails.
7	2 1/4			1 3/4	
8	2		SW½W	1 3/4	Hauled up topmast-staysails.
9	2 1/4		SW/W	1 3/4	Rain, heavy westerly swell; during the day the course was kept between coming up to and falling off to.  Took an observation which gave latitude 48° 43′, but on account of the swell no account was taken of it.
10	2 ½		SW½W	1 3/4	
11	2 ½			1 3/4	
12	2 3/4			1 3/4	

			In 24 h	From Vaua					
VC 11/4	R	DK	DL	DiK	DLo	Lat.	DGM	R	Long.
By Dead Reckoning	S8°36′E	30	S 29.8'	E 4.5	6.8′	48° 59′	259	E/S1°52′S	26° 41′

#### 의 October 8, 1741. After Midday

### <u>Key</u>

Н	K	W	С	L	
1	2 3/4	NW/W	SW½W	1 ½	Topsail wind, cloudy, chilly; carrying reefed topsails, foresail, mainsail, trysail, and topmast-staysails.
2	2 3/4			1 ½	
3	2 3/4			1 ½	Heavy clouds, squalls.
4	2 3/4			1 ½	Strong westerly swell.
5	2 3/4			1 ½	The trysail stay parted, which we repaired.
6	2 ½			1 ½	
7	2			1 ½	
8	2			2	
9	2 1/4			2	Squalls and rain.
10	1 3/4	WNW	SW	2	
11	1 ½			2	
12	2		SW½S	2	
1	1 ½	W/N	SW/S	2	Topsail wind and unsteady.
2	1 ½			2	
3	1 ½			2	
4	1 ½			2	
5	1 1/4	W	SSW	2	Light wind, cloudy.
6	1/2	W/S	NW/N	2	At 6:30 we wore ship and made the port tack.
7	1/2	SW	WNW	1 ½	Let out two reefs in topsails.
8	2	SSW	W½N	1 ½	Topsail wind, clear with passing clouds.
9	2 1/4		W	1 ½	
10	3	S/W	W½S	1	Reef-topsail wind.
11	4 ½		-	1	Took two reefs in topsails.
12	4 ½		W/S	1	Wind freshening; hauled down topmast-staysails, took three reefs in topsails.

		In	24 hou		From Vaua				
VC 11/4	R	DK	DL	DiK	DLo	Lat.	DGM	R	Long.
By Dead Reckoning	WSW2°43′S	41.7	S 17.8′	W 37.8	58′	48° 41′	251¾	E/S2°18′S	25° 43′

### ♀ October 9, 1741. After Midday

# <u>Key</u>

Н	K	W	С	L	
1	4 ½	S/E	WSW	1	Topsail wind, cold, drizzly; carrying reefed topsails, foresail, mainsail, trysail.
2	3 ½			1	Furled fore-topsail because of the gale.
3	3 1/4			1 ½	Furled main-topsail.
4	1 1/4			1 ½	
5	2		SW/W <sup>1</sup> / <sub>2</sub> W	6	At 5:30 furled foresail and hove to under mainstaysail and trysail.
6	1 ½			6	
7	1 ½	SSW	W½N	5	Heavy swell from south.
8	1 ½			5	Set mainsail, lowered main-staysail.
9	1 ½			5	Drizzly and rainy.
10	1 ½			5	Wind freshening.
11	1 ½			6	Furled mainsail, hauled up main-staysail.
12	1 ½	SW/S	WNW <sup>1</sup> / <sub>2</sub> W	6	
1	1 ½			6	
2	1 ½	SW	NW/W <sup>1</sup> / <sub>2</sub> W	6	Terrific storm.
3	1 ½			6	
4	1 ½			6	Heavy squalls.
5	1 ½	WSW	NW½N	6	
6	1 ½			6	
7	1 ½	W/S	NNW	6	The lanyard of the main shroud on the left side parted, which we repaired.
8	1 ½	W	N/W <sup>1</sup> / <sub>2</sub> W	6	
9	1 3/4	W/N	N½W	6 ½	Terrific gale blowing; hauled down main-staysail, carrying only the reefed trysail.
10	1 3/4			6 ½	
11	1 3/4			6 ½	
12	1 3/4			6 ½	Heavy squalls, and the lee side of the ship is under water.

			In 24 h		From Vaua				
VC 11/4	R	DK	DL	Lat.	DGM	R	Long.		
By Dead Reckoning	N8°39′W	22	N 21.7′	W 3.3	5′	49° 03′	249	E/S2°10′S	25° 38′

#### ħ October 10, 1741. After Midday

### <u>Key</u>

Н	K	W	С	L	
1	1 ½	WNW	N½E	6	Storm and squalls, clear with passing clouds.
2	1 ½			6	
3	1 ½			6	Carrying reefed trysail.
4	1 ½			6	
5	1 ½			6	Thick clouds, rain.
6	1 ½			6	
7	1 ½	W/N	N½W	5 ½	Storm.
8	1 ½			5 ½	Hauled up main-staysail.
9	1 ½			5 ½	Hail, squalls.
10	1 ½			5 ½	
11	1 ½			6	Terrific storm, lowered main-staysail.
12	1 ½			6	
1	1 ½			6	
2	1 ½			6	
3	1 ½			6	Have difficulty in carrying trysail because of the strong wind.
4	1 ½	WNW	N½E	6	
5	1 ½	W/N	N	6	Frightful squalls.
6	1 ½			6	Hail.
7	1 ½			6	Snow, cold.
8	1 ½			6	
9	1 ½			6	Clear with passing clouds.
10	1 ½			6	
11	1 ½			6	Heavy sea running, washing over the deck from both sides.
12	1 ½			6	

		I	n 24 h	From Vaua					
VC 11/4	R	DK	DL	DiK	DLo	Lat.	DGM	R	Long.
By Dead Reckoning	E/N1°14′E	34	N 6′	E 33.4	51′	49° 09′	256	E/S1°27′S	26° 29′

Н	K	W	С	L	
1	1 ½	W/N	N½W	6	Storm, squalls, clear with passing clouds; carrying trysail.
2	1 ½			6	
3	1 ½			6	
4	1 1/4	W	N/W <sup>1</sup> / <sub>2</sub> W	6	Storm.
5	1 1/4			6	Hoisted main-staysail.
6	1 1/4			6	
7	1 1/4			6	
8	1			6	Reef-undersail wind.
9	1			6	Cloudy.
10	1		N/W	6	Gusts of wind, heavy clouds.
11	1			6	
12	1			6	Stars out, chilly.
1	3/4			6 ½	
2	3/4			6 ½	Undersail wind, westerly swell.
3	1/2		N/W <sup>1</sup> / <sub>2</sub> W	5 ½	Set mainsail.
4	1/2			5 ½	Hauled down main-staysail.
5	1 ½	W/N	SW/S	1 ½	Reef-topsail wind, set foresail.
6	2 3/4	NW/W	SW½W	1 ½	Came about with the wind and lay on the starboard tack.
7	2 ½	W/N	SW/S	1 ½	Set topsails reefed, hauled up topmast-staysails.
8	2 3/4	WNW	SW	1 ½	
9	2 ½			1 ½	
10	2 ½			1 ½	Let out a reef in topsails.
11	2 ½			1 ½	
12	2 3/4			1 ½	Reef-topsail wind, clear with passing clouds; from noon to 5 o'clock in the morning we kept the course on the average between coming up to and falling off to the wind. Took an observation: zenith distance 59° 14′, declination of the sun 10° 59′, latitude 48° 15′. From the 10th until this observation we kept the course by reckoning.

		I	n 24 h	From Vaua					
VC 11/4	R	DK	DL	DiK	DLo	Lat.	DGM	R	Long.
By Dead Reckoning	SSE4°03′E	11	S 10'	E 5	8′	48° 59′			26° 31′
By Observation	SSE4°03′E	61	S 54'	E 27.5	41.7′	48° 15′	268	E/S3°50′S	27° 11′

### © October 12, 1741. After Midday

#### <u>Key</u>

Н	K	W	С	L	
1	2 1/4	NW/W	SW½W	1 1/4	Topsail wind, cloudy; carrying topsails and lower sails reefed and topmast-staysails.
2	2			1 1/4	
3	2			1 1/4	
4	2		SW/W	1 1/4	
5	1 ½	WNW	SW	1 ½	Topgallantsail wind; let out two reefs in topsails.
6	1 ½			1 ½	
7	1 1/4		SW½S	2	Took two reefs in topsails.
8	1 ½			2	
9	1			2	Light wind.
10		No wind			Clewed up mainsail and foresail.
11		66			Northwesterly swell.
12		"			Lowered staysails.
1	3/4	S	W/S		Light wind; set foresail and mainsail, hoisted topmast- staysail.
2	2	SSE			
3	4 ½				Let out second reef in topsails.
4	4	ESE			Cloudy, rainy.
5	5 1/4				
6	6	SE			Reef-topsail wind.
7	7 1/4				Hauled down topmast-staysails.
8	7 ½	SSE			Took second reef in topsails.
9	3 ½	SSW	W	3/4	Drizzly, rainy.
10	3 ½			3/4	Reef-topsail wind.
11	3 ½			3/4	Weather as before.
12	3 3/4	S/W	W/S		Hoisted fore-topmast-staysail.

			In 24	From Vaua					
VC 11/4	R	DK	DL	DGM	R	Long.			
By Dead Reckoning	W4°47′S	60	S 5′	W 59.8'	89.7′	48° 10′	254¾	E/S4°56′S	25° 41′

### ♂ October 13, 1741. After Midday

## <u>Key</u>

Н	K	W	С	L	
1	3 ½	SW/S	W/N	1	Reef-topsail wind, drizzly, rainy; carrying topsails and lower sails reefed.
2	3 1/4	SW	WNW	1	
3	3 ½		WNW <sup>1</sup> / <sub>2</sub> W	1	
4	3 1/4	SW/S	W/N	1 1/4	Strong reef-topsail wind.
5	2 ½			1 1/4	
6	2 1/4			1 1/4	
7	1 1/4		WNW <sup>1</sup> / <sub>2</sub> W	6 ½	Hove to.
8	1 1/4			6 ½	
9	1 1/4	SW/W	NW½W	6	
10	1 1/4			6	
11	1 1/4	WSW	NW½N	6	
12	1 1/4			6	Storm.
1	1 1/4	SW/W	NW½W	6	
2	1 1/4			6	
3	1 1/4	W/S	NNW½W	6	
4	1 1/4			6	
5	1/2	W	N/W½W	6 ½	
6	1/2			6 ½	
7	1 ½		NNW½W	2	Hoisted mainsail and foresail.
8	1 ½			2	Hoisted main-topsail.
9	1 1/4	WSW	NW	2	21 men on sick list.
10	1	W	NNW	2	
11	2 ½	W/S	S/W1/4W	1 ½	Tacked to starboard.
12	2 ½			1 ½	Westerly swell. <sup>[103]</sup>

		In	24 ho	From Vaua					
VC 11/4	R	DK	DL	DiK	DLo	Lat.	DGM	R	Long.
By Dead Reckoning	N/W5°40′W	24	N 23'	W 7	10′	48° 33′	250¾	E/S3°50′S	25° 31′

[103]

Khitrov's journal gives latitude by observation, 48° 37′, used on the chart (Pl. 1).

#### ♥ October 14, 1741. After Midday

# <u>Key</u>

Н	K	W	С	L	
1	2	W/S	S3/4W	1 ½	Reef-topsail wind, heavy passing clouds, westerly swell.
2	2			1 ½	
3	2 1/4	SW/W	NW½W	1 ½	Carrying topsails and lower sails reefed.
4	2 ½			1 ½	
5	2	SW	WNW <sup>1</sup> / <sub>2</sub> W	1 3/4	Rain and hail.
6	2	SW/W	NW/W	1 3/4	Squalls and rain, hail.
7	1 3/4	WSW	NW	2 ½	Furled topsails.
8	2			2 ½	Storm.
9	2 1/4			2 ½	Moon out.
10	2			2 ½	
11	2			2 ½	
12	1 ½		NW½N	3	Undersail wind.
1	1 ½	SW/W	NW/W	3	Wind varying.
2	1 3/4			3	
3	1 3/4	WSW	NW	3	Thick clouds, heavy squalls, rain and hail.
4	2	SW/W	NW/W	2 ½	
5	2 1/4	WSW	NW	1 3/4	
6	2		NW½N	1 3/4	Set topsails reefed.
7	1 3/4	SW/W	NW/W	1 3/4	Let out reef in main-topsail.
8	2 1/4			1 3/4	24 men on sick list.
9	1 3/4	WSW	NW½W	1 3/4	
10	1 3/4	SW/W	NW/W	1 3/4	Let out reef in fore-topsail.
11	2			1 3/4	Topsail wind
12	2 ½	WSW	NW½W	1 3/4	Cloudy, heavy westerly swell.[104]

		Ir	n 24 hou		From Vaua				
VC 11/4	R	DK	DL	DiK	DLo	Lat.	DGM	R	Long.
By Dead Reckoning	N/W3°55′W	39½	N 37.7′	W 10.3	15.6′	49° 11′	244½	E/S1°56′S	25° 15′

[104]

Khitrov's journal gives latitude by observation, 49° 17′, used on the chart (Pl. 1).

#### 의 October 15, 1741. After Midday

### <u>Key</u>

Н	K	W	С	L	
1	2 ½	WSW	NW½N	1 ½	Reef-topsail wind, clear with passing clouds; carrying reefed topsails, lower sails, and staysails.
2	3			1 ½	
3	2 3/4	SW/W	NW/W	1 ½	
4	2 1/4	WSW	NW	1 3/4	Thick clouds, squalls, hail.
5	2 1/4			1 3/4	Southwesterly swell.
6	2 1/4			1 3/4	Took three reefs in topsails, lowered staysails.
7	1 3/4			1 3/4	
8	2 1/4			1 3/4	Clear with passing clouds.
9	2 ½		NW½N	1 ½	
10	1 3/4	SW/W	NW/W	2	Squalls, rain, snow.
11	2 ½	WSW	NW	1 3/4	
12	2			1 3/4	Topsail wind, cold.
1	1 ½			1 3/4	Topgallantsail wind and changeable.
2	1 1/4			1 3/4	Thick clouds, wet.
3	1 1/4	W	NNW½W	2	Squalls, rain.
4	1 3/4		NNW	2	
5	2			2	Topgallantsail wind.
6	2		NNW½W	2	Wind in gusts.
7	1 3/4	WSW	NW½N	2	Wind shifting.
8	2	WNW	N	1 3/4	Clear with passing clouds.
9	1	WSW	S½W		Made the port tack, let out two reefs in topsails.
10	1 ½	WNW	SW½S	2	
11	1	WSW	S½W		Light wind, clear with passing clouds.
12	1/2	W	S/W <sup>1</sup> / <sub>2</sub> W	3	Westerly swell. Took an observation: zenith distance 62° 18′, declination of the sun 12° 22′, latitude 49° 56′. [105]

			In 24 l	From Vaua					
VC 11/4	R	DK	DL	DiK	DLo	Lat.	DGM	R	Long.
By Observation	N5°20′W	46	N 45′	W 4.2	6.3'	49° 56′	239½	E/S0°33′E	25° 09′

[<u>105</u>]

Khitrov's journal gives latitude by observation 49° 58'.

### ♀ October 16, 1741. After Midday

# <u>Key</u>

Н	K	W	С	L	
1	1/2	WNW	SE/E		Calm, chilly, clear with passing clouds.
2	2		SW½S	1 ½	
3	2	NW/W	SW/W	1 ½	Topsail wind, thick clouds, snow, squalls.
4	2 ½	NW	SW½W	1 ½	
5	2			1 ½	Variable.
6	2			1 ½	Took second reef in topsails.
7	2 ½	NW/N	W/S	1 1/4	Reef-topsail wind; took third reef in topsails.
8	2 3/4			1 1/4	
9	2 3/4			1 1/4	Squalls, snow.
10	2 ½			1 1/4	Moon and stars out.
11	2 3/4	NW	WSW	1 ½	Squalls, snow.
12	2			1 ½	
1	1 3/4			1 ½	Topgallantsail wind, weather as before.
2	1 ½			1 ½	
3	1 1/4	NNW	W½S	1 ½	Let out three reefs in main-topsail.
4	2			1 ½	
5	1 3/4	NW	WSW	1 ½	
6	2 3/4	NW/N	W/S	1 1/4	Let out all reefs in topsails.
7	2			1 1/4	
8	2	NW	WSW	1 ½	Clear with passing clouds.
9	2 1/4	WNW	SW	1 ½	Topsail wind.
10	1 ½		SW½S	2	Topgallantsail wind.
11	1			2	Light wind, clear, sunshine.
12	1 ½		SE½E	2	Took observation: latitude 49° 34′, but made no change in the dead reckoning because of the slight difference.

		In			From Vaua				
VC 11/4	R	DK	DGM	R	Long.				
By Dead Reckoning	SW/W8°35′W	44	S 18.6′	W 39.6	59′	49° 37′	232	E/S1°0′S	24° 10′

#### ħ October 17, 1741. After Midday

### <u>Key</u>

Н	K	W	С	L	
1		No wind			Clear with passing clouds.
2		66			
3		"			At times calm; repaired various damages caused by the storm.
4		"			
5		"			
6	2	S	W/S		Topgallantsail wind; took second reef in topsails.
7	3 ½	S/E			
8	4				Topsail wind.
9	4				Drizzly.
10	5				Reef-topsail wind, thick clouds, wind freshening.
11	6 ½				
12	6 1/4				Hauled down main-topmast-staysail.
1	6 ½				
2	6 ½				Cloudy, rainy, wind in gusts; hauled down fore-topmast-staysail, topsails on the caps.
3	6 1/4	SE			
4	6 1/4				
5	6 ½				Gale, rain; took third reef in fore-topsail.
6	6 1/4				
7	5 1/4	Е			Furled main-topsail, clewed up foresail because it was torn in one place.
8	5				
9	4 1/4				Strong reef-undersail wind.
10	4				
11	3 3/4				Wind going down.
12	3 3/4				Let out reef in fore-topsail; reef-topsail wind, drizzly, rainy.

			In 2	4 hours	From Vaua				
VC 11/4	R	DK	DL	DiK	DGM	R	Long.		
By Dead Reckoning	W1/4N	95	N 4.7′	W 94.8	142′	49° 42′	210	E/S1°58′S	21° 48′

### Cotober 18, 1741. After Midday

# <u>Key</u>

Н	K	W	С	L	
1	3	E/N	W/S		Reef-topsail wind, drizzly, rainy.
2	4	NE/E	WSW		Furled fore-topsail, set foresail and main-topsail, clewed up mainsail.
3	4 1/2				
4	4 ½	NNE	W/S		Gale.
5	1 ½	N/E	NW/W	6 ½	Furled the sails and hove to under reefed trysail.
6	1 ½			6 ½	
7	1 ½	N	WNW <sup>1</sup> / <sub>2</sub> W	6 ½	Storm.
8	1 ½			6 ½	
9	1 ½			6 ½	
10	1 ½			6 ½	Drizzly, wet.
11	1 ½	N/W	W½N	6 ½	
12	1 ½			6 ½	At times the moon is out.
1	1 1/4			6 ½	Stormy.
2	1 1/4			6 ½	
3	1	NW/N	WSW½W	7	Strong reef-undersail wind, cloudy.
4	1			7	
5	1			7	
6	1 ½		W/S	2	Undersail wind; set foresail and mainsail.
7	1 3/4			2	
8	2 1/4			2	Examined main-topsail shrouds which were damaged. [106]
9	2 1/4		WSW <sup>1</sup> / <sub>2</sub> W	2	
10	2			2	Northerly swell.
11	1 3/4			2	Repaired main-topsail shrouds, set both topsails, and let out a reef in each.
12	1 3/4	NW	WSW	2	

		In	From Vaua						
VC 11/4	R	DK	DGM	R	Long.				
By Dead Reckoning	SW/W7°25′W	43	S 19'	W 38.4	57.6′	49° 23′	203	E/S3°49'S	20° 50′

[106]

Khitrov's journal: "On sick list: Captain Commander and 32 men."

## C October 19, 1741. After Midday

### <u>Key</u>

Н	K	W	С	]	L	
1	2 1/4	NW/W	SW³⁄4W	1		Topsail wind, clear with passing clouds; carrying topsails and lower sails and staysails.
	2 1/4			1		
3	2 3/4	WNW	SW½S	1		
4	2 ½	W/N	SW/S	1		Thick clouds, squalls, wet; hauled down staysails.
5	1 3/4		SW½S	1	1/2	
6	2 3/4			1	1/2	
7	3/4			1	1/2	Light wind, drizzly, wet.
8	3/4			1	1/2	
9	1 ½	SW	WNW	2		With the change of wind we made the port tack.
10	2	SW/S	W/N	1	1/2	
11	3 1/4	SSW	W½N	1		Topsail wind, cloudy.
12	3 1/4	SSW	W			
1	3 3/4	S/W				Reef-topsail wind.
2	3 3/4					Drizzly, rainy.
3	4	S				
4	4 ½					
5	5					Strong reef-topsail wind.
6	5 ½					Weather as before.
7	5					By the will of God Alexei Kiselev died of scurvy; 29 men on the sick list.
8	5					
9	4					Wind going down; let out reef in topsails.
10	4					
11	5					Rain.
12	3 ½					Southerly swell; hauled up topmast-staysails.

			In 24		From Vaua				
VC 11/4	R	DK	DL	DiK	DLo	Lat.	DGM	R	Long.
By Dead Reckoning	W5°44′N	70	N 7′	W 69.8	107.6′	49° 30′	186	E/S4°40′S	19° 02′

Н	K	W	С	L	
1	2 ½	S	W/S	1/2	Topsail wind, drizzly, rainy; with the change of wind we made the port tack.
2	3	NW	WSW	1	
3	3 1/4			1	Undersail wind; lowered staysails.
4	3		WSW <sup>1</sup> / <sub>2</sub> W	1	
5	2 ½	NW/W	SW/W	1 1/4	Furled topsails.
6	1 1/4			1 1/4	Thick clouds, squalls, wet; furled foresail, hove to under the mainsail and trysail.
7	1 ½				
8	1 1/4			5	Storm.
9	1 1/4	WNW	SW½S	5	Clear with passing showers.
10	1 1/4			5	
11	1 1/4			5	Thick clouds, hail, rain.
12	1 1/4			5	
1	1			5	Wind going down.
2	1			5	
3	1	W/N	SSW½W	5	Undersail wind.
4	1	W	S/W <sup>1</sup> / <sub>2</sub> W	5	Cloudy.
5	1			5	Heavy northerly swell.
6	1	W/S	S½W	5	
7	3/4	WSW	NW	4	Reef-topsail wind, set foresail.
8	1 3/4	SW/W	NW/W	2	Set topsails reefed; Nikita Kharitonov died by the will of God.
9	2 ½	S/W	W/N		
10	4	S	W		Clear with passing clouds; took three reefs in fore-topsail; heavy squalls which obliged us to ease up on the lanyards to the topsail shrouds; tacked to port. [107]
11	5 ½				
12	3 ½	SSW		1	

		In 2			From Vaua				
VC 11/4	R	DK	DL	DiK	DLo	Lat.	DGM	R	Long.
By Dead Reckoning	WSW2°51′W	29.7	S 10'	W 28	42′	49° 20′	180½	E/S5°59′S	18° 20′

[107]

Khitrov's journal: "On sick list: Captain Commander, petty officers and men to the number of 32."

#### ♥ October 21, 1741. After Midday

#### <u>Key</u>

Н	K		W	С	]	L	
1	1 1	⁄2	SW/S	WNW½W	2		Topgallantsail wind, wet, sunshine.
2	1 ½	<b>/</b> 4			2		Took three reefs in main-topsail.
3	1 1	4	SW/W	NW/W	2		
4	2 1/2	⁄2	W/N	N½W	1		Thick clouds, squalls, rain; made the starboard tack.
5	2 3/	4	NW	WSW	1	1/2	
6	2 1/2	<b>/</b> 4			1	1/2	Stormy, wet.
7	1 3/	<b>/</b> 4			3		Furled topsails.
8	1 ½	⁄2			3		Cloudy, rain, hail.
9	1 ½	4	NW/W	SW½W	5		Gale; furled foresail, hove to under the mainsail and trysail.
10	1 1	4	WNW	SW½S	5		Stormy.
11	1 ½	<b>/</b> 4			5		Squalls, rain and hail.
12	1 1	4	W/N	SSW½W	5		Stars out.
1	1 1	/2	W	SSW	3	1/2	Reef-topsail wind; set foresail.
2	1 1	<b>/</b> 4			3	1/2	Clear with passing clouds.
3	1		W/S	S½W	3	1/2	Came about with the wind and made the port tack.
4	1 3/	4	SW/W	NW½W	2	1/2	
5	1 3	4	WSW	NW	2	1/2	Set the topsails reefed.
6	3 1/	<b>/</b> 4	SW/W	NW/W	1	1/2	Hauled up topmast-staysails.
7	2 3/	<b>/</b> 4		NW¾W	1	1/2	Thick clouds, hail, snow.
8	2 1/2	⁄2			1	1/2	Clear with passing clouds, reef-topsail wind.
9	2 1/2	<b>/</b> 4		NW/W <sup>1</sup> / <sub>2</sub> W	1	1/2	
10	2 ½	/2		NW/W	1	1/2	Thick clouds, squalls; at times we were obliged to ease up on the lanyards to the topmast shrouds; westerly swell.
11	2				1	1/2	
12	2 ½	/2		NW <sup>1</sup> / <sub>2</sub> W	1	1/2	Took an observation: latitude 49° 27′, but because of the small difference from the dead reckoning it was not considered.

		In 2		From Vaua					
VC 11/4	R	DK	DGM	R	Long.				
By Dead Reckoning	NW/W3°49′N	16½	N 9.8′	W 12.9	20′	49° 30′	176¾	E/S5°32′S	18° 0′

#### 의 October 22, 1741. After Midday

### <u>Key</u>

Н	K	W	С	L		
1	2 1/4	WSW	NW¹/4W	1 !	1/2	Topsail wind, clear with passing clouds, thick clouds, hail; carrying topsails and lower sails reefed.
2	2			1 !	1/2	
3	2	W	NNW	1 !	1/2	
4	1 3/4	WNW	SW	2		Made the starboard tack.
5	1 3/4	W	SSW½W	1 3	3/4	
6	2			1 3	3/4	Topsail wind.
7	2		SSW	1 !	1/2	
8	2 1/4			1 !	1/2	
9	2			1 !	1/2	Thick clouds, squalls, and wet.
10	2 ½			1 !	1/2	Undersail wind, weather as before.
11	1 1/4		S/W <sup>1</sup> / <sub>2</sub> W	6		Furled topsails, foresail, mainsail; hove to on the main-staysail and trysail.
12	1 1/4			6		
1	1 1/4			6		
2	1 1/4	W/N	SSW½W	5 !	1/2	By the will of God died the marine Luka Zaviakov.
3	1 1/4			5 !	1/2	
4	1 1/4			5 !	1/2	Storm, squalls, hail.
5	1	WNW	SW½S	5 !	1/2	Very chilly.
6	1			5 !	1/2	Wind going down a bit.
7	1			5 !	1/2	
8	1			5 !	1/2	Undersail wind.
9	1 ½	NW/W	SW/W	2		Set foresail and mainsail.
10	1 3/4			2		Clear with passing clouds.
11	1 ½			2		Set topsails reefed.
12	1 1/4			2		We wrapped the dead marine and dropped him into the sea.

		Ir	24 ho		From Vaua				
VC 11/4	R	DK	DL	DGM	R	Long.			
By Dead Reckoning	S/W7°11′W	22	S 21'	W 7	10′	49° 09′	1721/4	ESE4°0′E	17° 50′

Н	K	W	С	L	
1	1 3/4	NW	NNE	1 1/2	Topsail wind, clear with passing clouds. At the beginning of this hour made port tack. It was agreed that we should keep close to the land because we had only 15 casks of water. [108]
2	2 1/4			1 ½	i
3	2 1/4	NW/W	N/E	1 ½	
4	2	WNW	N½E	1 ½	
5	2	NW	NNE	1 ½	
6	1 1/4			1 ½	At the end of this hour we came about on the starboard tack because the wind was unfavorable for going ahead.
7	1 ½	NW/N	W/S	2	
8	1 1/4			2	
9	1			2	Light wind, clear with passing clouds, thick clouds overhead, wet, westerly swell.
10	3/4	NW	WSW	2	
11		No wind			In 4 hours we made leeway at the rate of half knot per hour E by S.
12	1/2	"			Clewed up mainsail and foresail.
1		"			
2		"			
3		"			
4	1/2	"			
5		"			
6	1/2	SE	WNW		Light wind.
7	3/4				Cloudy.
8	2 ½	S/E			Topgallantsail wind; let out two reefs in topsails.
9	3 1/4		W/N		
10	3 1/4	SE			Topsail wind, cloudy.
11	3 ½				Very chilly.
12	3 1/4				Today I became ill with the scurvy but am not counted among the sick.

		In 2	24 hou	From Vaua					
VC 11/4	R	DK	DL	DGM	R	Long.			
By Dead Reckoning	NW/N0°04′N	18	N 15′	W 10	15'	49° 24′	173½	ESE4°53′E	17° 35′

#### [108]

Khitrov's journal: "We and the petty officers had a consultation with the Captain Commander. The winds had continuously been contrary and of water we had only 15 casks. It was dangerous either to go on or to wait for a change of wind, and we therefore unanimously agreed to sail N in the hope of finding a place to take water, without which a great misfortune would overtake us."

#### ħ October 24, 1741. After Midday

### <u>Key</u>

Н	K	W	С	L	
1	4	SE	W/N		Topsail wind, chilly; carrying topsails, foresail, mainsail
					reefed.
2	5				
3	4				
4	4 ½	E/S			Strong reef-topsail wind.
5	5				Took second and third reefs in fore-topsail; heavy clouds, wet.
6	4 ½				
7	4 ½		W		
8	4 ½				Clewed up mainsail.
9	5				
10	4 3/4				Rain, heavy passing clouds.
11	4 ½				
12	4 3/4				Snow.
1	5 ½				Clewed up mainsail.
2	5 ½				
3	6	Е			Undersail wind, drizzly, rain.
4	6				
5	6				
6	7 ½	ENE	W/N		Storm, gusts of wind.
7	6 3/4				
8	6 ½				
9	5 3/4	NE	WNW		Squalls, rain, snow.
10	5				Took three reefs in main-topsail.
11	4 ½				Set mainsail.
12	4 ½				Reef-topsail wind, weather the same.

		In		From Vaua					
VC 11/4	R	R DK DL DiK DLo Lat.							Long.
By Dead Reckoning	WNW0°34′W	123	N 46′	W 114.3	177′	50° 10′	142¾	E/S5°28'S	14° 38′

_		1			
Н	K	W	С	L	
1	4 ½	NE	WNW		Reef-topsail wind, drizzly; carrying foresail and mainsail.
2	4				Squalls, snow.
3	3				
4	3 1/2	N			Set mainsail, hauled up fore-topmast-staysail.
5	3 1/2				
6	2 ½				Northerly swell.
7	2 ½			3/4	Stars out, chilly.
8	2 1/2			3/4	Heavy passing clouds.
9	2 1/2			3/4	
10	2 3/2			3/4	Reef-topsail wind.
11	3			3/4	
12	3			3/4	Strong reef-topsail wind, cold.
1	3			3/4	
2	3			3/4	
3	3			3/4	At times the moon is shining.
4	3			3/4	Northerly swell.
5	3	N/W	W/N	1	Large hailstones coming down, cold, heavy passing clouds.
6	3			1	
7	2 3/2			1	
8	2 3/2			1	Clear with passing clouds. At 8 A.M. sighted land covered with snow in NW by N. [109]
9	2 1/2			1	Reef-topsail wind, gusty at times.
10	2 ½			1	
11	2 1/2	NNW	W	1	Clear with passing clouds. Took an observation: zenith distance 66° 24′, declination of the sun 15° 34′, latitude 50° 50′. [110] The land which we sighted in the morning bears now N by W¼W about 8½ German miles. We take this land to be an island and named it St. Markiana. [111]
12	3 1/2			1	

		In 2			From Vaua				
VC 11/4	R	DK	DL	DiK	DLo	Lat.	DGM	R	Long.
By Dead Reckoning	WNW3°04′N	69.6	N 29.7′	W 62.7	98.6′	50° 40′			12° 59′
By Observation	NW/W1°20′W	69.6	N 40'	W 56.9	89.6′	50° 50′	125¾	E/S3°02'S	13° 09′

- [109] Khitrov's journal: "Saw land in NW by N, 8 miles distant, which we took for an island."
- Khitrov's journal: "The island we sighted is high, rocky, treeless, and covered with snow. Latitude 51° 11′..." This refers to the latitude of the ship at 8 A.M., when the island was first sighted (see Waxel's report, p. 275); on the chart (Pl. 1) the October 25 noon position has been plotted accordingly, as this brings the subsequent landfalls into better agreement with the actual conditions than the observed latitude of 50° 50′, which was probably a poor observation, and the recorded day's run of 69.6 knots, which probably underestimated the current and was too low.
- Kiska Island. [Sokolov (*Zapiski Hydrogr. Depart.*, Vol. 9, St. Petersburg, 1851, pp. 394-395) identifies St. Markiana Island as Amchitka and St. Stephen Island, sighted on October 28 (here interpreted as Buldir), as Kiska. If the arc of visibility be plotted of the highest point of each of the two islands (Amchitka: height 1,008 feet, visibility radius 32 knots; Kiska: height 4,050 feet, visibility radius 70 knots) with reference to the probable course of the *St. Peter* as adjusted to the latitude of 51° 11' and the bearing NW by N at the time of sighting, it seems probable, however, that the island seen was Kiska and not Amchitka. This would also seem to be indicated by the characterization of the island as high. "Amchitka is . . . low . . . The offshore navigator can not expect to see Amchitka at all as there are no commanding elevations" (United States Coast Pilot: Alaska. Part II, 1st edition, U. S. Coast and Geodetic Survey, Washington, D. C., 1916, p. 222).—EDIT. NOTE.]

## C October 26, 1741. After Midday

### <u>Key</u>

Н	K	W	С	L	
1	2 3/4	NNW	W	1 1/4	Reef-topsail wind, cloudy, squalls, snow; carrying staysails, topsails, and lower sails.
2	3			1 1/4	
3	2 3/4			1 1/4	
4	2 3/4			1 1/4	Northerly swell. <sup>[112]</sup>
5	2 3/4	N/W	W/N	1 1/4	
6	2 ½			1 1/4	
7	3	NNW	W	1 1/4	Heavy passing clouds and snowstorm.
8	2 3/4			1 1/4	
9	2 3/4			1 1/4	Clear with passing clouds.
10	2 ½			1 1/4	
11	2 ½	N/W	W1/2N	1 ½	Wet.
12	2 3/4			1 ½	
1	2 3/4		W/N	1 ½	
2	2 1/4			1 ½	Heavy passing clouds and rain.
3	2			1 ½	
4	2 1/4		W1/2N	1 ½	Heavy passing clouds, wind in gusts.
5	2 ½	NNW	W	1 ½	
6	2 1/4			1 ½	Snow.
7	2 1/4			1 ½	
8	2 1/4			1 ½	Reef-topsail wind, clear with passing clouds. 30 on the sick list.
9	2 3/4			1 ½	
10	2 ½	N/W	W/N	1 ½	Chilly.
11	2 ½			1 ½	Topsail wind, weather as before.
12	2			1 ½	Topsail wind.

		]	In 24 h			From Vaua			
VC 1½	R	DK	DL	DGM	R	Long.			
By Dead Reckoning	W25°06′N	58.6	N 2.9'	W 58.2	92.6′	50° 53′	111½	E/S4°29'S	11° 36′

[112]

Khitrov's journal: "4 o'clock in the afternoon sighted an island; southern point of it bore true N." [The "island" sighted was probably the southern end of Kiska Island, 1,200 to 1,500 feet high and with a radius of visibility of about 40 knots, and was not recognized as part of the same island of which it was the northern peak, 4,050 feet high and with a radius of visibility of about 70 knots, that had been sighted eight hours before. —EDIT. NOTE.]

Н	K	W	С		L	
1	2 ½	N/W	W½N	1	1/2	Topsail wind, drizzly; hauled up main-topmast- staysail; carrying topsails, foresail, mainsail reefed, staysails, and trysail.
2	2			1	1/2	
3	2 ½	NW/N	W/S	1	1/2	
4	2			2		
5	1	NW	WSW	2		Light wind, drizzly.
6	1			2		
7	1	NW/W	SW/W	2		
8	1			2		
9	1/2			2		Clear with passing clouds.
10	1/2			2		
11		Calm		2		
12	1 3/4	SW/W	NW/W	2		Topgallantsail wind; made the starboard tack.
1	1			1	1/2	
2	2	SW	NW/W <sup>1</sup> / <sub>2</sub> W	1	1/2	Stars out, heavy passing clouds, rain.
3	1 3/4			1	1/2	
4	1 3/4			1	1/2	
5	3	SW/W	NW/W	1	1/4	Topsail wind.
6	4	SW/S	WNW	1		Rain.
7	4					
,	4			1		I have such pains in my feet and hands, owing to the scurvy, that I can with difficulty stand my watch. 32 on the sick list.
8	4			1		the scurvy, that I can with difficulty stand my
						the scurvy, that I can with difficulty stand my
8	4			1		the scurvy, that I can with difficulty stand my
8 9	4 3 3/4			1		the scurvy, that I can with difficulty stand my watch. 32 on the sick list.  Strong reef-topsail wind, drizzly; hauled down

		In	24 hour		From Vaua				
VC 11/4	R	DK	DGM	R	Long.				
By Dead Reckoning	NW/W1°36′ [?]N	57.6	N 27.1′	W 38.2	61′	51° 20′	1001/4	E/S2°18′S	10° 35′

## ♥ October 28, 1741. After Midday

Н	K	W	С	L	
1	3 ½	SW/S	WNW	1	Reef-topsail wind, heavy passing clouds; carrying topsails, foresail, mainsail, and trysail.
2	3 ½			1	
3	3 ½			1	
4	3 ½			1	
5	4			1	Undersail wind. Owing to the squalls we were obliged to ease up on the lanyards to the topmast shrouds; furled topsails.
6	4			1	
7	2	SSW	W/N	3	
8	1 3/4			3	
9	1 ½			3	Drizzly.
10	1 3/4		W½N	3 ½	Wind as before.
11	1 3/4			3 ½	Reef-topsail wind.
12	2			3 ½	Southwesterly swell.
1	1 3/4		W	3 ½	
2	1 ½			3 ½	Wind going down a bit, drizzly, rainy.
3	1 ½			3 ½	
4	1 ½			3 ½	By the will of God Stephen Buldirev, <sup>[113]</sup> naval cooper, died of scurvy.
5	1 ½			3 ½	
6	2 ½			3 ½	Set topsails and topmast-staysails.
7					At 7:30 sighted high land, [114] one point bore N by W½W 2 miles, another point NW½W.
8					
9					Clewed up foresail, mainsail, and trysail because there was little wind.
10					
11					Drizzly, wet; sounded and got 63 fathoms.
12	2 ½	SSE	W/N		Set foresail and mainsail; topgallantsail wind. Of the land sighted earlier, the first point bears ENE 2 miles; near it are three small islands to the east not far apart; the second point NNE¾E 1 mile. We named the island St. Stephen. [115]

		In	From Vaua						
VC 11/4	R	DK	DL	DiK	DLo	Lat.	DGM	R	Long.
By Dead Reckoning	NW/N5°40′W	45	N 34.8′	W 28.6	43′	51° 55′	91½	E/S1°58′E	9° 52′

- [113] Another reading is Stepan Bogdriev. See. however, next footnote and entry under 12 P.M.
- [114] Buldir Island.
- [115] Khitrov's journal: "Land sighted proved to be an island extending WNW-ESE, the western point bearing NNE, the eastern ENE. From it were seen three small islands, distant 3½ or 4 miles. The longest seemed to be 4½ German miles."

Н	K	W	С	L	
1	3 ½	SE/S	W/N		Topsail wind, drizzly, rainy; carrying topsails, foresail, and mainsail.
2	4				
3	4 ½				
4	5 1/4				Gale.
5	5 1/4				Took three reefs in topsails.
6	5 ½				
7	5		W		Drizzly, rainy; furled topsails on account of darkness and heavy gale.
8	4 1/4				
9	4 ½				
10	4 3/4		W/S		
11	4 3/4				Sounded 70 or 80 fathoms but did not strike bottom.
12	4 3/4				
1	4		W		
2	3 3/4				Wind going down, clear with passing clouds.
3	4				
4	4 ½				Sounded in 60 fathoms, no bottom.
5	4 3/4	SSE	W/N		
6	4 3/4				Gale, drizzly, wet.
7	3 ½				
8	3				Topsail wind, cold, air thick.
9	1				35 fathoms of water; because of the fog we could not see anything and therefore hove to; clewed up foresail and mainsail.
10	1/2	S			Sighted a low island the middle of which bore W 1½ miles. [116]
11	4 ½	W	N½W		When the fog lifted we sighted land in the west; set topsails and foresail.
12	4		N		Reef-topsail wind, clear with passing clouds. The island sighted at 10 o'clock bears now WSW 2½ German miles: we named it St. Abraham. Near it is a projection like a cape.

		In	From Vaua						
VC 11/4	R	DK	DL	DiK	DLo	Lat.	DGM	R	Long.
By Dead Reckoning	WNW0°50′W	90	N 35.7′	W 82.8	135′	52° 31′	69¾	E4°44′S	7° 37′

[116] Khitrov's journal: "Sighted an island; northern point W by N, Southern point W by S 3½ miles. At noon the northern point of the island bore WSW."

[117] Easternmost of the Semichi Islands.

## ♀ October 30, 1741. After Midday

#### <u>Key</u>

Н	K	W	С	L	
1	3	W	N/W <sup>3</sup> / <sub>4</sub> W	1 1/4	Reef-topsail wind, drizzly; carrying topsails, foresail, mainsail, trysail.
2	3			1 1/4	
3	2 1/4	W/N	N/W	1 1/4	Topsail wind, weather the same.
4	2 ½			1 ½	Rain.
5	2 1/4			1 ½	
6	2			1 ½	Rain.
7	2 1/4	W	NNW	1 ½	Southwest swell.
8	2			1 ½	
9	2 1/4	W/S	NW/N	1 ½	Reef-topsail wind, clear with passing rains.
10	2 ½			1 ½	
11	2 ½			1 ½	Sounded in 70 fathoms, no bottom.
12	2 1/4			1 ½	
1	2 1/4		S½W	2 3/4	Made the starboard tack.
2	2 ½			2 3/4	
3	2 ½			2 3/4	Clear with passing clouds.
4	1 3/4	WSW	S	3	
5	1	SW/S	W/N	2	Light wind, weather the same; made the port tack.
6	3/4			2	
7	2	SSW	W	1 1/4	[118]
8	3			1 1/4	Reef-topsail wind.
9	2 3/4			1 1/4	Hauled up topmast-staysails.
10	3 1/4			1	Drizzly, wet.
11	4			1	Strong reef-topsail wind.
12	2 3/4			1	

		Iı	From Vaua						
VC 11/4	R	DK	DL	DiK	DLo	Lat.	DGM	R	Long.
By Dead Reckoning	NNW1°18′N	35	N 33'	W 12.8	21'	53° 04′	65½	E2°11′N	7° 16′

[118]

Khitrov's journal gives observed but discarded latitude 52° 27'.

### ħ October 31, 1741. After Midday

# <u>Key</u>

Н	K		W	С		L	
1	3 1	/2	S/W	W³/4S	1	1/4	Reef-topsail wind, drizzly, rain; carrying topsails, foresail, trysail, and staysails.
2	3 1	/2			1	1/4	
3	2 3	4	SW/S	W/N	1	1/4	
4	2 3	4		WNW¹/4W	1	1/2	Hauled down main-topmast-staysail.
5	2 3	/4			1	1/2	
6	2 3	/4	SW/W	NW/W	1	1/2	
7	2 1	/2			1	1/2	Wind as before, heavy passing clouds.
8	2 1	/4		NW½W	1	1/2	
9	2 1	/2			1	1/2	Stars out.
10	2 1	/2			1	1/2	
11	2			NW/W	1	3/4	Topsail wind.
12	2 1	/4			1	3/4	
1	2 1	/4	SW	NW/W <sup>1</sup> / <sub>2</sub> W	1	1/2	Squally clouds; occasionally the stars are seen.
2	2 3	4			1	1/2	At 2:30 made the starboard tack.
3	1 1	/4	SW/W	S/E	3		
4	2				3		
5	2 1	/4	WSW	S	2	3/4	Squally clouds, snow, cold.
6	2				2	3/4	
7	2				2	3/4	
8	1				2	3/4	At 8:30 came about with the wind and made the port tack; unbent the foresail because it was no longer seaworthy and bent on a new one. By the will of God died the Yakutsk soldier Karp Pashennoi, and we lowered him into the sea.
9	1 1	/2	SSW	W	1	3/4	
10	2 1	/2	S/W	W/N	1		
11	4				1		
12	3 1	/2	S	W		1/2	Reef-topsail wind, snow, squally clouds; at times the sun is seen.

		In 24 hours							From Vaua		
VC 11/4	R	DK	DL	DiK	DLo	Lat.	DGM	R	Long.		
By Dead Reckoning	NW/N1°23′W	37½	N 30.7′	W 21.6	36′	53° 35′	603/4	E/N1°32′E	6° 40′		

# ☼ November 1, 1741. After Midday

# <u>Key</u>

Н	1	K	W	С	]	L	
1	1	1/2	WSW	NW	2		Furled topsails; gale blowing, squally clouds; hove to under the main-staysail and trysail.
2	1	1/4	W/N	N½W	5	1/2	
3	1	1/2			5	1/2	Reefed foresail.
4	1	1/4			5	1/2	
5	1	1/2	W	NNW	3	1/2	Undersail wind, cloudy; set foresail and mainsail, hauled down main-staysail.
6	1	3/4			3	1/2	
7	2		W/S	NW/N	3	1/2	Squally clouds, snow; occasionally the stars shine through.
8	2		W	NNW	3	1/2	
9	1	3/4			3	1/2	Squally clouds, hail.
10	1	1/2	W/S	NW/N	3	1/2	
11	1	1/2	SW/W	NW/W	3	1/2	
12	1	1/4	W/S	NW/N	3	1/2	Undersail wind.
1	1	1/4	W	NNW½W	3	1/2	Clear with passing clouds.
2	1	1/2			3	1/2	
3	1	1/2		NNW	3	1/2	
4	1	1/2			3	1/2	Reef-topsail wind, at times comes in puffs.
5	1	1/4			3	1/2	
6	1	3/4		N/W <sup>1</sup> / <sub>2</sub> W	3	1/2	
7	2	1/4		NNW	3	1/2	Set main-topsail.
8	2	1/4			3	1/2	Squally clouds, snow.
9	1	1/2	WNW	N½W	3	1/2	Clear with passing clouds; unbent the main-topsail in order to mend it.
10	2		W/N	N/W <sup>1</sup> / <sub>2</sub> W	3	1/2	[119]
11	1	3/4	W	NNW¹/₄W	3	1/2	
12	1	3/4			3	1/2	Reef-topsail wind; the sun is barely seen.

		Iı	1 24 ho	From Vaua					
VC 11/4	R	DK	DL	DiK	DLo	Lat.	DGM	R	Long.
By Dead Reckoning	NNE7°24′E	37	N 32'	E 18.4	31'	54° 07′	66½	E/N4°39′N	7° 11′

[119]

Khitrov's journal: "On the sick list: the Captain Commander and 36 men. With great difficulty the others manage to run the boat."

### © November 2, 1741. After Midday

# <u>Key</u>

Н	K		W	С		L	
1	1	1/2	W	NNW	3	1/2	Reef-topsail wind, clear with passing clouds.
2	2	1/2			1	3/4	Set topsails reefed; carrying foresail, mainsail, and trysail in addition.
3	2	1/4	W/N	N/W <sup>1</sup> / <sub>2</sub> W	1	1/2	
4	3	1/2			1	1/2	
5	1	1/4	W	SSW	1	3/4	Topgallantsail wind, cloudy; made the starboard tack.
6	1	3/4			1	3/4	
7	1	1/4	SW/W	S/E	2		
8	1		SW/S	W/N	2		Light wind, stars out; made the port tack.
9	1	3/4	SSE	WSW		1/2	
10	2	1/4				1/2	
11	2	1/4				1/2	Stars shining.
12	2	1/2				1/2	Westerly swell.
1	2	1/2	S/E	WSW <sup>1</sup> / <sub>2</sub> W		3/4	Topsail wind.
2	2	3/4				3/4	
3	3	1/2	SSE	WSW			Reef-topsail wind, chilly, drizzly.
4	4						
5	4		SE/S	SW/W			
6	4						I am altogether exhausted from scurvy, and I stand my watch only because of extreme necessity.
7	4						
8	4						
9	4						Southerly swell. By the will of God Ivan Petrov, the naval carpenter, died.
10	4	1/2					
11	3						Strong undersail wind; furled topsails; lowered the dead body into the sea.
12	3						

		In	24 ho	urs			From Vaua			
VC 11/4	R	DK	DL	DiK	DLo	Lat.	DGM	R	Long.	
By Dead Reckoning	W/S5°07′W	48.7	S 5.2'	W 48.4	82′	54° 02′	54½	ENE4°22′E	5° 49′	

# ♂ November 3, 1741. After Midday

# <u>Key</u>

Н	K	W	С	L	
1	3 ½	SSE	SW/W	1	Reef-undersail wind, squally clouds, rain; carrying foresail, mainsail, and trysail.
2	3 ½			1	
3	4	SE		6 ½	Gale, cold, rain.
4	4			6 ½	
5	4			6 ½	
6	1	E/S	S½E	6 ½	Furled foresail and mainsail: hove to on the trysail because of the strong wind. It is dangerous to go on our way especially at night.
7	1			6 ½	
8	1			6 ½	
9	1			6 ½	
10	1			6 ½	
11	1	Е	S/E	6 ½	Wind going down, drizzly, rainy.
12	1			6 ½	
1	1			6 ½	
2	1	E/N	SSE		Rain.
3	1				
4	1	ENE	SE/S½E	6 ½	Undersail wind, clear with passing clouds.
5	1			6 ½	Drizzly, rainy.
6	1			6 ½	
7	3 3/4		WSW		Set fore and main-topsails.
8	3 ½				Strong reef-topsail wind.
9	4				
10	4				Clear with passing clouds.
11	4 ½				Undersail wind.
12	4 ½				Drizzly, heavy easterly swell.

		It	24 hc		From Vaua				
VC 11/4	R	DK	DL	DiK	DLo	Lat.	DGM	R	Long.
By Dead Reckoning	W/S2°17′S	55½	S 13'	W 54	91′	53° 49′	40¾	ENE2°50′E	4° 18′

♥ November 4, 1741. After Midday

Н	K	W	С	L	
1	5	ENE	WSW		Strong reef-undersail wind; carrying main-topsail and foresail. The drummer Osip Chentsov, of the Siberian garrison, died.
2	5 1/4				<i>-</i>
3	4 3/4	NE			
4	4				
5	3 ½				Lowered the dead body into the sea. Furled main-topsail because it was dangerous to have it up at night. According to our calculation the Kamchatka shore is nearing.
6	2 ½				
7	2 ½				
8	2 ½				
9	2				
10	2	NE/N			
11	1 3/4				Topgallantsail wind.
12	1				Light wind; set main-topsail; drizzly, rainy. By the will of God the Siberian soldier Ivan Davidov died of scurvy.
1	1				
2	1				
3	1				
4	1 1/4				Changeable wind.
5	2	ESE			The grenadier Alexei Popov died of scurvy.
6	3				
7	3 ½				Set fore-topsail and mainsail.
8	4				Let out reef in main-topsail. Sighted land, [120] bearing by compass SW by S, 4 German miles. [121] On this land there is a mountain ridge covered with snow. We think this land is Kamchatka; it lies, however, between N and W, and it seems as if the end of it is not far. On the sick list are the Captain Commander, several officers, and 32 of the crew.
9	4		WNW		
10	4 3/4				
11	4				Let out two reefs in main-topsail, clear with passing clouds.
12	3 ½				Took an observation: zenith distance 72° 59′, declination of the sun 18° 29′, latitude 54° 30′. The daily record was adjusted to this observation.

			In 24 l	nours				From Vaua		
VC 11/4	R	DK	DL	DiK	DLo	Lat.	DGM	R	Long.	
By Dead Reckoning	W4°21′N	66	N 5′	W65.7	111.7′	53° 54′			2° 26′	
By Observation	NW6°36′W	66	N 41′	W 51.7	88′	54° 30′	34¾	NE1°20′E	2° 50′	

- [120] Copper Island (Medni Island).
- [121] Khitrov's journal: "Sighted land with high snow-covered mountains SW by S 7 German miles."

Н	K	W	С	L	
1	3	E/N	SSE¾E	1	Reef-topsail wind, clear with passing clouds.
2	3			1	
3	3	ENE	SE	1	Let out reef in fore-topsail.
4	3			1	
5	2 ½	E/N	N/E	1 ½	Tacked. <sup>[122]</sup>
6	2 ½			1 ½	Took second reef in main-topsail.
7	2 ½	ENE	N	1 ½	Clear with passing clouds.
8	2 ½			1 ½	Took all the reefs in topsails, furled fore-topsail.
9	2 3/4			2	Stars out; furled main-topsail; squally clouds, snow, undersail wind.
10	2 ½			2 ½	
11	2 3/4			2 ½	
12	2 ½			2 ½	Squalls; lowered the dead body of the soldier into the water.
1	2 ½			2 ½	
2	2 1/4			2 ½	Drizzly, rainy.
3	2 ½	NE/E	N/W	2 ½	Raw, chilly.
4	2 3/4		N½W	2 ½	Grenadier Ivan Nebaranov died.
5	2	ENE	N	2 ½	Squalls, snow; sighted land; S point SE½E about 3 German miles.
6	2 3/4			2 ½	[123]
7	2 ½			2 ½	Cloudy. On the sick list are the Captain Commander, several officers, and 33 members of the crew and none of the others are in very good health.
8	2 3/4		N½W	2 ½	Captain Commander Bering, his officers, and the crew met to discuss the question of going to the Harbor of St. Peter and St. Paul. We had few men to manage the ship; 12 of our number were dead, 34 were totally disabled from scurvy, only about 10 were able with great difficulty to get about at all and they were not fit for all kinds of sea duty. Among them was Lieutenant Waxel. We have little fresh water. Taking all these factors into consideration it was decided not to go to the Harbor of St. Peter and St. Paul but to take advantage of the wind and steer for the shore in sight in order to save the ship and the men. At 9 o'clock we set the course WSW for the shore.
9	3	NE	WSW		
10	2	NNE			
11	3				Examined the main shrouds on the right side which had

				been damaged, and on that account we were obliged to lower the main yards.
12	3	N		In the same way we examined those on the left side and lowered the main-topmast.

		In	24 hour	From Vaua					
VC 1½	R	DK	DL	DiK	DLo	Lat.	DGM	R	Long.
By Dead Reckoning	NNW6°32′W	30	N 26.3'	W 14.6	25'	54° 56′	371/4	NE/N1°14′E	2° 25′

- [122] Khitrov's journal: "Came about with the wind to get away from the shore. The S point of the sighted land bore SE½E."
- [123] Khitrov's journal: "The Captain Commander, officers, and crew had a meeting and decided to make for the land ahead of us. We could not go on because we had no able-bodied men, our rigging was rotten, and our provisions and water were gone. When this had been agreed upon we came about with the wind and sailed WSW."

# ♀ November 6, 1741. After Midday

Н	K	W	С	L	
1	1 ½	N/E	SW/S		Topgallantsail wind, clear with passing clouds.
2	1 1/2				Hoisted the main-topsail on the cap.
3	1 1/2				
4	1 ½				Sounded and got 37 fathoms; sandy bottom.
5			At anchor		Came into 12 fathoms; sandy bottom; furled sails; dropped small bower anchor and payed out ¾ of a cable.
6					Cable broke at 80 fathoms, and the ship was carried by the surf into 5 fathoms and less; we dropped quickly the spare anchor, the cable of which also parted, and the ship was taken through the surf into 4½ fathoms. We put over the best bower anchor and payed out ¾ of a cable. Because of the darkness we could not get our bearings.
7					
8					
9					
10		Calm			
11					
12		N/E			
1		N			
2		W			Topsail wind, chilly.
3					Clear with passing clouds and snow.
4		S			
5					Clear with passing clouds.
6					One point of the land bears E by S ¾ mile; second point NNW 8 German miles.
7					
8					
9		NNW			There were no able men to send for water, and in addition a heavy swell was running.
10					
11		NW/W			Put over the longboat into the water.
12					Light wind, clear with passing clouds.

			In 24	hours	From Vaua <sup>[124]</sup>				
VC 1½	R	DK	DL	DiK	DLo	Lat.	DGM	R	Long.
By Dead Reckoning	SW½W	6	S 3.8'	W 4.6	7.8′	54° 52′	35¾	SW/S0°38′W	2° 17′

#### [124]

The rhumb here seems to be stated exceptionally as direction *to* Vaua from the ship; from Vaua it would be NE/N0°38′E. The value for the difference in longitude between Vaua and the scene of the *St. Peter's* stranding on Bering Island, 2° 17′, indicates the extent of the error in the reckoning of the ship's position. The true value is about 8° 20′. On the general question of error in longitude, see also Waxel's report, p. 276; Chirikov's report, p. 322; and footnote 22, p. 308.

Н	K	W	С	L	
1		NW/W			Lieutenant Waxel went ashore in the yawl to find fresh water and a suitable place for landing the sick.
2					
3					
4					
5					
6					
7					
8					Hung a lantern over the stern.
9					
10		N			Lieutenant Waxel returned and reported that there was plenty of fresh water but no wood other than driftwood and little of that.
11					
12					
1		N/W			
2					
3					
4		N/E			High wind; 6 inches of water in the hold.
5					
6					
7		E/N			
8					
9		ESE			Warped twice with the best bower anchor to E; heaved the anchor in order to clear it of the spare anchor cable, which had wound itself around the best bower. After clearing we took it on deck. On the sick list are the Captain Commander and 48 others.
10					
11					3
12					

# [125]

Khitrov's journal. From November 7, 1741 to August 9, 1742, inclusive, Khitrov's journal is used. During this period Yushin's journal consists of a general account of happenings. These have, in the following, been inserted in their proper places as footnotes to Khitrov's journal.

H K W C L  SE/S Warped into 3½ fathoms and dropped the best bower and payed out ½ cable. We put out one grappling NE on N and another one E; lowered the foreyards for fear of the wind.  Warped into 3½ fathoms and dropped the best bower and payed out ½ cable. We put out one grappling NE on N and another one E; lowered the foreyards for fear of the wind.  SE/S SE/S SE/S SE/S SE/S SE/S SE/S SE/			_			
cable. We put out one grappling NE on N and another one E; lowered the foreyards for fear of the wind.    Comparison of the wind of the wi	Н	K	W	C	L	
3	1		SE/S			cable. We put out one grappling NE on N and another one E; lowered
4	2					
5         6           7         8           8         SE           9         10           11         12           2         1           3         ESE           4         5           Boatswain Nils Jansen died.           6         7           8         Went ashore and took with me 10 of the sick and the body of the boatswain for burial.           9         10           11         11	3					
6         7           8         SE           9         10           11         11           12         S           1         2           3         ESE           4         4           5         Boatswain Nils Jansen died.           6         7           8         Went ashore and took with me 10 of the sick and the body of the boatswain for burial.           9         10           11         11	4					
7         8         SE           9         10           11         11           12         S           1         1           2         2           3         ESE           4         4           5         Boatswain Nils Jansen died.           6         7           8         Went ashore and took with me 10 of the sick and the body of the boatswain for burial.           9         10           11         11	5					
8         SE           9         10           11         11           12         S           1         2           3         ESE           4         5           5         Boatswain Nils Jansen died.           6         7           8         Went ashore and took with me 10 of the sick and the body of the boatswain for burial.           9         10           11         11	6					
9	7					
10	8		SE			
11         12         S           1         2         3         ESE           4         5         Boatswain Nils Jansen died.           6         7         8         Went ashore and took with me 10 of the sick and the body of the boatswain for burial.           9         10         11         11	9					
12         S           1         2           3         ESE           4         5           Boatswain Nils Jansen died.           6         7           8         Went ashore and took with me 10 of the sick and the body of the boatswain for burial.           9         10           11         11	10					
1 2 3 ESE 4 5 Boatswain Nils Jansen died. 5 Boatswain Nils Jansen died. 6 7 8 Went ashore and took with me 10 of the sick and the body of the boatswain for burial. 9 10 11	11					
2 3 ESE 4 5 Boatswain Nils Jansen died. 5 Boatswain Nils Jansen died. 6 7 Went ashore and took with me 10 of the sick and the body of the boatswain for burial. 9 10 11	12		S			
3 ESE 4 Boatswain Nils Jansen died. 5 Boatswain Nils Jansen died. 7 Went ashore and took with me 10 of the sick and the body of the boatswain for burial. 9 10 11	1					
Boatswain Nils Jansen died.  Boatswain Nils Jansen died.  Went ashore and took with me 10 of the sick and the body of the boatswain for burial.	2					
Boatswain Nils Jansen died.  Boatswain Nils Jansen died.  Went ashore and took with me 10 of the sick and the body of the boatswain for burial.	3		ESE			
6 7 8 Went ashore and took with me 10 of the sick and the body of the boatswain for burial.  9 10 11	4					
Went ashore and took with me 10 of the sick and the body of the boatswain for burial.  9 10 11	5					Boatswain Nils Jansen died.
8 Went ashore and took with me 10 of the sick and the body of the boatswain for burial.  9 10 11	6					
boatswain for burial.    9	7					
10 11 11 1 1 1 1 1 1 1 1 1 1 1 1 1 1 1	8					
11	9					
	10					
The boat returned from shore.	11					
	12					The boat returned from shore.

### © November 9, 1741. After Midday

Н	K	W	С	L	
1					High wind.
2		NE			Took the Captain Commander ashore.
3					
4					
5					
6		NNW			
7					
8					Boat returned from shore; took out of the hold a spare anchor, put it in place of the other spare anchor, and dropped it NE.
9					
10					
11					
12					
1					
2					
3					
4					
5					Light snow, chilly.
6					
7					
8					Lowered topmast, topsail yards; did not unbend the sails.
9					
10					
11					
12					

Н	K	W	С	L	
1		NNW			High wind.
2					Lieutenant Waxel, I, and six of the crew went ashore to set up tents for the sick.
3					
4					
5					
6					
7					
8					Assistant Constable Roselius, with two men, followed the beach N in order to see whether there are any people living here.
9					
10					
11					
12					
1					
2					
3					
4					
5					
6					
7					
8		N			
9					The boat returned from shore with the same men who went in it except the assistant constable. Heaved in the hawser of the best bower on the right side.
10					
11					
12					

### ♥ November 11, 1741. After Midday

Н	K	W	С	L	
1		NNE			Moderate breeze, drizzly.
2					
3					
4		NE			Boatswain's Mate Ivan [Ivanov] was sent ashore with five men to put up tents out of the sails for the sick.
5					
6					
7					
8					
9					
10					10 o'clock died the trumpeter Mikhail Toroptsov.
11					
12					
1					
2					
3					
4					
5					
6					Snow.
7					
8					
9					
10					Hail and disagreeable weather.
11					
12		NNE			Chilly.

### 의 November 12, 1741. After Midday

Н	K	W	С	L	
1		N			Light wind.
2					
3					
4					
5					
6		NNW			
7					
8					
9					
10		N			
11					
12					Chilly, snowy; at times moon is seen.
1					
2					
3					
4		N/E			
5					
6					
7					
8					
9					
10					
11					
12					At times sun is visible.

# ♀ November 13, 1741. After Midday

Н	K	W	С	L	
1		N/E			Cloudy.
2					
3					
4		NE/E			Fresh breeze.
5					
6					
7					
8					
9					
10					
11					
12					Hung out two lights on the main shrouds as a signal for the boat to come from shore.
1					
2					
3					
4					
5					
6					
7					
8					Frost, snow. Signaled with ensign for the boat to come for we have only one barrel of water on board.
9					
10					
11					
12					

### ħ November 14, 1741. After Midday

Н	K	W	С	L	
1		N			Drizzly, snow, fresh breeze.
2					
3					
4					
5					
6					
7					
8					Hoisted two lanterns as a signal for the boat to come.
9					
10					
11					
12		N/W			
1					
2					
3					
4					
5					
6					
7					
8					Signaled from ensign staff.
9					
10					
11					
12					Wind as before.

Н	K	W	С	L	
1		NW			Light air. Boat came with a barrel of water, returned to shore with 7 sick men. Sailor Ivan Emelianov, the cannoneer Ilya Dergachev, and the Siberian soldier Vasili Popkov died on board before they could be removed ashore. Sailor Seliverst Tarakanov died as he was being landed.
2					
3					
4					
5					
6					
7					
8					
9					
10					
11					
12					
1					
2					
3					
4					
5					
6		NNW			
7					
8					
9					
10					
11					
12					

### © November 16, 1741. After Midday

R   K   W   C   L						
2   3   4   NNE   Strong wind and heavy sea which frequently washes over our deck.  5   6   7   8   9   10   11   12   1   12   1   12   1   1   1	H	K	W	С	L	
NNE   Strong wind and heavy sea which frequently washes over our deck.	1		N			Fresh breeze.
NNE   Strong wind and heavy sea which frequently washes over our deck.	2					
5 6 7 8 9 10 11 12 1 1 1 1 1 1 1 1 1 1 1 1 1 1 1	3					
6	4		NNE			Strong wind and heavy sea which frequently washes over our deck.
7 8 9 10 10 11 1 12 1 1 1 1 1 1 1 1 1 1 1 1 1	5					
8 9 10 11 12 1 1 2 3 4 5 6 7 8 NE/N On account of the frost the boat and the rigging are iced. The Siberian soldier Savin Stepanov, who died on board, was taken ashore.	6					
9 10 11 12 12 1 1 2 2 3 3 4 4 5 5 6 6 7 7 8 NE/N On account of the frost the boat and the rigging are iced. The Siberian soldier Savin Stepanov, who died on board, was taken ashore.	7					
10 11 12 1 1 2 3 4 5 6 7 8 NE/N On account of the frost the boat and the rigging are iced. The Siberian soldier Savin Stepanov, who died on board, was taken ashore.	8					
11	9					
12 1 2 3 4 5 6 7 8 NE/N On account of the frost the boat and the rigging are iced. The Siberian soldier Savin Stepanov, who died on board, was taken ashore.	10					
1 2 3 4 5 5 6 7 7 8 NE/N On account of the frost the boat and the rigging are iced. The Siberian soldier Savin Stepanov, who died on board, was taken ashore.	11					
2 3 4 5 6 7 8 NE/N On account of the frost the boat and the rigging are iced. The Siberian soldier Savin Stepanov, who died on board, was taken ashore.	12					
3 4 5 6 7 8 NE/N On account of the frost the boat and the rigging are iced. The Siberian soldier Savin Stepanov, who died on board, was taken ashore.	1					
4 5 6 7 8 NE/N On account of the frost the boat and the rigging are iced. The Siberian soldier Savin Stepanov, who died on board, was taken ashore.	2					
5 6 7 8 NE/N On account of the frost the boat and the rigging are iced. The Siberian soldier Savin Stepanov, who died on board, was taken ashore.	3					
7 On account of the frost the boat and the rigging are iced. The Siberian soldier Savin Stepanov, who died on board, was taken ashore.	4					
7  8 NE/N  On account of the frost the boat and the rigging are iced. The Siberian soldier Savin Stepanov, who died on board, was taken ashore.	5					
8 NE/N On account of the frost the boat and the rigging are iced. The Siberian soldier Savin Stepanov, who died on board, was taken ashore.	6					
Siberian soldier Savin Stepanov, who died on board, was taken ashore.	7					
	8		NE/N			Siberian soldier Savin Stepanov, who died on board, was taken
10	9					
	10					
11	11					
12	12					

# ♂ November 17, 1741. After Midday

Н	K	W	C	L	
1		NE			Went ashore in the yawl.
2					
3					
4					
5					
6					
7					
8					
9					
10					
11					
12					
1					
2					
3					
4					
5					
6					
7					
8					During the day the sea poured into our ship over the sides and near the forecastle.
9					
10					
11					
12					A strong wind blew, and the air was chilly.

### ♥ November 18, 1741. After Midday

Н	K	W	С	L	
1		NE/E			Strong wind.
2					
3					
4					
5					
6					
7					
8					
9					
10					
11					
12					Wind died down a bit near midnight, stars shining, cold.
1					
2					
3					
4					
5					
6					
7					
8					
9					
10					
11					
12					Signaled with ensign for the boat to come.

### 의 November 19, 1741. After Midday

Н	K	W	С	L	
	K			L	T:1/ : 1: 1
1		S			Light air, drizzly, uncomfortable weather.
2					
3					
4					The boat has not yet returned from shore, and there are only four buckets of water on board.
5					
6					
7					
8					
9					
10					
11					
12					
1					
2					
3					
4		NNE			
5					
6					Spare anchor is fouled; and we stand on one anchor, the best bower. Fired three guns; flew a red flag from main shrouds to call the boat. Sailor Nikita Ovtsin died.
7					
8					
9					
10					
11					
12					

# ♀ November 20, 1741. After Midday

Н	K	W	С	L	
1		SE			Light air, drizzly.
2					
3					
4		Е			
5					
6					
7					
8					Snow.
9					
10					
11					
12					Lowered into the sea the dead bodies on board.
1					
2					
3					
4					
5					
6					
7					
8					Light air. Sailor Mark Antipin died ashore.
9					
10					
11					
12					

Н	K	W	С	L	
1					This day Lieutenant Waxel and the other men who were ill left the ship and went ashore. There remained on board Assistant Constable Roselius and the Siberian soldier Ignatius Ivonik.
2					
3					
4					
5					
6					
7					
8					
9					
10					
11					
12					
1					
2					
3					
4					
5					
6					Captain Commander ordered that Lieutenant Waxel with all the members of the crew should hold a consultation as to the best way of saving the ship.
7					
8					
9					
10					
11					
12					

# ☼ November 22, 1741. After Midday

Н	K	W	С	L	
1					This day there died on shore the navigator Andreyan Eselberg. On
					account of sickness I had to stop keeping a regular journal and am just making notes like this.
2					
3					
4					
5					
6					
7					
8					
9					
10					
11					
12					
1					
2					
3					
4					
5					
6					
7					
8					
9					
10					
11					
12					

### © November 23, 1741. After Midday

Н	K	W	С	L	
1					This day we handed to the Captain Commander a report on the saving of the ship. It is signed by Lieutenant Waxel, by me, and by all the lower
					officers and crew. An exact copy of the report follows.
2					
3					
4					
5					
6					
7					
8					
9					
10					
11					
12					
1					
2					
3					
4					
5					
6					
7					
8					
9					
10					
11					
12					

#### November 23, 1741

#### REPORT ON SAVING THE SHIP

To His Highness Captain Commander Ivan Ivanovich Bering:

On November 21, 1741, your highness ordered me, the undersigned, to consult with the higher officers and the crew as to the best way of saving the *St. Peter* with the provisions and material on board and also as to a place where she might be hauled up for the winter. In accordance with your order I, Fleet Master Sofron Khitrov, all lower officers, and members of the crew met on November 22 to discuss these points.

- 1. The *St. Peter* has one anchor out, the best bower, and its cable is not very dependable. We have no other anchors or grapplings aside from the 8-pood grappling. As you know, the ship lies out in the open sea and if a strong wind should come up from the east, southeast, west or northwest, one anchor would not hold. On the east, north, and west there are rocky reefs. If a strong wind should blow up from the south, or from between south and west, the ship would be driven out to sea.
- 2. We therefore agreed that at high tide the boat should be hauled up on the sandy beach facing it and made fast with hawsers. The water casks should not be emptied, the ballast should not be taken out, and the cargo should not be disturbed now; all these things can be done later in the winter, if nothing interferes. In order to save the provisions from the water in the ship, cables should be put under them.

We have no other suggestion to make, and we leave the matter for your highness' decision. Something must be done at once to save the vessel because of the winds, which may cause us to lose both the ship and supplies.

Lieutenant Sven Waxel
Fleet Master Sofron Khitrov
Assistant Navigator Kharlam Yushin
Assistant Skipper Nikita Khotyaintsov
Assistant Constable Boris Roselius
Boatswain's Mate Alexei Ivanov

For the quartermaster, Luka Alexeiev, for all the crew, and for himself the sailor Timofei Anchiugov signed.

On the above written report on the saving of the *St. Peter*, I received, this 23rd day of November, an order from the Captain Commander to carry out the recommendations of the report at the very first opportunity. I am now waiting for favorable weather to do so.

November 24, 1741

Strong wind, impossible to go aboard.

November 25, 1741

Strong wind, impossible to go aboard.

#### November 26, 1741<sup>[126]</sup>

Today I am quite ill with scurvy and can barely stand on my feet. Nevertheless, this morning I went to the boatswain's mate, Alexei Ivanov, and [told him to go] to the Captain Commander and say that I am ready to go aboard the ship in order to lay it up if this can be done. The Captain Commander told Ivanov that in case the ship could not be hauled up we should at least bring ashore as much of the provisions as we could. When I walked down to the beach to go on board I was told by the abovementioned Ivanov, who was on watch that day, that he had only five able-bodied men. In pushing out the yawl one of them, the soldier Elizar Zaikov, got wet and had to go back to the tent; and this left four men, namely the sailor Timofei Anchiugov, the soldier Grigori Izmailov, the Kamchatka servant Ivan Partinyagin, and the Chukchi and Koriak interpreter Alexei Lazukov. They were so weak that I realized that they could never weigh the best bower anchor. In addition, the wind was between north and west straight on the rocky reef which lay from the ship between south and east not more than 150 fathoms away.

The shrouds and yards were also down. Although we might have enlisted a few more men, yet because of the reef and the wind it did not seem safe to try to lay up the ship as we had recommended in the report. When I saw the impossibility of carrying out the task I went to Lieutenant Waxel and verbally explained the situation. He told me to report to the Captain Commander, which I did at ten o'clock in the morning and gave him the reasons already mentioned. When I left him I went to see the sailor Dimitri Ovtsin who acted as the captain's adjutant, and told him to make a written statement of what has taken place and enumerate the reasons I gave.

[<u>126</u>]

Yushin's journal:

#### Various Happenings in 1741 After November 6

This month from the 6th to the 22nd we had at times fair wind and weather, but at other times the winds were so strong that it was impossible to come ashore. The sick were landed, and huts were made for them by digging holes in the ground and covering them over with sails. After the 22nd we were all ashore and the *St. Peter* was at anchor without a man on board, for there was no one well enough to stand watch or to unrig the ship; some of the men could not even move from their places and others were at the point of death.

According to our reckoning we were in Kamchatka, and therefore the assistant constable Roselius, with two men from Kamchatka, was sent north to examine the shore. Roselius returned in six days, after having walked more than 50 versts, because he and his men were so exhausted that they could not go farther.

#### November 27, 1741

Today I was so ill that I could not leave the tent for any reason. In the same tent are Lieutenant Waxel and a number of the crew.

{p. 230}

DEATH OF BERING

I was told this morning that during the northeast storm the anchor cable broke and the *St. Peter* was driven ashore on the spot where we had planned to lay her up.

December 1, 1741

Captain Commander Bering sent the sailor Timofei Anchiugov with two men to examine the shore and to determine whether we are on the mainland or on some island. They were also to keep a lookout for forests.

December 4, 1741

The calker Alexei Klementev died.

December 8, 1741

5 A.M. Captain Commander Bering died, and Lieutenant Waxel succeeded to the command.

December 9, 1741

Assistant Skipper Nikita Khotyaintsov died.

December 17, 1741

Grenadier Ivan Tretyakov died.

December 27, 1741<sup>[127]</sup>

Cannoneer Prokofei Efintsov died.

The sailor Timofei Anchiugov returned without bringing any information about the land [we are on].

[127]

Yushin's journal:

THE MONTH OR DECEMBER, 1741

By the will of God a strong NE wind broke the cable and drove the ship ashore near us. Its left side below the water line was badly damaged, the rudder was lost, and it suffered other injuries as well.

The sailor Anchiugov, with the two men from Kamchatka already mentioned, were ordered south to obtain information. He was gone about four weeks but did not learn anything definite. He said that he thought that we were on an island. He could not follow the shore for any considerable distance because of the cliffs. He reported seeing many herds of sea otters. At the end of December I began to recover somewhat from my illness.

January 2, 1742

The soldier Fedor Panov died.

January 7, 1742

#### January 18, 1742

#### STATEMENT ON THE CONDITION OF THE SHIP

Lieutenant Waxel, Master Khitrov, the lower officers and crew of the *St. Peter* met on this day to inspect the ship and determine whether it is fit for the continuation of our voyage. The condition of the ship was as follows:

- 1. The bottom, keel, sternpost and stem were all damaged, and the rudder was carried out to sea.
- 2. There was not a single anchor for the voyage, and there was no hope that we could recover one of those lost.
- 3. The rigging, shrouds, cables are not to be depended on; they snap and tear, and some are already torn.
- 4. It is impossible that the ship could be moved from its present position because it is already deeply buried in the sand.
  - 5. Below the water line on the left side there is a crack crossways.

Therefore, the ship is not fit for a continuation of our voyage further.

Lieutenant Sven Waxel Master Sofron Khitrov

All the lower officers and crew of the St. Peter, except the sailor Dimitri Ovtsin, signed this.

#### COUNTERSTATEMENT BY THE SAILOR DIMITRI OVTSIN

To His Highness Lieutenant Waxel:

You commanded that the crew should meet on January 22 to sign the report that the *St. Peter* is no longer fit for our voyage, and these were the reasons given.

- 1. The bottom, keel, sternpost, and stem were damaged, and the rudder was gone, and it is impossible to examine the inside because of the water in the hold.
  - 2. We have not a single anchor, and there is no hope of finding one.
- 3. The rigging, shrouds, ropes are not to be depended on, for they break and in many places are already broken.
- 4. It is not probable that the ship can be moved from its place, since it is deeply buried in the sand.
- 5. Below the waterline there is a crack crossways. Therefore, the ship is unfit for further service.

On these points I should like to comment to your highness:

- 1. The sternpost and stem are not so badly injured that they cannot be repaired; although the false stem is gone, another can be made. As to the condition of the bottom, it can hardly be ascertained now owing to the snow and ice. Another rudder can be made, and timber for that purpose could probably be found.
- 2. We have not yet tried to recover the anchors, and it is not too much to expect that they may be found in summer. In the spring the winds are surely not as bad as in the fall, and the weather may become favorable so that we could get the ship in a position to repair it.
- 3. Some of the bad rigging could be repaired, other parts could be replaced from the stores; we have also spare ropes in case of need. If, of the four anchors, we find two, we should have enough for our purpose.

{p. 232}

- 4. Because of the snow and ice it is difficult to say whether the ship can be floated; if it can be floated, it can be repaired and used with the help of Almighty God.
- 5. At present it is difficult to say how badly damaged the bottom is; and, even if it were, it could be repaired.

These are my views, and these are the reasons why I refuse to sign the report to the effect that the ship was unfit for further service.

Sailor DIMITRI OVTSIN

January 27, 1742.

### January 29, 1742

#### REBUTTAL

Lieutenant Waxel, Fleet Master Khitrov, all the lower officers and members of the crew of the *St. Peter* met today to listen to the reading of the statement of Dimitri Ovtsin which he handed to Lieutenant Waxel on January 27 of this year. In this document Ovtsin said that he hoped that the *St. Peter* could be saved, that it could be floated, that the damage could be repaired, that is to say the stem and everything else, that a new rudder could be made out of timber to be found on the island, and that the anchors lost at sea near here could be recovered. After listening to his statement and reasons they were rejected by all who were present, because on January 18 they had examined the ship and found it unseaworthy. A report on this subject had been made and was signed by the officers and crew. Even if the ship were sound it could not be floated since we have no anchor, no timber, and not enough men for such work. Taking all this into consideration it was agreed (Ovtsin dissenting) that in March the *St. Peter* should be broken up and out of the wreck some kind of small vessel should be made to take us to Kamchatka. In the meantime we should watch for an opportunity when the weather is favorable to empty out the water from the hold and to inspect again the ship with a view of determining its seaworthiness.

Lieutenant SVEN WAXEL

Master SOFRON KHITROV and
all the officers and men except
the Sailor Ovtsin

### February 23, 1742

Assistant Navigator Yushin with four men was ordered to follow the shore to latitude 56° 10′ N, which was the position of the mouth of the Kamchatka River. On the way he was to make a careful observation of the country.

#### March 8, 1742

Yushin and his party returned and reported that he had not gone farther than 70 versts from our camp because his advance was blocked by a rocky bluff which could not be passed even at low water. A fierce blizzard interfered also. Yushin said that when he was about 50 versts from camp he sighted land to the eastward, about 10 miles away, which seemed like an island.<sup>[127a]</sup>

[<u>127a</u>]

See bracketed statement in third paragraph from bottom of p. 237.

{p. 233}

#### March 10, 1742

Lieutenant Waxel, Fleet Master Khitrov, all the lower officers, and the crew had another meeting to discuss Yushin's report. Since it told them nothing definite about the land, it was decided to send another party under the boatswain's mate Alexei Ivanov.

### March 15, 1742

Ivanov with four men was sent along the shore to explore the land.

#### March 19, 1742

Ivanov came back and reported that bluffs blocked his way to the westward.

#### March 22, 1742

Ivanov was sent out again with instructions to exert himself to the utmost to proceed farther and secure some reliable information.

#### April 7, 1742

Ivanov and his party returned and reported that we were on an island because he had doubled the northern cape on the other side, which is about 150 versts from our camp.

#### April 9, 1742

### DECISION MADE ON DETERMINATION THAT LAND IS AN ISLAND

Lieutenant Waxel, Fleet Master Sofron Khitrov, Doctor Georg Steller, all the lower officers and crew of the *St. Peter* met to discuss the report of Ivanov. He said that the land on which we live is an island because he had doubled the last northern cape on the western side and it was therefore evident that we were on an island.

In order to reach Kamchatka it was decided to break up the *St. Peter* because it was not fit for further sea service, because it cannot be floated, and because of other reasons already

mentioned, and make out of it some kind of small vessel.

It was agreed that during the period of the vessel's construction a number of our men under the leadership of Yushin should be detailed to hunt and to supply the camp with meat. Whatever they got should be divided equally among all according to the size of each group. From the stores of flour left after the April distribution, 10 sacks should be set aside for the Kamchatka voyage. Until the voyage, the allowance should be reduced below that which had been allowed

Lieutenant SVEN WAXEL
Fleet Master SOFRON KHITROV and all the men

May 2, 1742

Lieutenant Waxel, Fleet Master Khitrov, the lower officers, and some members of the crew looked about for a suitable place for building and launching a boat. Such a spot was found on the beach directly in front of the ship.

{p. 234}

May 6, 1742

With God's help we began the building of the ship by erecting the stem and the stern post. It is to have a length of 36 feet, a 12-foot beam, and depth of 5 feet 3 inches.

July 1, 1742

I started along the beach toward S in order to examine the channel between us and the islands [128] sighted and to see whether we could use it when we sailed from here. I was also anxious to learn whether there was some good harbor along the coast. Alexei Ivanov went in the yawl to see if he could find the anchors, but did not locate any except the 8-pood grappling.

[<u>128</u>]

Khitrov was under the impression that Copper Island was two islands. See bracketed statement in <u>next-to-last paragraph on p. 237</u>.

July 9, 1742

About 7 P.M. I returned with my party. We found a channel between the islands but no harbor. I should say that it is about 50 versts to the southern cape.

July 13, 1742

Alexei Ivanov went again to look for the anchors but was unsuccessful. Weather clear and sunshiny. I received an order to make an inventory of all that we are to leave on the island.

July 15, 1742

Light air from W, weather clear and sunshiny. When the ship was broken up Lieutenant Waxel, I, the lower officers, and those members of the crew who were engaged in the work inspected her and found that she was injured in twelve places.

Yushin went in search of the anchors and did not find them.

Light air from SW, fine weather.

Midshipman Ivan Sint handed in his report of July 1, and with it was a list of the baggage and provisions each person had. The following is an exact copy:

{p. 235}

LIST OF BAGGAGE OF EACH MEMBER OF THE EXPEDITION

Rank and Name	Poods	Pound
Officers		
Lieutenant Sven Waxel	20	
Master Sofron Khitrov	12	
Adjunct Steller	10	
Ass't Navigator Kharlam Yushin	4	
Ass't Constable Boris Roselius	6	
Ass't Surgeon Matis Betge	6	
Surgeon Apprentice Arkhip Konavalov	3	
Boatswain's Mate Alexei Ivanov	7	
Midshipman Ivan Sint	5	
Boatswain's Mate helper Luka Alexeiev	3	
Cannoneer Michael Chechuev	2	2
Andrei Kransnoi	2	2
Gulakhition Ivanov	2	
Soldier Ignatius Ivonik	3	2
Sailors		
Vasili Perfieev	5	
Vasili Avechin	2	2
Ivan Semenov	3	2
Lavrenti Smetanik	2	2
Dimitri Ovtsin	5	
Timofei Anchiugov	2	
Dimitri Alavenishkov	3	2
Stepan Nikiforov	2	2
Cooper Vasili Severgin	2	
Sailmaker Denis Sarokin	2	2
Blacksmith Dimitri Kuleksa	20	2
Trumpeter Martin Vasilev	3	
Siberian Carpenters		
Prokofei Chekalov	3	
Sava Starodubtsov	3	
Jeremiah Tonkikh	3	
Servants of the Captain Commander		
Ivan Maltsan	3	

Maffei Kukushkin	1	20
Soldiers		
Maffei Antropov	3	20
Fedor Darafeev	3	20
Elizar Zykov	3	20
Ivan Okulov	2	20
Grigori Kaigorodal	3	20
Grigori Ismailov	2	20
Stepan Zhegalov	3	20
Astafei Baiarkin	2	20
Dimitri Kalodin	2	20
The Corporal of Okhotsk Harbor		
Frederic Plenisner	5	
Employees of Kamchatka Fort		
Ivan Partinyagin	3	
Alexei Lazukov	2	
Cossack's son Peter Verkhaturov	2	
	_	
Employee of Upper Kamchatka Fort		
Toma Lepekhin	2	
Total of baggage and provisions in possession of all ranks	186	0

{p. 236}

#### August 1, 1742

#### DECISION ON DISPOSITION OF SUPPLIES

Lieutenant Waxel, Fleet Master Khitrov, all lower officers and members of the crew of the *St. Peter* met. Our ship with God's help will soon be finished. The question came up what to do with all the supplies and materials on hand which we cannot take along for the following reasons.

- 1. To take all that material along would oblige us to leave behind half or more of the crew, and to leave these men on an unknown and uninhabited island is dangerous. There is little food to be had here aside from what may be obtained by hunting sea animals, and even this source cannot be depended upon. Since our coming the game has been frightened away and driven off, and one may not in the future rely on hunting.
- 2. Of the materials and other supplies on hand only a small part could be taken along, but owing to the autumn storms of this region it would not be safe to overload our vessel. A

large part of the supplies and materials is worthless and rotten, as may be seen from the inventory<sup>[129]</sup> made out by Fleet Master Khitrov.

- 3. Although a small part of the above-mentioned material is good, yet it is not worth while to leave some one to watch it, because the island is uninhabited.
- 4. If we should leave a guard, we should have to come after him next year. There is no harbor here, nothing but rocks and reefs and the open sea, and there is great danger of wrecking the vessel.
- 5. Taking all these arguments into consideration, the undersigned have unanimously agreed to leave no one behind. Of the materials we should take iron enough to serve as ballast; of supplies, water, several casks of sea cow meat, and such other things as we need for the voyage.

All else should be left in the warehouses to be constructed.

Lieutenant SVEN WAXEL, Fleet Master SOFRON KHITROV, all the lower officers and crew

[<u>129</u>]

The inventory exists but has not been included in the present work.

DESCRIPTION OF BERING ISLAND<sup>[130]</sup>

(A Description of the Island On Which We Lived From November, 1741, To August 13, 1742, [to which are added] Certain Observations Which I Made.)

By agreement with Lieutenant Waxel I called the island "Bering Island" after the late Captain Commander Vitus Bering, who died and was buried there.

This island extended from latitude 54° to 56° N, that is from the southern cape, which we called Manati, that is to say Sea Cow. The island lies between NNW [and SSE?] and is about 130 versts long and from 7 to 10 versts wide. There are {p. 237} no habitations on the island and no signs that there ever were any. It is a treeless region; there is no wood on it at all except in a few spots where a few willows grow, and they are so small that they are worthless for [fire] wood. There are mountain ridges, many volcanoes, and rocky bluffs; and therefore [it is] quite unsafe for ships to come near. The shore is everywhere rocky, some of the rocks extend a verst or more into the sea. In high water they are covered up, and in low water they are exposed. In those places where the shore is not rocky a heavy surf runs. There is no spot where a vessel drawing five or six feet of water may winter. We put ourselves to a great deal of trouble in looking for such a place—the boatswain's mate, Alexei Ivanov, was sent to the northern cape, and I went to the southern. There is only one spot, on the other [W] side of the island from our camp, where a vessel might go in. There is a lake over there which has an outlet to the sea, and in time of high water a ship might enter the lake and remain during the winter. But one cannot be sure even of this; for each year the old channel fills up, and a new channel is formed. Whether the entrance is always as [open?] as when we were there it is impossible to say.

When the west wind blew, it brought from Kamchatka to this island building timber which had been in use, [such as] smashed boats and Koriak deer sleds. When the east wind

blew it brought from America big pine trees, oars, and weapons such as are used by the natives of America but not by those of Kamchatka.

When the weather was clear many of our men claimed that from the western side of our island they saw more than once snow-covered volcanoes to the westward. We assumed from our reckoning that they must be on Kamchatka but we could not be sure.

During the whole time that we were on this island we suffered great hardships. Our habitations were holes in the sand covered over with sails. We had to search the beach for driftwood, which we had to carry on our shoulders 10 and 12 versts. At that very time nearly all of us were very ill with scurvy which hung on so long that some of the men did not completely recover until spring, when green grass {p. 238} appeared, which grass is known in Kamchatka as sweet grass and from which the government there manufactures a kind of wine. It tastes something like Russian borshch. [131] We used this grass as well as other grasses for food. We had no provisions and had to secure our food with great trouble, and such as we found was bad and unfit for human beings. We were obliged to go along the beach 20 and 30 versts in the hope of killing a sea otter, sea lion, or hair seal. On seeing them we would steal up behind them as they were on the beach or on the rocks, when the tide was out, and kill them with clubs, and having killed them we tied them on ourselves with a load in front and a load behind. If for some reason we could not hunt these animals we were forced to find and eat dead ones, such as whales and sea cows, which had been cast up by the sea. During the winter we hunted the animals so hard that they became frightened, and by spring they were quite a distance from our camp. Just then large herds of fur seals came to breed on the other side of the island. They were so numerous on the western side that during the breeding season two or three men could barely get by them in safety, for at that period they are quite savage and attack people. Sometimes the men, in order to get to their destinations, had to cross over the mountain ridges, for they could not get around the beach on account of these animals. Their flesh was quite distasteful, and the longer we ate it the less we liked it. We then turned to hunting the sea cow and did it in the following manner. This animal does not stay far out at sea but keeps close to shore. Its back is above water, and with the flood tide it moves toward the shore to feed on the sea cabbage. As the tide goes out the sea cow goes along so as not to get stranded, being such a large animal. At the time when it was nearing the shore our men in the longboat would pull up close to it, and one of them, standing in the bow, hurled at it a large iron harpoon with sharp teeth. To the harpoon was made fast a cable from 4 to 5 inches in thickness, which cable was held by 20 men who were ashore. When the harpoon had penetrated the flesh and held, the men on shore pulled with all their might while the men in the boat went up close to the animal, cutting and stabbing with sharp iron weapons in order to weaken it and prevent it from breaking the rope, which sometimes happened. This cow is so powerful that it took all these men to hold her. Counting meat and fat, the sea cow gives about 200 poods. [132] From the time on when we began hunting the sea cow we were not in want. Of all the animals mentioned above the flesh of the cow is the best tasting. We brought with us to Kamchatka a considerable quantity of it salted.

At times the winds on the island are so strong that a person can with difficulty keep on his feet. We concluded that these winds are due to the high mountains and deep valleys. I may say that, owing to these winds, the snow in the air, and the blizzards blowing off the mountains, we seldom saw a beautiful or clear day from December to March. From March on, during the spring and summer, there are heavy and continuous fogs and wet weather so that we seldom saw a pleasant day during this period. This kind of weather greatly

interfered with the speed of our shipbuilding. In addition, the men were in such poor condition and so undisciplined that it was not safe to order them around, but everything had to be done by common consent. On this island there are no minerals or metals, for Adjunct Steller was sent purposely around the island without finding anything. There are no land animals on the island aside from the blue foxes. There are all kinds of land and sea birds.

### Various Happenings in 1742

On different days and months we secured information which led us to believe that we were on an island. This island is about eighteen German miles long and its axis lies NW and SE. It is wider in the north than in the south, averaging, from N to S, 15, 10, 8, and 6 versts. It is impossible to go around some parts of the island on account of the cliffs and rocky beaches, which I myself saw in many places. There are some bays around the island. It is not safe to approach the island nearer than about 5 versts. Across from our camp, or on the south side, there is a lake about 1 verst in circumference, and out of the lake a river flows into the sea. This river is about 100 fathoms in length and 15 in width. I think that a small vessel, drawing not more than 5 feet of water, could enter this stream at high tide during the months of May and June. In the autumn the mouth of the river is covered with driftwood, and the surf plays there. The lake is deep enough, I think. I have sounded and got 3 feet [along the shore?], and at the mouth of the river the depth is 6 feet. On the western side of the island there is a breeding place for fur seals and sea lions. They came in the beginning of April, and soon their large numbers covered the beach. We used them for food when the sea otters became scarce in the spring.

By common consent we began to break up the *St. Peter* in April, and in May we laid the keel of the new vessel, which measured 36 feet at the keel. Ten men were detailed for shipbuilding, the others, petty officers and crew, broke up the old ship and brought the meat from the south side, a distance of about 15 versts over the hills. Each man carried about 2 poods, and it was hard work. An additional hardship was the fact that we ran out of shoes. From the middle of June we began to hunt the sea cow. These are huge beasts, each giving from 50 to 60 poods of meat and even a greater amount of fat. They have two forefeet and [ . . ? ]

#### POSITION OF BERING ISLAND

In the north there is a cape NNW 8 German miles. From this cape there is a projection NW 5 miles. To the south of us there is a point ESE½E ¾ of a mile. From this point the shore continues south 4 miles. From that point the shore extends NW to the northern point.

About 10 German miles away, in the direction NE by N from Bering's Cross, there is an island which is not seen at all times. [There is no island in the direction indicated, and what Yushin saw was probably a cloud bank. Chirikov tells of sighting land on June 26-27, which, on further examination, proved to be a cloud bank].

Another Island is seen  $E\frac{3}{4}N$  6 German miles, a third island E by S 7 German miles. These two islands extend NE and SW; they seem to be small but very high. [In the direction indicated there is only one island. Copper Island, which, when viewed from Bering Island, looks like two islands and is so noted on the early charts.]

The latitude of Bering's Cross, when I took it on the 7th day of July, was  $55^{\circ}$  05' N, variation of the compass  $13^{\circ}$  58', which I accepted as  $1\frac{1}{4}$  rhumb E.

- [131] A soup usually made out of beet root.
- [<u>132</u>] 7,200 lbs.

{p. 239}

LAUNCHING OF NEW VESSEL

#### August 8, 1742

All the men were preparing cables for launching the ship. After prayer we named the newly constructed vessel the hooker *St. Peter* and began to launch her. When she had slid down the ways 2 or 3 fathoms the boards of the platform gave way and she stopped.

August 9, 1742 [civil day]

With the help of God we got the hooker into the water about 5 o'clock in the afternoon.

#### THE LOG BOOK OF THE HOOKER "ST. PETER"

August 10, 1742 [astronomical day]<sup>[133]</sup>

With God's help I begin this journal on the hooker *St. Peter* under the command of Lieutenant Waxel. I take as departure Bering's Cross which is in latitude 55° 05′ N, variation of the compass 1¼ rhumb easterly.

From this date until August 23 inclusive, Yushin's journal is used. Under August 10 entry Khitrov's journal gives in addition: "Size of the hooker: length, 36 feet; beam, 12 feet; depth, from the deck to the keelson, 5¼ feet."

## 3 August 10, 1742. After Midday

_	_	_	_	_	
Н	K	W	С	L	
1					Strong wind, heavy rain.
2					
3					Wind going down, light rain.
4					Clear with passing clouds.
5					With the help of God we launched the new ship into the water and moored it in 3 fathoms with two anchors, one in S and the other in NE, and payed out ½ cable. The new vessel was named the hooker <i>St. Peter</i> , and it measured 36 feet in length, 11 feet in beam, 5 feet in depth, and 41 feet from stem to sternpost.
6					
7					
8					
9					I am on watch.
10					Wind comes in puffs.
11					
12					Light wind.
1					Cloudy, stars out.
2					
3					Chilly.
4					The hooker is drawing 2 feet 10 inches of water, and at the stern 3 feet.
5					
6					
7					
8					
9					Shears were brought on board for setting the masts.
10					Masts and gear were brought.
11					Rudder was put in place.
12					Fixed the shears for the masts and made ready to set them in place.

## ¥ August 11, 1742. After Midday

Н	K	W	С	L	
1					Clear.
2					Took the shears ashore.
3					
4					Since noon we set and rigged the masts and yards.
5					
6					
7					Assistant Constable Roselius relieves me on watch duty.
8					
9					Clear with passing clouds.
10					Stars out.
11					Light wind and unsteady.
12					
1					
2		S			As above.
3					
4					Cloudy.
5					
6					Sunshiny.
7					The main yard was brought on board and rigged.
8					
9					The bowsprit and topsail yard were brought from shore, the bowsprit was shipped in place.
10					Clear with passing clouds.
11					By noon we had stowed away 10 barrels of water, 5 barrels salt meat, 11 sacks of flour, some full others only partly full.
12					

### 의 August 12, 1742. After Midday

Н	K	W	С	L	
1		SE			Light wind, clear with passing clouds.
2					Sails, blocks, and other naval stores were taken on board.
3					
4					
5					Tried on the sails; the foresail did not fit and was taken back for alteration.
6					
7					Assistant Constable Roselius, the quartermaster Luka Alexeiev, and I are on watch.
8					
9					
10					Light wind, cloudy.
11					Moon out.
12					Stars shining.
1		Е			
2		NE			Light wind, weather as before.
3					
4					Wind changeable.
5					Clear with passing clouds.
6					Naval and other supplies taken on board.
7					
8					
9					
10					Air thick, rain.
11					
12					The crew brought its baggage on board.

## ♀ August 13, 1742. After Midday

H	K	W	С	L	
1		ENE		-	Light wind, drizzly, rainy.
2		DIVE			Light wind, ditzziy, fully.
3					Bent on the foresail and trysail.
4		NE			Put up a cross in memory of Captain Bering.
		IVL			Tut up a cross in memory of Captain Bernig.
6					The crew have moved on board.
$\frac{0}{7}$					Brought on board four oars for the hooker.
					Topgallantsail wind, drizzly.
9					The hooker is down 4¾ feet at the stern and 4½ feet at the bow.
10		NNE			The hooker is down 474 feet at the stern and 472 feet at the bow.
11		ININE			
12					
1					Clear with passing clouds, light wind and light sea; ran out the anchor on the left side.
2					
3					
4		N			
5					
6					Warped 100 fathoms to the north.
7					Took up the anchor and warped.
8					Dropped the anchor once more.
9					Since 7:20 warped three times, too fathoms each time.
10					Topgallantsail wind, cloudy.
11					Clear with passing clouds; picked up the anchor with which we warped, set the sails, and with the help of God headed east in order to get around the island.
12					

ħ August 14, 1742. After Midday



Н	K	W	С	L	
1	1 3/4	N/W	E½S		Topgallantsail wind, drizzly, clear with passing clouds; carrying mainsail, foresail, jib, and topsail.
2	1 3/4	N/E			
3	2		ESE		Foggy; the southern point of Bering Island bears S by E½E, Bering Cross WNW½N.
4	2				
5	1 3/4	NNE	SE/E½E		Drizzly, wind as before.
6	1 ½		SE/E		Took the ship's boat on deck.
7	2		SE/S		
8	1 ½			SSE	The southern point of Bering Island bears SW½S about 2½ German miles.
9	2 ½				Light wind.
10	1 1/4				Let down the jib.
11	1 ½	NE			Sounded in 25 fathoms, no bottom.
12	1 ½		S		
1	1 ½				3 inches of water in the hold.
2	1 3/4				Hauled down the foresail; sounded in 30 fathoms, no bottom.
3	1 ½		SSW		
4	1 3/4				
5	1 ½		WSW		
6	1	ENE			Light wind, drizzly.
7	3/4				Hoisted foresail and jib.
8	1/2		W/S		At times calm.
9	1/2				We cut off two reefs from the mainsail because it was already too long. It was left with one reef.
10	1/2				
11	1/4				
12	1/4				Clewed up mainsail because of lack of wind; drizzly. The southern point of the island bears N½E about 2 German miles. We called this point Cape Manati. and we begin our reckonings from it. In today's reckoning we take into account the bearings, distance, and rhumbs of the 13th. According to our observation Cape Manati is in latitude 54° 50′, 12 minutes E of Bering's Cross. At noon by cross bearing it is distant 5′ of longitude from us.

			In 24 h	From Cape Manati					
VC 11/4	R	DK	DL	DiK	DLo	Lat.	DGM	R	Long.
By Dead Reckoning	S10°24′E	22	S 21.8′	E 4.1	7′	54° 43′	2	N/E3/4E	0° 5′

### August 15, 1742. After Midday

## <u>Key</u>

Н	K	W	С	]	L	
1	1 ½	S	WSW	1		Light wind, drizzly.
2	1	S/W	W/S	1	1/2	Set mainsail; carrying, in addition to topsail, jib and foresail.
3	1 ½			1	1/2	
4	2	SW/S	WNW½W	1	1/2	Topgallantsail wind. The officers agreed that the longboat should be cut adrift because it impeded our progress.
5	2	SSW	W	1		Weather as before.
6	2			1		Let out a reef in mainsail. Cape Manati is NE by N¼E about 4½ German miles.
7	2	S/W	W/S	1		
8	2			1	1/2	
9	2 1/4			1	1/2	Topsail wind.
10	2 1/4			1	1/2	Drizzly.
11	2 ½			1	1/2	The hooker has sprung a leak, and we are bailing continuously.
12	2 ½			1	1/2	
1	2 3/4			1	1/2	Wind freshening.
2	2			1	1/2	Bailing out of the hold but have not yet found the leak. It is difficult to get at it. We threw overboard some of our ammunition. By 3 in the morning we got the leak under control.
3	1 ½	SSW	W	1		
4	1			1		
5	1 ½	S/W	W/S	1	1/2	
6	1 ½			1	1/2	
7	1 3/4			1	1/2	
8	1 3/4			1	1/2	
9	1 ½			1	1/2	Topsail wind.
10	1 1/4			1	1/2	Reefed the mainsail.
11	1			1	1/2	Light wind, southerly swell.
12	1	SSW	W	1		Drizzly.

		]	In 24 h	From Cape Manati					
VC 11/4	R	DK	DL	DiK	DLo	Lat.	DGM	R	Long.
By Dead Reckoning	N68°57′W	42	N 15'	W 39	67′	54° 58′	10½	N79°0′W	1° 12′

## C August 16, 1742. After Midday

## <u>Key</u>

Н	K	W	С	L	
1	3/4	SW	WNW		Light wind, drizzly, wet; carrying mainsail, foresail, jib, and topsail.
2	1/2			2	
3	1/4	WSW	NW	2	
4		No wind			Heavy swell from south at the rate of ½ a knot in 4 hours.
5	1/2	66	NNW		Clear with passing clouds.
6		66		3	
7		**			Foggy, wet.
8	1/2	WSW	NW	2	Changeable wind.
9		No wind			Swell at the rate of ½ knot in 4 hours.
10	1/2	66		3	
11		"			Stars out.
12		"			
1	1/2	SSE	WSW		Light wind, drizzly.
2	1/2				Fog, wet, clear with passing clouds.
3	1				
4	1 ½				
5	1 ½				Topsail wind.
6	2 1/4				Let out a reef in mainsail and topsail.
7	2 3/4				Topgallantsail wind, atmosphere thick.
8	2 1/4				
9	2 ½	SE/S	SW/W		Clear with passing clouds.
10	2 1/4				
11	2				Squally clouds.
12	2 ½				

			In 24 h	From Cape Manati					
VC 11/4	R	DK	DL	DiK	DLo	Lat.	DGM	R	Long.
By Dead Reckoning	S83°24′W	22	S 2.5'	W 21.6	37'	54° 56′	15¾	N84°33′W	1° 49′

### & August 17, 1742. After Midday

## <u>Key</u>

Н	K	W	С	L	
1	2 3/4	S/E	SW/W		Topsail wind, drizzly, rainy; carrying foresail, mainsail, jib, and topsail.
2	2 3/4				
3	3	S	WSW	1	
4	3				
5	2 ½				Topgallantsail wind, southerly swell.
6	2				
7	2	SE/S			Weather as before.
8	2 ½				
9	3 3/4	SSE	SW/W		Reef-topsail wind, foggy, rainy.
10	3				
11	2 3/4				Lowered topsail.
12	2 ½				
1	2 ½				Reef-topsail wind, rain.
2	2 3/4				
3	2 3/4	SE	SW		Undersail wind.
4	3 ½	Е			Hauled down jib and foresail.
5	4 3/4				
6	4 ½	ESE			Reef-undersail wind.
7	4 1/4				Wind in gusts, heavy rain.
8	3 ½				Fog.
9	3 3/4				Clear with passing clouds.
10	3	SE/E	SSW		Thick fog. Sighted high snow-covered land, N by W and WNW about 3 German miles away. <sup>[134]</sup>
11	2 3/4			1	Wind going down a bit, weather as before.
12	2 ½				

			In 24 h	From Cape Manati					
VC 1	R	DK	DL	DGM	R	Long.			
By Dead Reckoning	S65°23′W	71	S 29.6'	W 64.6	111′	54° 27′	32¾	S79°46′W	3° 40′

[134]

Khitrov's journal: "At 9:30 we sighted, through the mist, land in the W from which rose a high, snow-covered volcano, which we identified as in Kamchatka, near Cape Kronotski. We steered away from the land." Cape Kronotski is shown on Pl. 1.

### ¥ August 18, 1742. After Midday

# <u>Key</u>

	_				
Н	K	W	C	L	
1	1 ½	E/S	S		Strong undersail wind, rain, sunshine.
2	2	NE			
3	2				Wind going down; set topsail, hoisted jib.
4	1 ½				Heavy southerly swell.
5	4	W			Clear with passing clouds.
6	3 ½	W/S			
7	1 ½	WSW	S½E		Topgallantsail wind, chilly.
8	1			1 ½	Sighted a high volcano W by N, another volcano W by S. Some distance farther to the north a point N½E 5 miles.
9	2 ½	SW/W	S/E		Topsail wind.
10	2 3/4				Lowered topsail.
11	3				Undersail wind, stars out.
12	2 3/4	SW	SSE	1	
1	4				Heavy clouds, squalls; tacked to port.
2	2	W	NNW		
3	1 ½				
4	1				Stars out, chilly.
5	1 ½	W/S	NW/N		
6	1 ½			1 ½	Topgallantsail wind.
7	1 1/4			1 /2	Sunshiny.
8	1				Light wind.
9	1 ½				Set topsail reefed.
10	2				Topsail wind.
11	2 1/4	WSW	NW		Clear with passing clouds.
12	2 1/4			1	Took observation: zenith distance 44° 40′, declination of the sun 9° 34′, latitude 54° 14′. High volcano sighted is W by N, the point north of it is N 4 German miles.

			In 2	4 hours	From Cape Manati				
VC 1	R	DK	DL	DiK	DLo	Lat.	DGM	R	Long.
By Dead Reckoning	[135]	[135]	S 13.6′	W 9.3	18′	54° 13′	331/4	W/S4°55′S	3° 40′

[135] Khitrov's journal: Rhumb, SW/S0°51′ S [i.e. S32°54′W]; Dist. in Knots, 20.

### 의 August 19, 1742. After Midday

### <u>Key</u>

Н	K		W	С	L	
1	2	1/2	WSW	NW		Topsail wind, clear with passing clouds; carrying all sails; topsail and mainsail are reefed.
2	2	1/2				Southerly swell.
3	2	1/2			1	
4	1	3/4				Topgallantsail wind, cloudy.
5	1	1/2				
6	1	1/4	S/W	SE/E		Came within 3/4 mile of shore, tacked to starboard.
7	2	1/4		SE/E½E		
8	2	3/4			1	Topsail wind.
9	4			SE/E	1	Strong reef-topsail wind; lowered topsail.
10	3	1/2				
11	3		S	ESE		Undersail wind, heavy rain.
12	2	1/4	S/E	E/S		
1	2	1/2			1 ½	Reef-topsail wind, drizzly, rainy, chilly.
2	2		S	ESE		
3	2					Hauled down the jib.
4	1	3/4	SSW	SE		Topsail wind.
5	1				2	
6	1	1/2	W/S	NW/N		Tacked to port.
7		1/2	SW	SSE	3	Tacked to starboard.
8		1/2			J	Set topsail and jib.
9	1		WSW	W	2	Topgallantsail wind, clear with passing clouds.
10		3/4				
11		1/2	No wind			Weather as before, heavy southerly swell at the rate of ½ knot per hour during 2 hours.
12			66	N		The northern point bears NW½N 1 German mile.

		]	n 24 h	ours		From Cape Manati			
VC 1	R	DK	DL	DiK	DGM	R	Long.		
By Dead Reckoning	S81°44′E	23.7	S 3.4'	E 23.4	39.8′	54° 10′	28	WSW1°33′W	3° 0′

Н	K	W	С	L	
1	1/2	SW/W	S/E½E		Light wind, clear with passing clouds.
2	1/2				
3		Calm		2	Warm, clewed up mainsail.
4	1/2	WSW	S	_	
5		No wind			Clear with passing clouds.
6	1		SSE	3	Heavy southwesterly swell, at the rate of 1 knot per hour during 4 hours in SSE direction. The high volcano bears WNW about 12 miles, the point north of it NW by W 8 German miles.
7		"			
8		"			
9	1/2	SW/S	SE	2	Light wind, stars out, chilly.
10	1/2			2	
11	1	SW	SE/S		Topgallantsail wind, weather as before.
12	1 ½				
1	1		SSE½E		As before.
2	1			1 ½	
3	1 1/4				Clouding up.
4	1 ½				
5	1 ½	WSW	S½E		
6	1	W/S	S/W <sup>1</sup> / <sub>2</sub> W		Light wind.
7	1/2	No wind		2	
8	1/2	66			Clear with passing clouds.
9	1/4	"	SSE		Southwestern swell at the rate of 1 knot in 4 hours.
10	1/4	"			
11	1/4	"		3	
12	1/4	"			Took observation: zenith distance $45^{\circ}$ 10', declination of the sun $8^{\circ}$ 51', latitude $54^{\circ}$ 1'.

		]	In 24 ho	urs	From Cape Manati				
VC 1	R	DK	DL	DGM	R	Long.			
By Dead Reckoning	S29°10′E	14.7	S 12.9′	E 7.2	12′	53° 57′	27¾	SW/W5°18′W	2° 48′

### ħ August 21, 1742. After Midday

### <u>Key</u>

Н	K	W	С	L	
1		No			Clear with passing clouds.
		wind			
2		"			
3		"			Southerly swell.
4	1 ½	66			Filled four empty barrels with salt water and put them in the hold because the ship was becoming light.
5		"	Е	4	
6		"			
7		"			
8		"			
9	1/2	SW/S	W/N		From noon until 9 o'clock we allowed 1½ knots for
					the swell, which pushed us to the east. Light wind and unsteady, clear; set mainsail.
10	3/4				
11	1				
12	1 1/4			1/2	Topgallantsail wind, weather as before.
1	1 1/4				
2	1 1/4				
3	3/4				Light wind.
4	1/2				Chilly.
5	3/4	S	WSW <sup>1</sup> / <sub>2</sub> W		
6	1/2				
7	1				Clear with passing clouds.
8	3/4			1,7	
9		Calm		1/2	Clear with passing clouds.
10	1/2	S/W	W/S	1	Topgallantsail wind.
11	1 1/4			1	
12	1 ½			1	Chilly; point in the N bears NW 7 miles.

		I	n 24 h	From Cape Manati					
VC 3/4	R	DK	DL	DGM	R	Long.			
By Dead Reckoning	N69°09′W	11	N 4′	W 10.5	17.6′	54° 01′	29½	WSW1°58′S	3° 05′

Н	K	W	С	L	
1	1 ½	S	WSW		Topgallantsail wind, drizzly; carrying the foresails.
2	1				
3	3/4				
4		Calm			Light rain.
5	1/2	Е	SW		Light wind, weather as before.
6	1 ½				Topgallantsail wind.
7	2 ½				Reefed topsail, lowered jib and foresail.
8	3		SW/S		
9	4 3/4				Topsail wind, drizzly, heavy rain.
10	4				
11	5				Undersail wind; lowered topsail.
12	4 3/4				Squally.
1	4	NNE	SSW½W		
2	4 ½				Reef-undersail wind, chilly, heavy rain.
3	4 ½				Took a reef in mainsail.
4	4 3/4				Gale, rain.
5	4 1/4		WSW		
6	3 3/4				Wind going down, air thick, clear with passing clouds.
7	3 ½				Let out reef in mainsail.
8	2 3/4				Topsail wind, northeasterly swell, light rain.
9	2 1/4	N/E			Clear with passing clouds.
10	3				Set topsail.
11	1 3/4				
12	1/2				Light wind, sunshine, air clear. Took observation: zenith distance $45^{\circ}$ 0', declination of the sun $8^{\circ}$ 08', latitude $53^{\circ}$ 08'.

			In 24 h	From Cape Manati					
VC 3/4	R	DK	DL	DiK	DLo	Lat.	DGM	R	Long.
By Dead Reckoning	S53°39′W	66	S 39.8′	W 52.9	89′	53° 21′			4° 36′
By Observation	S38°46′W	66	S 53′	W 41.3	71.7′	53° 08′	45½	S55°59′W	4° 17′

Н	K	W	С	L	
1		NE/E	SW		Light wind, clear with passing clouds.
2	1/2	No			
		wind			
3		"			Heavy northeasterly swell.
4	1/2	66			Clewed up mainsail.
5		"			Allowed for the swell ½ knot in 3 hours.
6	1/2	SW	SSE		Light wind, clear with passing clouds. The high volcano mentioned before bears now NNW, the point of land SW 3½ German miles. We take it to be Shipunski Cape. From this cape the land is low and level, bearing SW by W 3 miles.
7	3/4			1	Lowered topsail, hoisted jib.
8	1 ½			1	Topgallantsail wind, stars out.
9	2 1/4				Chilly.
10	2 ½				Topsail wind, weather as before.
11	2 ½				
12	2				At the end of the hour tacked to port.
1	2 ½		WNW		
2	2 1/4				
3	1 3/4			1	Topgallantsail wind, stars out.
4	1 ½				Set topsail.
5	1 1/4				Light wind.
6	1 ½	SW/S	W/N		Sun shining.
7	1			1 ½	
8	1	Calm			Cloudy.
9	1/2	SW	WNW		Very light wind and unsteady.
10	72				Clear with passing clouds.
11					
12	1/2				From nine o'clock until noon we worked with the oars and advanced at the rate of ¼ of a knot per hour. The cape or point bears W½S ½ German mile, Vilyuchensk Volcano WSW, the cape to the south NW 4 German miles. It is quite evident that this is Kamchatka and that the Harbor of St. Peter and St. Paul is about 12 German miles to the west.

			In 24 h	From Cape Manati					
VC 3/4	R	DK	DL	DiK	DLo	Lat.	DGM	R	Long.
By Dead Reckoning	S59°21′W	6.2	S 3.2'	W 5.4	9′	53° 05′	46¾	S56°08′W	4° 26′

Н	K	W	С	L	
1	1/4	SW/W	NW/W	1	Light wind; carrying all sails.
2	3/4			1	
3	1/4			1	
4	1/4	Calm	SW		Rowed.
5	1/4				Rowed.
6	1/4	SW	SSE	1	Light wind; let out mainsail and foresail. Shipunski Cape W by S½S, from it a projection WSW 2 miles. Clewed up mainsail, lowered topsail.
7	1 ½	NNW	SW/S		
8		Calm			
9					
10	1/2	WSW	S	1	Set mainsail.
11	1			1	
12	1/2			1	
1	3/4			1	
2	1 1/4	W	SSW	1/2	Hoisted topsail.
3	1 ½			1/2	
4	3/4			1/2	
5	1	W/N	SW/S	3/4	
6	1			3/4	Sunshine.
7	3/4			3/4	
8	1/2			3/4	
9		Calm			Clewed up mainsail.
10					Sunshine, pleasant weather.
11					
12					Shipunski Cape NW½W 3 miles distant. Burning Volcano W by N½N.

		In 2	24 hour	F	From Cape Mana	ti			
VC 3/4	R	DK	DL	DiK	DLo	Lat.	DGM	R	Long.
By Dead Reckoning (Khitrov)	SW/S6°51′W	9.2	S 7′	W 6	10′	53° 13′	50½	SW/W5°10′W	5° 03′
By Dead Reckoning (Yushin)	S24°24′W	12	S 10.8′	W 4.9	8′	52° 54′	?	?	[4° 34′]

[<u>136</u>]

Khitrov's journal is used from now on to the end because Yushin's is in part illegible. Yushin's 24-hour summaries are retained, however, because they are based on the observed position of August 22, while Khitrov's seem based on that day's position by dead reckoning.

### 

### <u>Key</u>

Н	K	W	С	L	
1		Calm			Clear, sunshiny.
2					
3	1/4	S/W	W/S		Set mainsail, hoisted topsail, light wind.
4	1/4				
5	1	S/E	WSW		Topgallantsail wind.
6	1 ½				
7	1 3/4		SW/W <sup>1</sup> / <sub>2</sub> W		
8	1 3/4			1/2	Shipunski Cape N 4 miles. Burning Volcano NW by W½W, Vilyuchensk Volcano WSW¼W.
9	1 3/4	S	WSW		
10	1 ½	S/W	W/S		
11		Calm			
12					
1		No wind			Stars shining.
2		66			
3		66			
4		"			
5	1 1/4	"			Rowing.
6	1 1/4	"			
7	1 1/4	"			
8	1 1/4	"			
9	1	"			
10	1	"			
11	1	"			Air clear, calm, making use of the oars.
12	1	66			Isopa Point SSW1/4W, Burning Volcano NW1/2W.

	In 24 hours							From Cape Manati		
VC 3/4	R	DK	DL	DiK	DLo	Lat.	DGM	R	Long.	
By Dead Reckoning (Khitrov)	W/S5°33W	20.5	S 2'	W 20	34′	53° 11′	551/4	SW/W7°11′W	5° 37′	
By Dead Reckoning (Yushin)	?	20.5	S 2'	W 20	33'	52° 52′	54	S56°55′W	5° 07′	

# 의 August 26, 1742. After Midday

# <u>Key</u>

Н	]	K	W	С	L	
1	1	1/4	S	W/S		Clear, sunshiny; using the oars; occasional puffs of wind from S; carrying the topsail, foresail, and jib.
2	1	1/2				
3	1	1/2				
4	2	1/2	S/E			Stopped rowing.
5	2	1/2		W/S½S		
6	2	1/2				Topgallantsail wind. Shipunski Cape NE by E 8 miles, Vaua W½S 3½ miles.
7	2	1/2				
8	2		S	WSW		
9	1	1/2				
10	1	1/2	Е			
11	1	1/2		W		
12	1	1/2		W/N		
1	2		NNE	NW		Using both sails and oars.
2	1		NE/N	NW/N		Came opposite lighthouse, which was N½E; anchored, because of head wind and strong head tide, in 23 fathoms.
3			NW/N			
4						
5		1/2	N/W			Weighed anchor and rowed into the mouth of Avacha Bay.
6		1/2				
7		1/2				
8		1/2				Owing to strong head tide we anchored in 10 fathoms.  Kamchadals in baidars came to us and said that Captain Chirikov had gone to Okhotsk this summer.
9						
10						
11			SSE			Weighed anchor and by means of the oars and sails proceeded to the Harbor of St. Peter and St. Paul.
12						

		Iı	n 24 h	ours			From Cape Manati				
VC 3/4	R	DK	DL	DiK	DLo	Lat.	DGM	R	Long.		
By Dead Reckoning (Khitrov)	W3°01′S	25.2	S 0.8'	W 25	42′	53° 10′	601/2	SW/W9°20′	6° 19′ <sup>[137]</sup>		
By Dead Reckoning (Yushin)	W2°18′S	25.2	S 1'	W 25	41′	55° 21′	591/4	S59°54′W	[5° 48′]		

[137]

Even with the fresh start in reckoning from Bering Island, this value is short about  $1-2/3^{\circ}$  of the true longitude difference between Cape Manati and Petropavlovsk. See footnote 134, above.

# ♀ August 27, 1742. After Midday

Н	K	W	С	L	
1		SSE			Clear with passing clouds.
2			At anchor		Came to the Harbor of St. Peter and St. Paul, took in the sails, dropped anchor in 9 fathoms, payed out a little rope.
3					
4					
5					
6					
7					
8					
9					
10					
11					
12					
1					
2					
3					
4					
5					
6					
7					
8					Lieutenant Waxel, Khitrov, and the crew went ashore.
9					
10					Started to transfer the baggage from the ship to the barracks.
11					
12					Light wind.

# ħ August 28, 1742. After Midday

Н	K	W	С	L	
1		SE			Light wind, at times calm. This day we took out all the ammunition, iron, provisions, etc. We inspected the ship because on the way over it had sprung a leak. We discovered that the bottom was poorly calked and had many cracks. We hauled it near shore and calked the right side and filled the cracks with pitch.
2					
3					
4					
5					
6					
7					
8					
9					
10					
11					
12					
1					
2					
3					
4					
5					
6					
7					
8					
9					
10					
11					
12					

# August 29, 1742. After Midday

Н	K	W	С	L	
1		SE			Calm at times, calked and repaired vessel on the other side, and having patched it up we anchored it farther from shore in 8 feet of water.
2					
3					
4					
5					
6					
7					
8					
9					
10					
11					
12					
1					
2		N			Moderate breeze and in gusts.
3					
4					
5					
6					
7					
8					
9					
10					
11					
12					Clear, sunshiny.

# C August 30, 1742. After Midday

Н	K	W	С	L	
1		S			Light wind, sunshiny. Stowed 18 water casks in the hold and ½ fathom of wood; added to our meat stores 5 barrels of fish, 1 tub of butter, and
					12 poods of groats.
2					
3					
4					
5					
6					
7					
8					
9					
10					
11					
12					
1					
2					
3					
4					
5					
6					
7					
8					
9					
10					
11					
12					

# & August 31, 1742. After Midday

Н	K	W	C	L	
1		NE			Light wind, clear. Took on naval stores and personal baggage.
2					
3					
4					
5					
6					
7					
8					
9					
10					
11					
12					
1					
2					
3					
4					
5					
6					
7					
8					
9					
10					
11					
12					

# ♥ September 1, 1742. After Midday

H K W C L    SE						
board two barrels of water in which cedar had been boiled for the use of the crew in case of scurvy. [138]  2 3 4 5 6 7 8 9 10 11 12 1 2 3 3 4 5 6 7 1 8 9 10 10 11 12 12 1	Н	K	W	C	L	
the crew in case of scurvy. [138]  the crew in case	1		SE			
2 3 4 5 5 6 7 8 8 9 10 11 1 12 12 1 1 12 12 1 1 12 12 1 1 1 1						
3						the crew in case of scurvy.
4 5 6 7 8 9 10 11 12 12 1 1 1 12 12 1 1 1 12 12 1 1 1 12 13 14 14 15 15 16 16 16 17 17 18 18 19 19 19 19 19 19 19 19 19 19 19 19 19						
5 6 7 8 9 9 10 11 1 12 1 1 1 1 1 1 1 1 1 1 1 1 1 1						
6						
7 8 9 10 11 12 12 1 1 1 12 1 1 1 1 1 1 1 1 1						
8 9 10 11 12 1 2 3 4 5 6 7 8 9 Took aboard about 12 poods of iron. 10 NE Lieutenant Waxel, Khitrov, and the crew have moved to the ship. 11 Heaved the hawsers, weighed anchor, and went in tow of the yawl and boat until out of the harbor, and then made use of the sail and oars.						
9 10 11 1 1 1 1 1 1 1 1 1 1 1 1 1 1 1 1						
10 11 12 1						
1						
12 1						
1						
2 3 4 5 6 7 8 9 Took aboard about 12 poods of iron. 10 NE Lieutenant Waxel, Khitrov, and the crew have moved to the ship. 11 Heaved the hawsers, weighed anchor, and went in tow of the yawl and boat until out of the harbor, and then made use of the sail and oars.	12					
3 4 5 6 7 8 9 Took aboard about 12 poods of iron.  10 NE Lieutenant Waxel, Khitrov, and the crew have moved to the ship.  11 Heaved the hawsers, weighed anchor, and went in tow of the yawl and boat until out of the harbor, and then made use of the sail and oars.	1					
4 5 6 7 8 9 Took aboard about 12 poods of iron.  10 NE Lieutenant Waxel, Khitrov, and the crew have moved to the ship.  11 Heaved the hawsers, weighed anchor, and went in tow of the yawl and boat until out of the harbor, and then made use of the sail and oars.	2					
5 6 7 8 9 Took aboard about 12 poods of iron. 10 NE Lieutenant Waxel, Khitrov, and the crew have moved to the ship. 11 Heaved the hawsers, weighed anchor, and went in tow of the yawl and boat until out of the harbor, and then made use of the sail and oars.	3					
6 7 8 9 Took aboard about 12 poods of iron. 10 NE Lieutenant Waxel, Khitrov, and the crew have moved to the ship. 11 Heaved the hawsers, weighed anchor, and went in tow of the yawl and boat until out of the harbor, and then made use of the sail and oars.	4					
7 8 9 Took aboard about 12 poods of iron. 10 NE Lieutenant Waxel, Khitrov, and the crew have moved to the ship. 11 Heaved the hawsers, weighed anchor, and went in tow of the yawl and boat until out of the harbor, and then made use of the sail and oars.	5					
8 9 Took aboard about 12 poods of iron. 10 NE Lieutenant Waxel, Khitrov, and the crew have moved to the ship. 11 Heaved the hawsers, weighed anchor, and went in tow of the yawl and boat until out of the harbor, and then made use of the sail and oars.	6					
Took aboard about 12 poods of iron.  NE Lieutenant Waxel, Khitrov, and the crew have moved to the ship.  Heaved the hawsers, weighed anchor, and went in tow of the yawl and boat until out of the harbor, and then made use of the sail and oars.	7					
10 NE Lieutenant Waxel, Khitrov, and the crew have moved to the ship.  11 Heaved the hawsers, weighed anchor, and went in tow of the yawl and boat until out of the harbor, and then made use of the sail and oars.	8					
Heaved the hawsers, weighed anchor, and went in tow of the yawl and boat until out of the harbor, and then made use of the sail and oars.	9					Took aboard about 12 poods of iron.
boat until out of the harbor, and then made use of the sail and oars.	10		NE			Lieutenant Waxel, Khitrov, and the crew have moved to the ship.
<del>-                                      </del>	11					
12 Little breeze, light rain.						
	12					Little breeze, light rain.

## [138]

The cedar in question is, according to Dr. Stejneger, the *Pinus cembra*, the prostrate nut pine. Krasheninnikov (History of Kamchatka, Russian edit., St. Petersburg, 1755, Vol. 2, pp. 192-193) says: "This tree differs from the regular cedar in that it is smaller and does not grow straight but creeps along the ground, and for that reason it is called *slanets*. It is a valuable remedy for scurvy."

Cook refers to it: "One of these [cedars] grows upon the coast . . . It was of this sort we made our essence for beer, and found it excellent for the purpose . . . We were told by the old *Toion* [chief] at St. Peter and St. Paul that Beering, during the time he lay in that harbour, first taught them the use of the decoction of these pines and that it had proved a most excellent remedy for the scurvy." (James Cook: A Voyage to the Pacific Ocean, London, 1784, Vol. 3, pp. 332-333.)

# ଧ September 2, 1742. After Midday

Н	K	W	С	L	
1		NE			Unsteady wind, gloomy, rainy; depth 6, 7, 8, 10 fathoms.
2					At times calm; for that reason it was dangerous to go out to sea, and we therefore anchored in 10 fathoms and paid out 25 fathoms of cable.
3					
4					
5					
6					
7					
8		ESE			Lighthouse SE½E, stone projection SE½S.
9					
10					
11					
12					Calm, clear with passing clouds, chilly.
1					
2					
3					
4		W			Light breeze; weighed anchor, hoisted sails, and went S from the mouth of Avacha Bay.
5		N			
6		NNW			Light breeze; carrying mainsail, foresail, and topsail.
7					
8					
9					
10		SE/S			Clewed up mainsail and steered E in order to get clear of the Kamchatka coast. Opened mainsail.
11					
12					Lighthouse N by W, Isopa Point S1/2W.

# ♀ September 3, 1742. After Midday

Н	K	W	С	L	
1		S	ESE		Light wind, clear.
2					Light breeze.
3					
4		S/W	SE/E½E		Vaua NW½W 3 miles. Isopa SSW, Shipunski Cape NE½N.
5		S	ESE		
6		S/W	SE/E		Wind freshening, chilly; took a reef in topsail.
7					
8					Topgallantsail breeze; came about with the wind and sailed W.
9		SSW	W		
10					
11					
12					Very little wind.
1					
2					Tacked to starboard.
3		Calm			
4					Clewed up mainsail.
5					
6		S/W	SE/E		Hoisted mainsail; rain falling.
7			SE½E		Topgallantsail wind.
8					Lowered topsail.
9			W/N		Lieutenant Waxel and Navigator Yushin agreed to return to Avacha, because the wind was contrary and no headway was being made by tacking and because the vessel was leaking badly.
10					
11			WNW		Sailed into Avacha Bay.
12			NW1/2W		Vaua lighthouse NW by N 1½ German mile.

## <u>Key</u>

Н	K	W	С	L	
1		S/W			Little breeze, sunshiny.
2					Entered mouth of Avacha Bay and anchored in 8½ fathoms.
3					Vaua Point ESE, Vilyuchensk Island S by W1/2W.[139]
4					
5		W			
6		WNW			
7					
8		W			Gale blowing; dropped another anchor and payed out ½ cable.
9		W/N			
10					
11					
12					Storm.
1					
2					Wind going down a little.
3					
4					
5					
6					Light wind; weighed one anchor.
7					Had a consultation in regard to the condition of our ship, which was leaking badly. An accurate copy of the results of our deliberation is given below.
8					
9					
10					Weighed anchor and began to tack towards the Harbor of St. Peter and St. Paul.
11					
12					Clear with passing clouds.

## [<u>139</u>]

"Vilyuchensk" Island has disappeared from the maps. It is probably the same as "Starichkov" Island of later maps. Stellar ("Beschreibung von dem Lande Kamtschatka," p. 18) refers to it: "Diesem Haven [Avacha] zur Rechten ist eine kleine steinerne Insel... Diese wird Wiliutschisky ostrow genennet."

## September 4, 1742

## DECISION REACHED AT THE CONSULTATION ON SEPTEMBER 4, 1742

Lieutenant Waxel, Fleet Master Khitrov, and all the lower officers on board on the voyage from Avacha to Okhotsk came to the following decision:

- 1. We tried to repair the hooker *St. Peter* so that it would not leak as much as it had on the way from Bering Island to Avacha, and when we were at Avacha we had hoped that this had been done
- 2. On September 1, after we had [made out a report ?] of the activities of our company, based on the original journal and chart, we were ready to go on our way. We went as far as eight miles from the bay but could not make much headway owing to the strong head wind which prevented us from sailing on our course, which was south and between south and west. At the same time our ship sprung a leak as before, forcing us to bail all the time and in the end to turn back to the aforementioned bay.
- 3. We knew, from former experiences, that after the middle of this month the strong north winds would begin to blow and that our vessel could not weather them and could never make Okhotsk in time [to escape them?]. We had time to go as far as the mouth of the Bolshaya River and might have done so, but we knew that at the Bolsheretsk Post there were not provisions enough for our men. Having taken all these reasons into consideration we decided to return to Avacha Bay.

Lieutenant Sven Waxel
Master Sofron Khitrov
Assistant Navigator Kharlam Yushin
For the Boatswain Alexei Ivanov
Boatswain's mate Grigori Trubeshin
Midshipman Ivan Sint

# ☼ September 5, 1742. After Midday

Н	K	W	С	L	
1		WNW			Reef-topsail wind, cloudy; tacked in succession into the Harbor of St. Peter and St. Paul.
2					
3					
4		W/N			Failed to make the harbor and anchored in 7 fathoms.
5					
6					
7					Dropped another anchor.
8					
9					
10					
11					
12		W			
1		N			
2		W			
3					
4					Sent ashore to get a yawl and another boat to tow us in.
5		NW/W			
6					
7		W/N			
8					
9					
10					
11		W			Weighed anchor and tacked into the harbor.
12					Fresh breeze, sunshine.

# © September 6, 1742. After Midday

Н	K	W	С	L	
1		W			Topsail wind.
2					
3					
4					By tacking, towing, and rowing got into the harbor.
5					
6					
7					
8					We safely brought the <i>St. Peter</i> in front of the warehouse.
9					
10					
11					
12			At anchor		Dropped the anchors and made fast to shore with lines.
1					
2					
3					
4					
5					
6		NE			
7					
8					Crew took its baggage ashore.
9					
10					
11					
12					Lieutenant Waxel and I went to our quarters [on shore].

# ♂ September 7, 1742. After Midday<sup>[140]</sup>

# <u>Key</u>

_			1		Г
Н	K	W	С	L	
1					Light air.
2					Clear; discharging the ship and taking the cargo ashore.
3					
4					Since noon we have been unrigging the hooker.
5					
6					
7					
8					Fair weather.
9					
10					Moon and stars out.
11					
12					Very light air, weather as before.
1					
2					
3					
4					Cloudy.
5					
6					Clear.
7					Sky overcast.
8					
9					Since 8:30 it has been raining lightly.
10					Clear with passing clouds.
11					
12					Took out the water barrels and the wood from the hooker, and it is now empty.

[140] Yushin's journal.

## **CHAPTER VI**

# LIEUTENANT WAXEL'S REPORT ON THE VOYAGE OF THE ST. PETER

Although the log book of the *St. Peter* gives an intimate, day-by-day insight into the happenings of the voyage, and is therefore a valuable historical document, its stereotyped form and routine information often obscure the human interest of the story. This element is supplied by the simple and straightforward narrative of Lieutenant Sven Waxel's report, which he, as officer in command after Bering's death, forwarded to the Admiralty College from Petropavlovsk by special messenger in November, 1742. A translation from the original<sup>[1]</sup> in the Russian archives follows.

## TO THE IMPERIAL ADMIRALTY COLLEGE, A MOST HUMBLE REPORT

Last May, 1741, the late Captain Commander Bering called a council, in which participated Captain Chirikov, Professor de la Croyère, the officers, and navigators, to decide on the first course to sail after leaving the Harbor of St. Peter and St. Paul [Petropavlovsk] in order to discover the Terra Juan de Gama which is marked on the map of the above-named Professor de la Croyère and which extends northerly to the 47th parallel. It was agreed to steer, after going out of Avacha Bay, SE by E, true compass, to the 46th degree in order to see whether there is any land on that parallel and if such be discovered to coast alongside of it between north and east or north and west, depending on the lay of the land. If, however, no land is seen on that parallel, it was concluded to sail from there on an E by N course until land is found, and when found to follow it in a northerly direction for the purpose of observation as long as time will permit so as to return during the last days of September {p. 271} to the Harbor of St. Peter and St. Paul, where we would pass the winter. All having agreed to this plan, Captain Commander Bering on the *St. Peter*, accompanied by Captain Chirikov on the *St. Paul*, sailed out of Avacha Bay on June 4, 1741, and on getting out to sea kept the course agreed upon, that is SE by E, and a little closer at times.

#### DISCOVERY OF LAND: KAYAK ISLAND

The wind was fair, and we kept together with Captain Chirikov until June 19, when there was a strong easterly wind which compelled us and him to take in sail and heave to. The *St. Paul* was seen to the northwest of us until about eleven o'clock at night, being then in latitude 49° 52′ N and from Vaua 17° 49′, but after that time we lost sight of her. With the coming of day we set out to find her on the course on which we saw her during the night, and in this neighborhood so far as the weather allowed we spent 43 hours but without success. Then Captain Commander Bering, his officers agreeing, decided to pursue the course originally agreed upon between S and E, and we kept within that quarter of the compass on various rhumbs, according to the wind, to 45° 13′ and to the east of Vaua 16° 23′, and about 200 German miles without finding any land. The Captain Commander then changed the course to E by N, the same which had been agreed upon in council, and we sailed on it to latitude 48° 38′ and longitude from Vaua 36°, but even at this distance no land was seen. The Captain Commander, his officers agreeing, decided to keep a little more to the north in the hope of soon discovering some land. Between N and E we sailed until July 16, on which day we saw land [Mt. St. Elias] in the northwest. We steered for it and on July 20 anchored alongside one of the islands, which we named St. Elias [Kayak].

This island is situated in latitude 59° 40′ N; <sup>[2]</sup> longitude from Vaua 48° 50′, and on the course E by N from Vaua 4173/4 German miles. That same day the Captain Commander sent Fleet Master Khitrov in the longboat to look about among the other islands in sight for a good anchoring place where we might run for shelter in case of need. Khitrov returned during the day and made a verbal report to the Captain to the effect that he found anchorage between the mainland and the island in the roadstead, where he got 3 to  $3\frac{1}{2}$  fathoms of water. He also reported that on that island he came across a hut built of hewn boards and that there were indications that people occupied the hut shortly before our coming. He brought to show us a wooden basket, a shovel, also a stone which had on it many marks of copper. The Adjunct Steller, who went in the small boat to the island of St. Elias, found there an earthen hut in which were dried fish, cured that very summer; we saw also human footprints on the sand and a fireplace. It was evident that on seeing {p. 272} us the people ran into the woods to hide or that their homes are on the mainland and they visit this island to catch fish and hunt sea animals. In order to show his good will to the native people the Captain Commander sent to the hut a number of presents—161/2 arshins of green-colored goods, 2 iron knives, 20 Chinese strings of beads, 2 iron [smoking] pipes, all of which were left there. We could not tell whether on the mainland there was any good timber or not, but we did see the huge mountains and volcanoes covered with snow. On the island there is plenty of small timber, namely fir, larch, and other trees, which are not fit for building and not even for repairing a ship, for we looked for material for topvards but did not find it.

When we had provided ourselves with water from the island of St. Elias, the Captain Commander, mainly because it was dangerous to lie out in the open sea, departed July 21, and we steered between S and W, following the lay of the land, for the purpose of observation. In this way we sailed on various courses and came to latitude 56° 54′ by July 26. Here we sighted that same coast [Sitkalidak Island] in the direction NE by N from us, about seven miles distant. On taking soundings we had 35 to 40 fathoms of water. It was quite unsafe to keep near the land because of the sand banks, continuous heavy fogs, and violent winds; on that account, as well as our ignorance of the nature of the coast, which had dangers for us, we steered different courses in order to draw away from it more and more—all of which is clearly noted down in our log book. This maneuvering we kept up until August 2. During that night as the fog lifted, we saw quite close to us an island [Chirikov Island], the water being 18, 17, and 16 fathoms deep. On that account, as well as the darkness and the fog, we let go the anchor in 18 fathoms. We named this island Tumannoi [foggy]. In the morning we sailed away.

The mainland was from us in a NNW direction and not a great distance away. August 4 we sighted five islands [Semidi], and from this time on we kept farther and farther out to sea. For the course we were following the winds were quite contrary. By August 10 we were in latitude 53° 18′ N and from Vaua a little less than 400 German miles; and taking all this into consideration, also the report submitted by the assistant surgeon, to the effect that 21 of our company were down with scurvy and that, if obliged to remain out at sea during the autumn weather, they would be altogether unfit for service, the Captain Commander with his higher and lower officers decided that if the winds permitted it we should from this day on keep on the 53rd parallel in order to see whether or not American land is to be found on that parallel, although the last we saw of it was on the 55th. We attempted to put our decision into execution but, until August 27, were hindered by the severe headwinds from the west, being then still more than 300 German miles from Vaua and on the 53rd parallel of latitude. It was quite clear to the Captain Commander that {p. 273} if these violent head winds held on we should not advance very fast. At this time we had only 25 barrels of water, and to attempt with no more on hand to reach the Harbor of St. Peter and St. Paul, assuming even that headwinds would no longer trouble us, would be very dangerous and might lead to a great misfortune.

Taking these possibilities into consideration it was agreed on this 27th day of August to go in search of water on the land which according to our calculation was about 60 miles away. On the 29th we saw many islands [Shumagin], towards which we steered closer and closer, having 55, 50, 45, and 15 fathoms of water, with an even, sloping, sandy bottom. When we had come near enough we lowered the small yawl and sent the Assistant Navigator Yushin to find anchorage among the islands. While he was gone we anchored in 24 fathoms. When he returned and said that he could not find good anchorage we weighed anchor, put over the longboat, and went in its tow into the bay among the islands, where we had 25 and 15 fathoms of water. Near one of the islands we anchored and sent the navigator ashore to look for water, and, on returning, he reported to the Captain Commander that he found plenty of it. The mainland was seen behind these islands about 12 miles away. During the night we saw fire on one of the islands to the NNE, about a mile and a half away from us.

The following morning, August 30, Fleet Master Khitrov was sent in the small yawl to the place where fire had been seen, with instructions that, if he found people, he should treat them kindly; and with that in view he was given a number of things to present to them. In the meantime a strong wind was blowing, accompanied by squalls, so that it was not safe to remain longer near the island, as we were wholly unprotected. We were therefore obliged to seek shelter, though it was slight, among the islands, where we anchored. On September 2 we sent the longboat to Khitrov because, owing to the violent wind, he could not get off shore in the small yawl. The next day, September 3, he came safely aboard but without the small yawl, which he had to leave behind owing to the strong wind and heavy surf. He made a report to the Captain Commander that he was at the place where fire had been seen, that he found the fireplace but did not meet any people. This same day we weighed anchor and tacked among the islands, going around the first island to the island [Bird Island] which was to the east of it, about two miles distant, and there anchoring in 15 fathoms. Here we remained, September 4. About noon of the 5th we heard a loud noise and saw two men, who sat in two baidarkas rowing towards our ship. When they came within 50 fathoms of us they stopped and called to us in their tongue, which our interpreters of the Chukchi and Koriak languages could not make out. Our interpreters hailed them in Koriak and in Chukchi, and it was evident that they could not understand, because {p. 274} they pointed to their ears, waved their hands to us, and motioned to the shore. After this, one of the two approached much closer to our ship but would not come alongside. At the order of the Captain Commander we threw to him, tied on a board, several arshins of red (Chinese) silk, mirrors, iron pipes for smoking Chinese tobacco (called shar), and several small copper bells. He seemed to receive these gifts with pleasure, and in return he threw to us two thin sticks planed smooth, to one of which were tied birds' feathers and to the other a bird's claw with the feathers on, which feathers we identified as that of the hawk. When we had accepted the presents the Americans pulled away for the shore, at the same time shouting to us in a loud voice and waving their hands toward the beach.

The Captain Commander ordered that the longboat should be lowered; in this I was sent to the Americans. I took with me an interpreter who understood the Chukchi and Koriak tongues, several armed men, also presents and Russian liquor. When I came near the place of the Americans I anchored because, owing to the surf, the strong wind, and submerged rocks, it was impossible to land. I allowed the interpreter and several men of my party to wade ashore. At the same time I offered the Americans presents, which they would not accept. To one of them I handed a cup of liquor, which he took and drank but immediately spat it out. In the meantime the interpreter who went ashore was led to their camp, where he was offered whale blubber, which he accepted. When he wished to go back to the boat the Americans detained him and would not allow it; just how fast they held him it was difficult to say. In order to free him I was obliged to command the soldiers to fire in the air. When the guns were fired they all fell on the ground, and this gave the interpreter the chance to come aboard. The Americans made a dash for the boat, seized the painter, and started to haul the boat ashore. I feared that it would be smashed on the rocks and therefore shouted to cut the painter and slip the

cable. With all my men I returned safe on board and made a verbal report to the Captain Commander. At night the Americans built a big fire on the beach. That night there was an unusually strong wind, and we were compelled to strike the main and fore yards and wait for daylight. As soon as the 5th of September dawned we weighed anchor and tacked near the island with the intention of proceeding on our course, but the wind was contrary and the tide against us. We went back again to the island and anchored in 17 fathoms. While we were at anchor there rowed to us from the aforementioned island seven *baidarkas*, two of which came right up to the ship. It was evident that they had never before seen a gun, for when they came to us they were not in the least afraid. We gave them at this time an iron kettle and a few needles. They gave to us as presents two hats made of bark on which were fastened ivory images in the form of a human {p. 275} being. [3] These images are being sent together with this humble report to the honorable Admiralty College, but the hats as well as the sticks were lost at the time of our misfortune.

#### SKIRTING THE ALEUTIAN ISLANDS

All these islands are uninhabited and treeless. It is evident that the Americans come in baidarkas from the mainland to the islands to hunt sea animals and to catch fish. As to the way the Americans make their baidarkas from seal hide, it may be seen from the detailed drawing which I made on the map which is sent to the Admiralty College. Having taken on water we got under sail September 6 and continued on our course. We called that island Shumagin. We intended to go straight to Ayacha Bay, but contrary winds from the west as well as violent winds hindered us and caused us much suffering. Frequently we had to heave to in order to save ourselves. On September 24 we came to latitude 51° N where we sighted several islands [Adak, Atka] and, behind them on the WNW, the American mainland [Great Sitkin]. At this place there blew an indescribable gale from the west which continued until October 13. During the whole time we had to heave to and were carried to the eastward about 80 German miles. In order that the Admiralty College may form some idea of the storm it should be pointed out that the old navigators said that they had seldom seen anything like it. We were saved from it with great difficulty. A number of the men were down with scurvy, some died of it, and those who survived were too weak to work. Although, on account of the hard labor and the continuous inclement weather, we were at the end of our strength, yet with the help of God we made every effort to reach the Harbor of St. Peter and St. Paul. On October 25, being then in latitude 51° and some minutes, we sighted a high, rocky, and treeless island in NW by N, which we named St. Markiana [Kiska Island], On the 28th we saw another island to the NNW, about three miles distant, and in its neighborhood three small islands. As far as we could make out they were all bare and treeless. This island we named St. Stephen [Buldir]. The following day it was foggy, and on taking soundings and getting only 35 fathoms of water we hove to and did not take any chances. When it cleared a bit we noticed an island to the west which we named St. Abraham [one of the Semichi]. We then hoisted the sails and went on our way. It became very difficult to run the ship because, in addition to those who died, 40 were ill and those who were still about were very feeble. We continued under these conditions {p. 276} until November 4, on which day we sighted land [Copper Island] which we looked upon as a godsend because it was beyond our strength to keep any longer at sea. By observation this land is in latitude 54°, but by dead reckoning we thought we were in latitude 53° and in longitude some 140 minutes from Vaua. From this reckoning we hoped that the land in sight might be Kamchatka, some little distance north of Shipunski Cape. Our faulty reckoning was due to the fact that we had for a long time (as may be seen from our log book) thick weather and no sunshine to set us right.

#### VAIN ATTEMPTS TO SAVE THE SHIP

We and our men were greatly weakened from the severe attack of the scurvy and at the end of our strength and in great danger, for it may be said at that time the ship was without control. Of our men

there were only eight who, with great pain, could look after themselves, and of these three, one of them being the Captain Commander's man, could come on deck. All the others were sick unto death. We had only six barrels of water on board. As to provisions we had no sea biscuit or such like and only a little flour, butter, and meat. On top of this the shrouds on the mainsail above the catharpings on the right side were all torn, and therefore we could not carry any sail on the mainmast and, as was noted above, there was no one to do any repairing. At the particular time of our misfortune the wind was contrary for getting around the cape seen by us. Therefore, on November 5, realizing that we were in a bad state to remain longer at sea and that it was dangerous to wait for fair winds because our men were giving out so fast that we feared we should be left without any help whatever and the ship would be lost with all on board, the Captain Commander called together for consultation all the higher and lower officers and those of the men who were still able to drag themselves to the cabin. The members of the crew announced that because of their sickness and feebleness they were no longer able to do their work at sea. Taking this into account the Captain Commander and the higher and lower officers agreed to look for an anchoring place where we might winter in order to save ourselves and not be entirely destroyed by such a dreadful disease. All the men agreed to this, and we sailed before the wind towards the land and drew near it about five o'clock in the afternoon and anchored with the small bower in 12 fathoms of water and paid out about three-fourths of a cable. It broke about 80 fathoms from the end, and we were carried by the surf 5 fathoms, when we let go another anchor with the same result, and we were carried by the surf over [the reef] closer to the shore into 4½ fathoms, where we let fall the best bower and paid out three-fourths of a cable. By this time we had 49 of the crew on the sick list. On November 6 we lowered the longboat and moored the ship, but only after great difficulty since we were so short-handed. After this week, with the help of those men who, although with some effort, were still able to be on their feet, we did our best to transport {p. 277} the sick ashore and to put up for them tents made out of sails. When these were up we took the sick Captain Commander ashore on November 8; Fleet Master Khitrov, who was also ill, on the 15th; and many of the crew, not a few of whom died as they were being transported. On the 21st I, too, was so ill that I had to be taken off the ship because I was almost helpless, and there was no one to bring water on board, and no one to look after the ship.

At this time the Captain Commander sent Constable Roselius with two other men with instructions to follow the shore in a northerly direction to determine whether the land on which we were was part of Kamchatka or some island; and, if Kamchatka, Roselius was to continue on his way until he came to an inhabited place and there carry out such orders as the Captain Commander gave him. Roselius was so weak that he did not go farther than 30 miles from our camp and returned without news. On November 21, the Captain Commander ordered me, with the higher and lower officers and members of the crew, to submit a report on the best way to save the ship. This was done, and the report was submitted on the 23rd, in which we recommended that the ship should be hauled up on the sandy beach near our camp and that the cargo should not be unloaded so that in case of a strong offshore wind and the breaking of the cables the ship would not be carried out to sea. The Captain Commander accepted the report and that same day, the 23rd, ordered Master Khitrov to put it into execution at the very first opportunity. On the 25th Khitrov started to go on board and, when he came to where the longboat was hauled up, was told by the boatswain, Alexei Ivanov, who was on watch, that there were only five able-bodied men. In dragging the longboat into the water one of the men got drenched to the skin and had to give up, which left four men who were completely exhausted. When Master Khitrov realized that with this handful of men he could not weigh the best bower anchor, that the wind at the time was blowing NNW straight on the rocky reef, which was about 150 fathoms in SSE direction from where the ship was at that time, and that the topmasts and yards were down, and even if there had been enough men it would be dangerous to move the ship in such weather, owing to the abovementioned reef, he became convinced that he could not carry out the task assigned to him. He then

came to me and explained the situation, and I advised him to make his report to the Captain Commander, which he did. From the 25th to the 28th it blew hard so that it was not possible to go on board to carry out the above-mentioned order. In addition to the other troubles Fleet Master Khitrov was quite ill with scurvy and unable to be about and was put in the same tent with the rest of us. On the night of November 28 a violent storm from NE broke the cable and drove the ship on the sandy beach on which we had planned to lay her up. On December 1 the Captain Commander sent the sailor {p. 278} Anchiugov with two other men along the shore to the south to explore and to learn whether the land on which we were was the mainland or some island. They came back on December 27 without any definite information.

#### WINTERING ON BERING ISLAND

On December 8, 1741, by the will of God, Captain Commander Bering died of scurvy from which he had been suffering for four months, and we buried him on the island where we lived. I succeeded him in command, and, with the assistance of Fleet Master Khitrov, every effort was made to find out where we were; but, owing to bad weather and other serious obstacles, it was not before the month of April that we knew anything certain. As soon as we were sure that we were on an island, we made a general inspection of the *St. Peter* to determine whether she was in good condition for going to Kamchatka and whether it was possible to get her into the water. Our examination showed that the vessel was so badly injured that she could not be repaired, that we had nothing to repair her with, and that we had not the facilities for getting her off since she was buried in something like seven feet of sand above the keel. We took council together as to how to get away from the island, and we found no other means (since the island was bare and treeless) than to break up the ship and make out of her for our voyage to Kamchatka as large a vessel as the timber would allow. To this plan all agreed, and we went to work in April and continued operations until May 5. On the following day (May 6), with the help of God, we commenced building the new vessel, the keel of which was 36 feet, beam 12, and depth 5 feet 3 inches. We worked as fast as we could, making use of every favorable moment.

The island on which we wintered extends from 54° to 56° north latitude, and from the southern cape, which we named Cape Manati, that is to say Sea Cow, it stretches from NNW to SSE. It is about 130 versts long and about 10 wide. There are no habitations on it and no signs that people ever lived there. There are no trees of any kind except in some places a few small willows. On the island are high mountains and volcanoes. In many places there are rocky bluffs, making it extremely difficult for sea-going vessels to approach, for on the whole island there are very few places where the beach is not full of rocks, stretching out into the sea for a verst or more, which are submerged at high tide and exposed at low tide. Where the beach is not rocky the surf runs high, and therefore it is quite dangerous to anchor in the roadstead. For ships that draw five or six feet of water there is no place for wintering, for we looked into the question of a harbor and sent for that purpose Fleet Master Khitrov to the south and boatswain Alexei Ivanov to the north, but they could not find one. When the wind blew from the west it brought us from Kamchatka pieces of timber that had been used in the building of huts, planks that had been used for fastening together rafts of logs, and broken deer sleds such as are used by the wandering Koriaks.

{p. 279}

Many times when the weather was clear some of our men saw, from the west side of the island, what seemed to be snow-covered volcanoes, but on account of the great distance we could not be sure about that, but our reckoning on the 1742 voyage leaves no room for doubt that the volcanoes in question were those of the Kamchatka coast. From the American side there floated over to us big pine trees, arrows, and paddles such as are not found in Kamchatka. While on the island we lived very poorly because our dwellings were holes made in the sand covered over with sail. The gathering of

wood was particularly difficult, for we were obliged to search for it along the beach and carry it on our backs as far as 10 or 12 versts. While we were there we and nearly all the men in our command suffered greatly from scurvy and for such a long time that some did not fully recover before spring when there were found some greens which could be used for food. During the whole winter our food, because we had no other provision, was, we might say, very poor, difficult to obtain, and not fit to eat. We had to hunt along the beach sometimes as far as 20 and 30 versts in the hopes of killing a sea animal, sea otter, sea lion, or hair seal, which is commonly called *tulen*. Having killed the beast we had to carry it on our backs the same long distance back to our camp. If we could not find live animals to kill we had to content ourselves with dead ones that were washed ashore, such as sea cows and whales. By spring the game was frightened away, and we had to live on the fur seals which came here at that time to breed. Their meat was especially nauseating; and, as it became more so as time went on, we took to hunting sea cows, huge animals, weighing no less than two hundred poods. One may form an idea of the appearance of these animals—fur seal, sea lion, and sea cow—from the sketches of them made on the map which I send to the Admiralty College. [4] From this time on we lived on sea cow meat, which is better than that of the other animals aforementioned.

On the island where we lived there were violent winds and even blizzards during the winter. It may be said that between December and March there was seldom a fair day. From March and during the spring and summer months there was almost continuous fog and dampness and little pleasant weather.

The delay in the construction of our vessel was due in part to the disagreeable atmospheric conditions just mentioned and in part to the poor health of the men and the great distance from the source of authority, which made it unsafe to hold them strictly to their work, and nothing could be done without the consent of all concerned. Adjunct Steller, who was with us, prospected the island for metals and minerals but found none. When with God's help the new ship was finished, I, with Fleet Master Khitrov and all the men, had a meeting to discuss what we should {p. 280} do with all the material on hand. We agreed to take with us a certain amount of iron for ballast, such provisions as we needed, a supply of fresh water, several barrels of salted sea cow meat, and all the crew with their baggage and to sail for Kamchatka. All the other material and supplies, the greater part of which was worthless, according to the testimony of the Fleet Master and the petty officers, it was decided to leave behind in the warehouse which we built for that purpose. Owing to the fall weather and our ignorance of the seaworthiness of our craft we did not think it wise to overload it. A list of all the material, good and bad, left behind is sent to the Admiralty College.

On August 10 we launched our newly constructed ship which we named the hooker *St. Peter*, and we rigged it on August 13. Having taken on board all the men to the number of 46, we started, with God's help, on our way to Kamchatka. On the night of August 15, while out at sea, the vessel, owing to her poor construction, sprang a big leak so that there was soon about two feet of water in the hold. We were in great danger, and to lighten the ship we threw out of the hold cannon balls and shot. By means of buckets and pumps we got rid of some of the water. When the leak had been somewhat attended to we proceeded on our course. On August 26 we sailed safely into the Harbor of the Holy Apostles St. Peter and St. Paul. There we heard that Captain Chirikov and his company had left this same summer for Okhotsk. We repaired the hooker *St. Peter* and set sail on September 1 with the intention of following him to Okhotsk, but after being out at sea for five days another big leak was discovered. In addition to other troubles the wind was contrary, so that we decided, all agreeing, to return for the winter to the harbor so that we might not suffer misfortune from such a leak in such an unreliable vessel and so late a season.

We are now in Kamchatka, where we plan to remain until the coming April, when we will repair the hooker and go to Okhotsk. If Captain Chirikov should still be there, I and my company will place ourselves at his orders; if he should be gone, we will proceed to Yakutsk, where I will try to carry out the instructions of the Admiralty College which I shall there receive; if there are no orders on hand, I will wait until they come.

I take this occasion to report to the Admiralty College that from the time we left the Harbor of St. Peter and St. Paul in the year 1741, and during the time we were out at sea and on the island, there died of scurvy at different times, officers and others, 31 men. The names of these persons and the dates of their death are sent on a special list.

Article 9 of the instructions which the Admiralty College gave to Captain Commander Bering reads that when the expedition shall have come to an end there should be forwarded to the Admiralty College the log book and the chart that shall have been made by the officers who were on the voyage. I and Fleet Master Khitrov fully meant to do that [make {p. 281} the chart] but we were in such trouble and so ill (all of which I have reported above) that we have not as yet been able to accomplish it. But the log book and a sketch map giving the outline of the American coast (which we wished to name, after the manner of other European discoverers, "New Russia" but did not feel empowered to do so without orders of the Admiralty College), as well as sketch maps of the islands of St. Elias, Shumagin, and the other neighboring islands are being sent to the Admiralty College this 15th day of November, 1742, by a special messenger, one of my men, the boatswain Alexei Ivanov. This man was a tower of strength when we were in trouble. The Captain Commander made him boatswain, and he fulfilled the duties of his position in an able manner. For greater safety in going through the country of the natives Ivanov is accompanied by Ivan Okulov, one of our soldiers, from a Tobolsk regiment. They are ordered to go by way of the Anadyr Post and to lose no time.

That which I have reported above about our hardships and suffering I humbly pray that the Admiralty College may receive.

Lieutenant SVEN WAXEL

Harbor of the Holy Apostles St. Peter and St. Paul

November 15, 1742

#### ENCLOSURE

List of the Officers and Men of the "St. Peter," Which Sailed from the Harbor of St. Peter and St. Paul in 1741, Who by the Will of God Died of Scurvy Either at Sea or on the Island Where We Wintered

The name of each person and the date when he died are noted below; and the island where we wintered, and which has been described above, we named Bering's Island.

Nikita Shumagin	Aug.	31,	1741
Andrei Tretyakov	Sept.	24,	1741
Alexei Kiselev	Oct.	19,	1741
Nikita Kharitonov	Oct.	20,	1741
Luka Zaviakov	Oct.	22,	1741
Stepan Bogdriev	Oct.	28,	1741
Karp Pashennoi	Oct.	31,	1741
Ivan Petrov	Nov.	2,	1741
Osip Chentsov	Nov.	4,	1741
Alexei Popov	Nov.	4,	1741
Ivan Davidov	Nov.	4,	1741
Ivan Nebaranov	Nov.	5,	1741
Nils Jansen	Nov.	8,	1741
Mikhael Toroptsov	Nov.	11,	1741
Ivan Emelianov	Nov.	15,	1741
Ilya Dergachev	Nov.	15,	1741
Vasili Popkov	Nov.	15,	1741
Seliverst Tarakanov	Nov.	15,	1741
Savin Stepanov	Nov.	16,	1741
Mark Antipin	Nov.	20,	1741
Semen Artemev <sup>[5]</sup>	Nov.	22,	1741
Andreyan Eselberg	Nov.	22,	1741
Alexei Klementev	Dec.	4,	1741
Nikita Khotyaintsov	Dec.	9,	1741
Ivan Tretyakov	Dec.	17,	1741
Prokofei Efintsov	Dec.	27,	1741
Fedor Panov	Jan.	2,	1742
Ivan Lagunov	Jan.	8,	1742
	Andrei Tretyakov Alexei Kiselev Nikita Kharitonov Luka Zaviakov Stepan Bogdriev Karp Pashennoi Ivan Petrov Osip Chentsov Alexei Popov Ivan Davidov Ivan Nebaranov Nils Jansen Mikhael Toroptsov Ivan Emelianov Ilya Dergachev Vasili Popkov Seliverst Tarakanov Savin Stepanov  Mark Antipin Semen Artemev <sup>[5]</sup> Andreyan Eselberg Alexei Klementev Nikita Khotyaintsov Ivan Tretyakov Prokofei Efintsov Fedor Panov	Andrei Tretyakov Sept. Alexei Kiselev Oct. Nikita Kharitonov Oct. Luka Zaviakov Oct. Stepan Bogdriev Oct. Karp Pashennoi Oct. Ivan Petrov Nov. Osip Chentsov Nov. Alexei Popov Nov. Ivan Davidov Nov. Ivan Nebaranov Nov. Mikhael Toroptsov Nov. Ivan Emelianov Nov. Ivan Emelianov Nov. Seliverst Tarakanov Nov. Savin Stepanov Nov. Mark Antipin Nov. Mark Antipin Nov. Andreyan Eselberg Nov. Alexei Klementev Dec. Nikita Khotyaintsov Dec. Fedor Panov Jan.	Andrei Tretyakov Sept. 24, Alexei Kiselev Oct. 19, Nikita Kharitonov Oct. 20, Luka Zaviakov Oct. 22, Stepan Bogdriev Oct. 28, Karp Pashennoi Oct. 31, Ivan Petrov Nov. 2, Osip Chentsov Nov. 4, Alexei Popov Nov. 4, Ivan Davidov Nov. 5, Nils Jansen Nov. 8, Mikhael Toroptsov Nov. 11, Ivan Emelianov Nov. 15, Ilya Dergachev Nov. 15, Vasili Popkov Nov. 15, Seliverst Tarakanov Nov. 15, Savin Stepanov Nov. 16,  Mark Antipin Nov. 20, Andreyan Eselberg Nov. 22, Alexei Klementev Dec. 4, Nikita Khotyaintsov Dec. 9, Ivan Tretyakov Dec. 17, Prokofei Efintsov Dec. 27, Fedor Panov Jan. 2,

Altogether, with the Captain Commander, 31 men. [6]

Lieutenant Sven Waxel

- Archives of the Ministry of Marine, Petrograd: Papers of the Admiralty College, 1742-1746, No. 2, pp. 233 ff. On the top of the first page is written "Received September 4, 1743, from the hands of Boatswain Alexei Ivanov, who was sent here for that purpose." The report was passed on to the Senate two days later, and to the Cabinet on September 17.
- Yushin gives 59° 49′, Khitrov 59° 39′. The correct latitude of the southern point (Cape St. Elias) is 59° 48′, of the northern point 60° 0′, and of the *St. Peter's* anchorage 59° 56′.
- These so-called hats were eye shades which the hunters used when out at sea. Cook gives the following description of them: "All of them [Aleuts of Unalaska] have a kind of oval snouted cap, made of wood, with a rim to admit the head. These caps are dyed with green and other colors; and round the upper part of the rim are stuck the long bristles of some sea animal [sea lion] on which are strung glass beads; and on the front is a small image or two made of bone." (James Cook: A Voyage to the Pacific Ocean, London, 1784, Vol. 2, p. 51.) See Fig. 12, lower.
- [4] Reproduced by W. H. Dall as Pl. 70, Appendix 19, U. S. Coast and Geodetic Survey Rept. for 1890.
- [5] His death not mentioned in the log book.
- [6] Waxel left out the name of the sailor Nikita Ovtsin, who died on November 19 (see log book).

## CHAPTER VII

# THE JOURNAL OF CHIRIKOV'S VESSEL, THE "ST. PAUL"

The second of the two vessels that started on June 4, 1741, from Petropavlovsk on that eventful voyage was the *St. Paul*, Captain Alexei Chirikov in command. The first-hand records consist of a log book, a daily journal of the voyage, and Captain Chirikov's report to the Admiralty College in St. Petersburg. Of the originals<sup>[1]</sup> in the Russian archives, a translation of the journal is given in this chapter and of Captain Chirikov's report in the next chapter. It has not been deemed necessary to publish the log book, as, other than routine navigational information, it contains nothing that is not reported even more fully, in the journal and report. The log book has, however, been used in plotting the track of the *St. Paul* (see p. <u>330</u>, footnote 1).

JOURNAL KEPT ON THE SHIP "ST. PAUL" IN COMMAND OF CAPTAIN ALEXEI CHIRIKOV AT THE TIME IT MADE THE VOYAGE EAST FROM THE KAMCHATKA HARBOR OF THE HOLY APOSTLES PETER AND PAUL TO THE WESTERN COAST OF AMERICA IN THE YEAR 1741

The reckoning begins from the landmark called Vaua at the mouth of Avacha Bay, situated in latitude 52° 53′ north, longitude (according to the observation taken recently by Professor of Astronomy Delisle de la Croyère) 127° 55′ from the meridian of St. Petersburg and 175° 55′ from the Peak of Teneriffe Island. For our reckoning we take the meridian which runs through Vaua as the first meridian. We reckon in knots, of which there are sixty to the degree. After June 4 we marked on the chart our daily position in latitude and longitude, the rhumb, and the distance from Vaua.

Log book: Archives of the Hydrographic Section of the Ministry of Marine, Petrograd: 1741-43, Nos. 645-648. Another log book, under 1742, No. 1706.

Journal: Archives of the Ministry of Marine, Petrograd: Papers of the Admiralty College, 1743, No. 16.

Report: Archives of the Ministry of Marine, Petrograd: Papers of Captain Commander Bering, No. 44.

{p. 284}

June 4, 1741

From Vaua we sailed on the rhumb S50°E, distance 8.5 knots.

June 5, 1741

From Vaua rhumb S68°E.

Saw the *St. Peter*, Captain Commander Bering in command, on the rhumb W by S, 5 knots distant. We fired a gun as a signal for the Captain Commander to come closer to us since the wind was such that we could not go to him. From us it seemed that the course sailed was more southerly than agreed

upon. It had been decided by all the officers and by Professor Delisle de la Croyère to sail SE by E true compass. That same hour the Captain Commander acknowledged our signal by firing a gun and stood straight for us.

SEARCH FOR DE GAMA LAND

Although Juan de Gama Land is an island, consequently not a part of the American continent, yet we decided on the course we did because our instructions called for an examination of the islands lying on the way to America. It was agreed in case we failed to find land in latitude 46° N, to sail steadily E by N until we met with success. If on either of the courses SE by E or E by N we discovered land it was our plan to coast along it from east to north or north to west, depending on its position, but not to follow it up if it extended between south and east. In that case we were to leave it and go east until we came across [other] land and keep this in sight while likewise going northerly, to latitude 65° or at least as far as, with the help of God, the time would permit. If we reached latitude 65° in good time we planned to sail due west to the Chukchi country and in this way determine the distance between America and Asia and when that was accomplished to return to this harbor. If on the above-mentioned rhumb we should run into head winds then we agreed to keep as close to the rhumb as possible until, with God's help, we discovered land, which we would examine according to the instructions of the Captain Commander. In planning the voyage we had to keep in mind that we must return to this harbor towards the end of September. Although we discussed the plan suggested by the Admiralty College, before we left, of sailing (because the distance was supposed to be short) across from the Chukchi land to America, yet we did not do so because it was too early.

## June 6, 1741

Latitude by observation 52° 02′ N; from Vaua, longitude 1° 57′ 3″ E, rhumb S54°30′E, distance 87.9 knots.<sup>[2]</sup>

{p. 285}

At 1:30 in the afternoon the Captain Commander, in answer to our signal mentioned above, came close to our ship. Through the speaking trumpet we told him that we signaled because he was on the rhumb W by S, 5 knots distant, wind SW by W, and that we ought to keep closer together. If we failed to do so we might become separated in foggy weather and spend valuable time in looking for one another, for we were on the course agreed upon and the wind fair.

The same day the Captain Commander signaled for one of our lieutenants. Captain Chirikov requested that, unless it was an urgent matter, the communication should be made through the speaking trumpet, for to send a lieutenant necessitated the lowering of a boat and the loss of time. It was replied (from the *St. Peter*) that if we had any communication of importance to make to the Captain Commander we should send a lieutenant; if we had not we need not send him, and that this was all they wished to tell us. After this the signal was taken down.

As in the log book of the *St. Peter*, the positions refer to noon of the astronomical day. For the difference between the civil and the astronomical date, see footnote 6, p. 50. In the journal of the *St. Paul*, however, the rhumb and distance from Vaua are reckoned differently from what they are in the log of the *St. Peter*. The rhumb is expressed as direction within a quadrant instead of in points of the compass, as there (footnote 2, p. 37); the distance, in knots, or nautical miles (60 to a mean degree of latitude), instead of in German miles (15 to a degree). Comparing the entries for June 6 and reducing them to a common term, we get: (1) rhumb: *St. Peter*, SE by E3°30′E, or, in azimuth, 120° 15′; *St. Paul*, S54°30′E, or 125° 30′; (2) distance, *St. Peter*, 25¼ German miles, or 101 knots; *St. Paul*, 87.9 knots. For the track of the *St. Paul* Pl. 1 should be consulted throughout.

#### June 7, 1741

Latitude 50° 55′; from Vaua, longitude 4° 26′ 7″, rhumb S54°21′E, distance 201.4 knots.

## June 8, 1741

Latitude 49° 52′; from Vaua, longitude 6° 49′, rhumb S54°41′E, distance 313 knots.

At the fourth hour in the afternoon the Captain Commander signaled for our ship to take the lead.

Latitude by observation 48° 42′; from Vaua, longitude 9° 09′ 6″, rhumb S54°08′E, distance 428.4 knots.

## June 10, 1741

Latitude by observation 47° 45′; from Vaua, longitude 10° 53′ 9″, rhumb S53°33′E, distance 518 knots.

At the fifth hour the *St. Peter* came near us, and we told them that at night we would heave to in order to take soundings and when we did that we would hang a lantern at the ensign staff and that they should keep a lookout for it and not run into us.

{p. 286}

## June 11, 1741

Latitude 46° 58′; from Vaua, longitude 12° 38′ 8″, rhumb S53°56′E, 603 knots.

At the sixth hour Captain Commander signaled to wait for him and to do that we hove to. At 6:30 we talked over with him the latitude, the longitude, and the distance from Vaua. Proceeded on our course. It was understood that if in the nighttime we took soundings and got bottom we should fire a gun and bring to.

#### June 12, 1741

Latitude by observation 46° 05'; from Vaua, longitude 13° 35' 5", rhumb S52°20'E, distance 667.7 knots.

Latitude 46° 03'; from Vaua, longitude 14° 0' 1", rhumb S53°02'E. distance 682 knots.

At 3:30 in the afternoon we hove to while the *St. Peter* came up to us. Lieutenant Waxel, through the speaking trumpet, announced that according to the decision reached by the Captain Commander, the officers, and the Professor of Astronomy, Delisle de la Croyère, it was time to change the rhumb and to sail E by N by true compass. From our ship it was replied that Captain Chirikov and his officers agreed to this, since the observations made at noon [recorded under June 12] gave our position as latitude 46° 05′ N, rhumb from Vaua S52°20′E. The conversation ended by all agreeing to sail E by N true compass. That same hour we looked from the crosstrees for land between S and W, also S and E, but saw no land. We filled our sails and went on the rhumb agreed upon.

June 14, 1741

Latitude 46° 18′; from Vaua, longitude 14° 10′ 7′, rhumb S54°20′E, distance 677 knots.

June 15, 1741

Latitude 47° 41′; from Vaua, longitude 14° 23′ 4″, rhumb S60°26′E, distance 632.3 knots.

June 16, 1741

Latitude 47° 55′; from Vaua, longitude 14° 39′ 1″, rhumb S61°58′E, distance 634.1 knots.

At the beginning of the fourth hour in the afternoon we came about and went on a port tack in order to get closer to the Captain Commander, who was from us SE by S, about  $3\frac{1}{2}$  (?) knots away. About the middle  $\{p. 287\}$  of the hour we shook out the first reef in the fore-topsail; at the end of the hour we came about on a starboard tack.

At the end of the fifth hour we came up with the *St. Peter*. We lowered the staysail, clewed up the foresail, and inquired through the speaking trumpet how far north we should go in case this east wind held on and whether a signal would be given us when it was time to put about. In reply we were told that no changes would be made without a signal. At the beginning of the eighth hour the Captain Commander came about and so did we.

June 17, 1741

Latitude 48° 12′; from Vaua, longitude 15° 49′ 5″, rhumb S65°0′E, distance 665 knots.

June 18, 1741

Latitude 48° 53'; from Vaua, longitude 17° 30' 05", rhumb S70°04'E, distance 704 knots.

About the middle of the fifth hour in the morning a gun was fired from the *St. Peter* as a signal for us to come up. We brought to, since we were to the leeward; and in the meantime the *St. Peter* drew close to us, and Master Khitrov, speaking through the trumpet, informed us that we were now near 49° 0′N, and that the place on the 46th parallel which lies on the agreed course from Vaua is now S½W from us; consequently we should now come about on another tack. I replied that we should [not?] come about with the wind as it stands because we are now sailing NE½E true compass, which course is the same as E by N from the 46th parallel, a difference of 2½ rhumbs. If we came about on another tack we should be sailing SSW½W, a difference of 11½ rhumbs, which would lead us far away from our main course. Therefore I suggested that we proceed on the course we are on, making use of the north and west winds, until we had come at least as far as the 53rd parallel. No reply was made to this. We filled our sails and went our way.

June 19, 1741

Latitude 49° 31′; from Vaua, longitude 18° 36′ 2″, rhumb S73°53′E, distance 727.7 knots.

SEPARATION OF THE TWO VESSELS

June 20, 1741

Latitude 48° 49'; from Vaua, longitude 17° 41' 7", rhumb S69°58'E, distance 712 knots.

At the third hour in the morning the *St. Peter* was 10 knots distant; at the fifth hour she began to disappear from sight.

The spot where we last saw the ship was to the north, latitude 48° 59′, longitude from Vaua 18° 0′, distance 10 knots.

{p. 288}

June 21, 1741

Latitude by observation 48° 27′; from Vaua, longitude 17° 29′, rhumb S68°10′E, distance 716 knots.

At the beginning of the ninth hour wind moderated; hoisted mainsail and foresail and proceeded on our course; lowered main-staysail. The signal code which the Captain Commander gave us said that in case we parted we should look for one another at the place where we last saw one another. I gave the order to steer as near as possible for that spot, but this was difficult as it was NNE from us and the wind was dead ahead.

June 22, 1741

Latitude 48° 06′; from Vaua, longitude 18° 37′ 8″, rhumb S67°59′E, distance 765 knots.

June 23, 1741

Latitude 48° 15′; from Vaua, longitude 20° 20′ 3″, rhumb S70°15′E. distance 823 knots.

At the fifth hour in the morning we gave up looking for the St. Peter and with the assent of all the officers of the St. Paul we went on our way.

June 24, 1741

Latitude by observation 48° 03′; from Vaua, longitude 23° 14′, rhumb S71°53′E, distance 933 knots.

June 25, 1741

Latitude 48° 22'; from Vaua, longitude 26° 24' 2", rhumb S74°54'E, distance 1,040 knots.

June 26, 1741

Latitude by observation 48° 11′; from Vaua, longitude 29° 14′, rhumb S75°48′E, distance 1,149 knots.

At the beginning of the twelfth hour in the morning we thought we sighted mountains between N and NE, and to make sure we steered NE by compass.

June 27, 1741

Latitude 48° 34′; from Vaua, longitude 30° 52′ 4″, rhumb S77°32′E, distance, 1,200 knots.

At the end of the fourth hour in the afternoon we discovered that the supposed mountains were clouds and therefore went back to the regular course.

June 28, 1741

Latitude 48° 59′; from Vaua, longitude 33° 0′ 5″, rhumb S79°24′E, distance 1,269 knots.

{p. 289}

EASTWARD COURSE

June 29, 1741

Latitude 49° 22′ 1″; from Vaua, longitude 34° 58′ 1″, rhumb S80°53′E, distance 1,332 knots.

June 30, 1741

Latitude 49° 47′; from Vaua, longitude 37° 06′ 8″, rhumb S82°24′E, distance 1,407 knots.

July 1, 1741

Latitude 50° 27′; from Vaua, longitude 40° 31′, rhumb S84°28′E, distance 1,514 knots.

July 2, 1741

Latitude 50° 48′; from Vaua, longitude 42° 0′ 4″, rhumb S85°24′E, distance 1,559 knots.

July 3, 1741

Latitude 50° 50′; from Vaua, longitude 42° 06′, rhumb S85°29′E, distance 1,562 knots.

July 4, 1741

Latitude 51° 03′; from Vaua, longitude 42° 40′, rhumb S86°01′E, distance 1,584 knots.

July 5, 1741

Latitude 51° 32′; from Vaua, longitude 45° 12′ 8″, rhumb S87°13′E, distance 1,668 knots.

July 6, 1741

Latitude 51° 58'; from Vaua, longitude 47° 33' 1", rhumb S88°12'E, distance 1,751 knots.

July 7, 1741

Latitude 52° 10′; from Vaua, longitude 48° 36′, rhumb S88°37′E, distance 1,773 knots.

At the eighth hour in the evening we noticed considerable green-looking vegetation afloat, which we thought was grass, and therefore we brought to in order to take soundings. No bottom at 100 fathoms.

Examined the vegetation and learned that it was not (sea) grass but a species found in thick water resembling a sea nettle which is washed ashore in large quantities.

July 8, 1741

Latitude 52° 32′; from Vaua, longitude 48° 45′, rhumb S89°19′E, distance 1,772 knots.

July 9, 1741

Latitude 52° 49′; from Vaua, longitude 49° 08′, rhumb S89°50′E, distance 1,782 knots.

{p. 290}

July 10, 1741

Latitude 53° 10′; from Vaua, longitude 51° 18′, rhumb N89°28′E, distance 1,852 knots.

July 11, 1741

Latitude 53° 21′; from Vaua, longitude 52° 04′, rhumb N89°09′E, distance 1,874 knots.

July 12, 1741

Latitude by observation 54° 27'; from Vaua, longitude 55° 16', rhumb N87°15'E, distance 1,959 knots.

Saw a shore duck today.

July 13, 1741

Latitude by observation 54° 41′; from Vaua, longitude 58° 03′ 5″, rhumb N86°59′E, distance 2,053 knots.

Saw a shore duck, a gull, and two old floating trees.

July 14, 1741

Latitude 55° 09′ 6″; from Vaua, longitude 60° 41′, rhumb N86°21′E, distance 2,145 knots.

At the beginning of the first hour in the morning we noticed near the ship three wide and long strips of very white water. We brought to and took soundings, but no bottom at 100 fathoms. We drifted into the first strip, which was about half a verst long and 200 fathoms wide, and later into the other strips, which were smaller. The color of the water was different, possibly owing to the movement of a school of fish; but we do not know for certain the cause of it. As the night was dark and foggy we were afraid of running ashore and therefore during the second and third hours we sailed by the wind on the course W by N by the compass.

At the third hour in the morning we saw a large number of shore ducks, gulls, a whale, porpoises, and three medium-sized pieces of driftwood that had been in the water for some time.

DISCOVERY OF LAND: CAPE ADDINGTON

July 15, 1741

Latitude 55° 36′ 3″; from Vaua, longitude 61° 51′, rhumb N85°42′E, distance 2,178 knots.

At the beginning of the fourth hour in the morning [i.e., 3 A.M.] we sighted land, took its bearings, and went by the wind on a left tack. Shook out reef in fore-topsail. At the ninth hour took soundings and at 60 fathoms got bottom of gray sand. The parts of the shore which we saw today are quite mountainous. We took a number of soundings within three to five knots from shore and got nowhere

less than 60 fathoms, bottom gray $\{p. 291\}$ sand and in places small rocks. Many different kinds of ducks flew past our ship.	

10 шарыни 53.10 . Ihana si is. flat o Nul 0 8 28. данновый. 11 morouna 53.21. ghuna 52 04. planto o Nat 0 85.09. garantine 12 mapuna Cammilana sa 27. ghunu si 16 phonto i Nul 0 27.15. 13 waspuna yenempland sa 41. ghana se. 03.5. Male o Nab 0 86. 59. parmente 2053 hounging. Captar depented young gato my, ugha glococo rehibiture emajor. 14 unpina ss og 6. ghuna 60. 41. falt o Nut 0 2621. parmobnic 2145 mnyml. Charact Telebane raid Thenolynora, Hougher onehe Thena onling вогу, широними изогить повости, уветемь отоб веля итана Trobal | Sugeda rope, elso pair oggin delale, harfmale mijogot homb, Thouse Sends errer canentar offermats, unant sperfelate not cobhemu capent, clonen eggenepolant. Tromont namero Halprie Tieboise , Remoper dien Perenue amousaneand tono onal omatha boyas, ouglaste Contine respondences new or puter. anothunno orete manda omina desta Sname nesosus o'na. Frontes doina nots Tutuna, emy manent . Treges ordenela Trono Gentemila HENdum Natifiel Omoge Timplate la Honodynola bropemsent ray boutet gotone Amabuga Seperobe ymout, arabib, Thington sumies, honepour Canons ватры повошей зубем ногаща стари. 55. 363. ghuna 61. 51. pyll o Nub 0 85. 42. po 15 MA BHNO 2178 honnymb. imit hair Charact Elen elmore rain Tronolynets, ormaning Beautiffee Tresent trouds of our lange water roll, hogala your Brapiers purt of Estrumb tany offersta tomb whomis rugent formande Bernal, Spenme tilione ligen

Fig. 13—Facsimile of a page of the journal the St. Paul: entries of July 10-14 and first part of July 15, 1741. the last recording the discovery of land (for text, see opposite page).

At two in the morning we distinguished some very high mountains and, as the light at the time was not very good, we brought to. An hour later the land stood out much better and we could make out trees. This must be America, judging by the latitude and the longitude, for we were at that hour in latitude 55° 21′ N and longitude from Vaua 61° 55′. From this place we took the following bearings according to the corrected compass: in the south the land seemed to end in S36°19′E, distant about 30 knots; the shore nearest to us had three projections in N72°41′E; the cape<sup>[3]</sup> ending in the north bore N19°41′E. From the third hour proceeded N¾W 8 knots. At 5:30 in the morning the three projections were on the rhumb S70°19′E; the cape which seemed to end in the north was on the rhumb N34°41′E. We examined the newly discovered coast to the north; the low cape was on the rhumb N39°22′E; at 8:30 in the morning the coast seemed to end in N33°0′W.<sup>[4]</sup>

- [3] Cape Addington. (Identifications in this and the next chapter by E. P. B.)
- Coronation Island.—[The lack of chronological sequence in the entry under July 15 may be due to the fact that the first paragraph is a general summary of the events of the day, while the second paragraph takes them up in detail. To this may also be due the seeming discrepancy in the hour when land was first sighted. At 2 A.M. the mountain tops were first seen; at 3 A.M. the coast itself became visible.— EDIT. NOTE.]

# July 16, 1741

Latitude by observation 56° 15'; from Vaua, longitude 60° 57' 2", rhumb N84°48'E, distance 2,140 knots.

At the fourth hour in the afternoon we lowered a boat and sent boatswain Trubitsin and eight men to the bay sighted an hour and a half ago. When he reached there he had orders to take soundings and to examine it to see whether it offered good anchorage and protection from the winds. He was told to keep an eye on our ensign flagstaff and to listen for guns signaling for him to return to the ship. At 6:30 in the afternoon we saw our boat near the shore; we came about so as to get closer to it and hove to.

At the beginning of the eighth hour the boat came back and we took it in tow and stood off. Trubitsin reported that he took soundings within 60 fathoms of the cape and got 40 fathoms and that the bay was unprotected from south and west winds. He said also that he saw large fir, spruce, and pine trees on the beach, many sea lions on the rocks, but no sign of human beings or their habitations. At the seventh hour in the morning there was an endless flight of large flocks of birds past the ship, the same species that are found in Kamchatka and known as *aru* and *urili* [murres and cormorants].

At noon we were from seven to three knots from shore, depth of water {p. 292} from 60 to 62 fathoms. Observed many ducks and gulls of different species, also sea animals—whales, sea lions, and walrus.

At the ninth hour in the morning the cape to which Trubitsin was sent bore S by E½E, distant three knots. About the middle of the hour [ninth] we sighted on the rhumb E by S½E, distant six knots, three small islets<sup>[5]</sup> close to one another and right up against the shore or very close to it, for we could

not see clearly because of the fog. At end of the tenth hour land<sup>[6]</sup> loomed up through the fog on the rhumb N by E¾E or almost ENE, but the fog came down again and hid it. We took soundings, no bottom. Proceeded on our course.

At noon<sup>[7]</sup> we caught sight through the fog of a very mountainous land on the rhumb  $N\frac{1}{4}E$ , distant not more than three knots, which stretched from  $NW\frac{1}{4}W$  to  $SE\frac{1}{4}E$ . We sailed parallel to it, keeping it on the east from three to five knots.

- [<u>5</u>] Hazy Islands.
- [6] Cape Ommaney.
- [7] Close to Puffin Point, just north of Cape Ommaney.

July 17, 1741

Latitude by observation 57° 39′; from Vaua, longitude 58° 54′ 2″, rhumb N82°43′E, distance 2,059 knots.

About the middle of the sixth hour in the afternoon the fog began to clear and we caught sight of the coast parallel to which we were running. At the seventh hour we took soundings, depth 75 fathoms. At the tenth hour in the morning lowered the boat for the purpose of sending it ashore. From the first to the ninth hour in the afternoon we went parallel to the shore, having it to the east of us about three or four knots distant. The land was full of mountains, some covered with snow and all with trees. At the eighth hour in the evening the coast seemed to end<sup>[8]</sup> in N¾E, distant 8 knots; and in its place appeared low land with sea cliffs, with the high mountains receding in the background. At the ninth hour in the morning the coast parallel to which we were sailing ended<sup>[9]</sup> in NNW½W, distant 30 knots. Behind us there was a cape<sup>[10]</sup> in SE by S¼E, distant 45 knots.

At noon<sup>[11]</sup> the cape which we saw at the ninth hour in NNW¼W [sic], distant 30 knots, is now on that same rhumb, distant 19 knots.

- [8] The south shores of Sitka Sound.
- [9] Cape Cross.
- [<u>10</u>] Cape Edgecumbe.
- [11] At noon the *St. Paul* was off Cape Edward.

At 3:30 in the afternoon we went as close to the shore as we dared. We sent the boat ashore in charge of Fleet Master Dementiev who had with him ten armed men. He took with him a hand compass, a small lead, two empty water casks, a grapnel, and a cable. He had written {p. 293} orders; and among other things he was told to make for the opening [12] which seemed to us a bay and to take its bearings. The position of the bay and other details relating to it are recorded in their places so that it can be more easily identified.

At the eighth hour in the afternoon we sighted a low shore in N by E<sup>3</sup>/<sub>4</sub>E, distant 7 knots, which stretched to SE and SE by E. The bearings of the place into which the boat was sent we did not see.

At the beginning of the fifth hour in the afternoon the second mountain, behind which is another broad mountain covered with snow, is in NE¾E; the bay into which the boat was ordered bears NNE¾E, distant 5 knots. There is still another mountain with a sharp peak, somewhat crooked on the right side; and, when you look at it, it is in ENE¼E; opposite, or a little south of it, is a small island or a piece of rather low land covered with medium-sized trees. North of this island and opposite the bay were seen in places projections of bare rocks.

At the end of the day we saw high snow-covered mountains extending to the northward and ending in NW by N.

According to the reckoning at 4:30 in the afternoon, taking into consideration the bearing of the bay, we set down the position of the bay into which the boat was sent as latitude 57° 23′ N, longitude from Vaua 59° 36′. distance 2,059 knots, rhumb N82°28′E; by correction the latitude is 57° 50′, longitude 58° 54′.

From this place we again started a new reckoning, because for some time after July 17 we beat up and down the bay so as not to get too far from it; but the strong winds and tides carried us out 20, 30, and more knots.

[<u>12</u>]

The St. Paul was off Lisianski Strait.

#### July 19, 1741

At the third hour in the afternoon took the bearings of a round, forested volcano; below it was a low, thick, dark green forest on a white cliff in NE½E; the white cliff was distant about 6 knots. Another volcano to the left of it and smaller was in NE by N½E, some distance from shore; a high bare cape covered with a clump of high trees in SSE½E, distant 12 knots.

At the middle of the fifth hour in the afternoon we saw a mountain in NE by N½E, distant 30 knots, another in NNE¾E, distant 32 knots; after this we saw no more land to the north beyond the high mountain which is in N¼W, distant 30 knots; then the mountain was N by W¾W, distant 40 knots. From this hour we observed lower ground through the cape in E by S¼E, opposite which we supposed our boat had gone into the bay.

{p. 294}

At the eighth hour in the afternoon we saw a high bare cape which at the third hour bore SSE½E, distant 12 knots; now it bears SE by S½E, 15 knots.

At the fourth hour in the morning we saw that the small far-away cape which at the eighth hour bore SE by S½E now bears SE½E, distant 25 knots; the mountain which at the fifth hour bore N by

During the twenty-four hours the wind shifted about; it was foggy, cloudy, rainy. The heavy wind and rain carried us away from the place where the boat had gone and from which it had not yet returned.

Boat has not yet returned. We worked hard to come closer to the place to which it had gone.

No boat. We went near the place into which it had been ordered.

From about the first hour in the afternoon we kept parallel to the coast and, according to our opinion, close to the place where the boat went; but owing to the heavy fog we could not identify the landmarks.

At the second hour we thought we were opposite the exact spot where the boat was, and to summon it we fired two guns. Depth of water 70, 75, and 80 fathoms; bottom of sand and large rocks.

At the fourth hour the fog lifted a little and we noticed smoke on the beach E by  $N\frac{1}{4}E$ , 5 knots, and we supposed that it was made by our men because during all the time that we followed the shore we saw no human habitations, no boats, and no fires. Took soundings and got 80 fathoms.

At the seventh hour wind very light, and the air clear from fog, and the landmarks of the place into which the boat was sent stood out. The fire burned in the very place into which the boat went, and we took it for granted that it was kept up by our men, and we fired seven times at intervals as a signal for them to come out; but no boat appeared, although the weather was fair. We noticed, however, that after we signalled the fire on the beach grew bigger.

At the tenth hour in the evening we hung out a lantern at the ensign staff so that the boat might see us if it came out.

Midnight. The fire on the beach bore ENE1/4E.

At the ninth hour in the morning no fire on shore; half hour later a little smoke in ENE3/4E, and then it again became invisible.

{p. 295}

At the eleventh hour a walrus swam past the ship. At the middle of the twelfth hour lowered the small boat for the purpose of sending it ashore to help the men in the large boat.

Noon. The place into which the boat was sent bore ENE½E, 9 knots.

No boat, although we sailed close up to the place into which it went.

The weather was fair enough for a considerable length of time for the boat to come out; since it did not appear we concluded that it must be damaged and could not. All the officers, higher and lower, were of the opinion (which they put in writing) that it was necessary to find out what was the matter with the boat and for that purpose to send, while the sea was quiet, the small boat with a carpenter and a calker with the necessary tools to repair the boat, as well as provisions, since those ashore had only enough for a week. Boatswain Sidor Savelev volunteered to take the mechanics ashore, and the sailor Sidor Fadiev, who expressed a desire to go along, was detailed to accompany them. The carpenter's name was Nariazhev Polkovnikov and the calker's was Gorin. They left at one o'clock in the afternoon, and we, having a light wind, followed them to shore. The boatswain had orders that as soon as he landed he should build a fire to notify us of his arrival and to signal the condition of the men and the boat. He was ordered to leave ashore the carpenter and the calker to repair the boat, but he himself was to return without delay to the ship with Dementiev and as many others as he could accommodate. We sailed up quite close to the land, on which a heavy sea was running, so that we had difficulty in getting away, for the sails made little headway against the sea. We saw the boatswain near the shore in the sixth hour of the afternoon; but he made no signals and, although the weather was fair, did not come back.

In the fifth hour we brought to in order to wait for the two boats; we watched for signals but in vain; we took soundings and got 65 fathoms and a bottom of big rocks. For two or three versts from shore the water was 70, 65, and 60 fathoms, and the bottom bad. Many rocks were seen both under and above water on which the surf was playing. For these reasons we could not anchor.

At the seventh hour we came about and moved away from shore because we had no signals from the boatswain and the men.

At the ninth hour we steered for the shore to watch for signals. Half an hour later we were so close to shore that we could see the rocks and the surf playing on them, but no signals. Because it was night we decided to go a little farther from land. The place where the two boats went bore NE¾E, 3 knots. We fired a gun as a summons to the men ashore; at the time there was hardly any wind, the ship was making almost no {p. 296} headway, and those ashore had the weather in their favor for coming out. As we fired from our cannon we thought we saw some one on shore shooting a gun, but we heard no noise. We observed also a fire on the beach as if in answer to us. We fired another gun.

At the ninth hour in the evening we observed fire on the beach. Took soundings, 66 fathoms; very little wind. We hung out two lanterns, one at the ensign staff and the other at the gaff. The fire on the beach appeared and disappeared by turns.

At the first hour in the afternoon we saw the fire.

At the third hour we fired guns to summon the boats.

At the fourth hour we fired guns.

At the tenth, eleventh, and twelfth hours we tacked close to the place into which the boats had gone. Our position is latitude  $57^{\circ}$  51' N.

Latitude by observation 57° 50′ 6″; from Vaua, longitude 57° 10′ 2″, rhumb N82°35′E, distance 2,007 knots.

First hour. We noticed two boats rowing from the bay into which our boats had gone; one of them was large, and the other small. We naturally thought they were our boats, and we stood towards them.

There was very little wind stirring, and I ordered that the sails be taken in and the shrouds tightened[?]. When the small boat drew close to us we became aware that it was not our boat, for it had a sharp bow, and that those in it did not row with oars but paddled. The boat did not, however, come near enough so that we could see the faces of those in it. All that we did see was that it contained four persons, one at the stern and the others at the paddle. One of them had on clothes of red material. Being that far away they stood up and shouted twice "Agai, Agai," waved their hands, and turned back to shore. I commanded my men to wave white kerchiefs and to invite those in the boat to come to our ship. Many of my men did that but it did no good; the boat proceeded on its way to shore. We could not pursue them because in the first place we had no wind, in the second place the small boat went very fast, and the large one had stopped a considerable distance from us. They continued to pull away and finally disappeared in the bay from which they had come. We then became convinced that some misfortune had happened to our men, [12a] for it was the eighth day since the Fleet Master had left; during that period there was plenty of fine weather for returning, and we had sailed quite close to the place, and yet he did not appear. Since the boatswain had gone we had not been away from the place, the weather had been fair, and if a misfortune had not overtaken them they would have returned. The fact that the Americans did not dare to approach our ship leads us to believe that they have either killed or detained our men. We remained (p. 297) close to the place until evening, hoping that our boats would come out. Towards evening, however, we had to keep away from shore because of the danger.

At the fourth hour in the afternoon we came about and steered for shore where we observed a fire, also two boats which came out and, after keeping close to land, put back and disappeared. This is the last of boats and signals that we saw, except on the spot where we formerly observed fire we now had smoke.

Ninth hour in the afternoon. Because of the night we took a reef in the topsails. There were neither signals nor fires on shore. We hung out a lantern on the ensign staff so that, if, against all hope, our boats should come, they could find us.

This day we began again our reckoning. The bay into which the boats were sent is in latitude  $57^{\circ}$  50' N, longitude  $58^{\circ}$  54'.

[<u>12a</u>] See note on p. 311.

July 26, 1741

Latitude by observation  $58^{\circ}$  21' 5''; from Vaua, longitude  $57^{\circ}$  7', rhumb N80°42'E, distance 1,954 knots.

At the fourth hour in the afternoon we saw large quantities of grass, the kind that grows near the beach.

At noon we saw high, snow-covered mountains<sup>[13]</sup> on the land ending in the north, bearing N<sup>3</sup>/<sub>4</sub>E, 40 knots.

[<u>13</u>] Mt. Fairweather.

## July 27, 1741

Latitude by observation  $58^{\circ}$  37' 3''; from Vaua, longitude  $54^{\circ}$  11' 4'', rhumb N80°23'E, distance 1.862 knots.

At the first hour in the afternoon Captain Chirikov, Lieutenants Chikhachev and Vrange, Navigators Michael Plautin and Elagin came to the following decision, which they put in writing: Owing to the fact that there were no small boats by the help of which the shore could be examined and water brought aboard (of which there were only 45 casks left) it would be better to go straight to the Harbor of St. Peter and St. Paul, in Avacha Bay in eastern Kamchatka.

Ninth hour. Wind strong; cloudy, rainy. Ordered the crew to catch the rain water from the sails for drinking purposes, for even before this the men made use of it without being obliged to do so, and no harm came to them. Considering the distance we were from port the amount of water on hand was far too little, and therefore I commanded that it should be rationed out to the crew.

Latitude by observation 58° 54'; from Vaua, longitude 52° 57', rhumb N78°47'E, distance 1,815 knots.

{p. 298}

# July 29, 1741

Latitude 59° 05′ 6″; from Vaua, longitude 51° 38′ 4″, rhumb N77°52′E, distance 1,773 knots.

During the day we saw many shore ducks and gulls, which indicated that there is land not far from us to the north; but owing to the fog and the gloomy weather it could not be seen.

Latitude 58° 25'; from Vaua, longitude 47° 32', rhumb N78°19'E, distance 1,640 knots.

Saw one shore duck.

Latitude 58° 38′ 7″; from Vaua, longitude 45° 52′, rhumb N77°24′E, distance 1,587 knots.

During the day we saw many shore ducks and gulls, a little sea cabbage, water of greenish color—all of which go to show that land is not far from us to the north. The reason we did not see it was due either to the atmosphere or to the lowness of the shore.

LANDFALLS: KENALAND KODIAK

## August 1, 1741

Latitude by observation  $58^{\circ}$  46'; from Vaua, longitude  $45^{\circ}$  21', rhumb N76°58'E, distance 1,565 knots.

At the fifth hour sighted land in N by W, 30 knots; it ended NNW about 18 knots. A walrus dived near the ship.

At noon land ended<sup>[14]</sup> in WNW½W, 50 knots; northern ending N by E½E, about 30 knots; middle of it NNW½W, 20 knots. There were high, snow-covered mountains on the land. During the day flocks of shore ducks and gulls were seen on the wing.

[<u>14</u>]

Cape Elizabeth, the southwestern end of Kenai Peninsula.

# August 2, 1741

Latitude 58° 24'; from Vaua, longitude 45° 12', rhumb N77°47'E, distance 1,564 knots.

At noon the land in the west seemed to end in W, 65 knots, with high, snow-covered mountains.<sup>[15]</sup> Saw flying ducks and gulls.

[15]

Probably northern end of Afognak Island, with Mt. Douglas back of it on the mainland.

## August 3, 1741

Latitude by observation 57° 37'; from Vaua, longitude 44° 49', rhumb N79°29'E, distance 1,556 knots.

During the day many flocks of gulls flew over us, also red-billed ducks and another species with white bellies and white under wings. Sandpipers (*kuliki*) came on board, sea animals swam alongside of us.

{p. 299}

# August 4, 1741

Latitude 57° 10′; from Vaua, longitude 45° 07′, rhumb N80°34′E, distance 1,575 knots.

Saw many whales.

# August 5, 1741

 $Latitude~56^\circ~49'~4'';~from~Vaua,~longitude~43^\circ~41',~rhumb~N81^\circ05'E,~distance~1,525~knots.$ 

Numerous flocks of birds were in the air, the color of the water was not altogether like the sea, and therefore we concluded that land must be near, hidden by the fog.

# August 6, 1741

Latitude 56° 32′ 4″; from Vaua, longitude 44° 15′, rhumb N81°51′E, distance 1,542 knots.

Did not see land.

#### August 7, 1741

Latitude 56° 31′ 4″; from Vaua, longitude 44° 20′, rhumb N81°55′E, distance 1,533 knots.

#### August 8, 1741

Latitude 55° 57′ 7″; from Vaua, longitude 44° 32′, rhumb N83°13′E, distance 1,564 knots.

August 9, 1741

Latitude 55° 01′ 7″; from Vaua, longitude 44° 03′, rhumb N85°15′E, distance 1,554 knots.

August 10, 1741

Latitude by observation 54° 01'; from Vaua, longitude 42° 21', rhumb N87°20'E, distance 1,513 knots.

August 11, 1741

Latitude 53° 20'; from Vaua, longitude 41° 25', rhumb N88°58'E, distance 1,492 knots.

Saw many whales near the ship and in the distance.

August 12, 1741

Latitude 53° 08'; from Vaua, longitude 40° 52', rhumb from N89°25'E, distance 1,475 knots.

Saw many whales near the ship and in the distance.

August 13, 1741

Latitude 53° 16′; from Vaua, longitude 40° 23′, rhumb N89°06′E, distance 1,456 knots.

{p. 300}

WESTWARD COURSE

August 14, 1741

Latitude 52° 32′ 4″; from Vaua, longitude 39° 30′, rhumb S89°11′E, distance 1,436 knots.

August 15, 1741

Latitude 52° 24′; from Vaua, longitude 38° 37′, rhumb S88°49′E, distance 1,418 knots.

Saw one shore duck—the kind that lives on the rocks.

August 16, 1741

Latitude 52° 31′; from Vaua, longitude 38° 43′, rhumb S89°06′E, distance 1,408 knots.

Saw three shore gulls, which looked like sea terns, and one fur seal that dived near the ship.

August 17, 1741

Latitude 53° 10′; from Vaua, longitude 37° 56′, rhumb N89°17′E, distance 1,369 knots.

Saw one large shore duck.

August 18, 1741

Latitude by observation 52° 30′; from Vaua, longitude 37° 32′ 4″, rhumb S89°02′E, distance 1,363 knots.

## August 19, 1741

Latitude 52° 15′; from Vaua, longitude 36° 39′ 1″, rhumb S88°22′E, distance 1,337 knots.

August 20, 1741

Latitude 52° 01′; from Vaua, longitude 35° 43′, rhumb S87°43′E, distance 1,306 knots.

Saw one shore duck and one fur seal which dived near the ship.

August 21, 1741

Latitude 51° 35'; from Vaua, longitude 34° 50', rhumb S86°31'E, distance 1,284 knots. Saw two shore gulls.

August 22, 1741

Latitude 52° 16′, from Vaua, longitude 34° 42′, rhumb S88°20′E, distance 1,266 knots.

Saw one large shore gull and a large root of sea cabbage.

{p. 301}

August 23, 1741

Latitude 52° 15'; from Vaua, longitude 34° 23', rhumb S88°16'E, distance 1,254 knots. Saw a shore duck and floating grass.

August 24, 1741

Latitude 52° 23′ 6″; from Vaua, longitude 33° 42′, rhumb S89°21′E, distance 1,228 knots. Saw floating green grass—the kind that grows near shore.

August 25, 1741

Latitude 52° 0′; from Vaua, longitude 34° 20′, rhumb S87°35′E, distance 1,256 knots. Saw plenty of floating grass near the ship.

August 26, 1741

Latitude 51° 58′; from Vaua, longitude 34° 26′, rhumb S87°30′E, distance 1,260 knots.

August 27, 1741

Latitude 52° 03′; from Vaua, longitude 34° 33′ 2″, rhumb S87°45′E, distance 1,263 knots.

August 28, 1741

Latitude 51° 48′; from Vaua, longitude 34° 15′, rhumb S87°02′E, distance 1,256 knots.

Saw about ten white shore gulls.

August 29, 1741

Latitude 52° 05′ 9″; from Vaua, longitude 33° 55′, rhumb S87°50′E, distance 1,239 knots.

## August 30, 1741

Latitude by observation 52° 21′; from Vaua, longitude 33° 52′, rhumb S88°31′E, distance 1,233 knots.

Latitude 52° 36'; from Vaua, longitude 31° 18', rhumb S89°09'E, distance 1,138 knots.

An old, somewhat dried-up tree floated past us; we saw also one red-billed duck.

September 1, 1741

Latitude 52° 52′; from Vaua, longitude 26° 39′, rhumb E, distance 965.3 knots.

{p. 302}

September 2, 1741

Latitude 52° 47′ 5″; from Vaua, longitude 23° 44′, rhumb S——E, distance 860.3 knots.

September 3, 1741

Latitude 52° 21′ 5″; from Vaua, longitude 23° 18′, rhumb S87°53′E, distance 849 knots.

September 4, 1741

Latitude by observation 52° 23′; from Vaua, longitude 21° 10′, rhumb S88°19′E, distance 770 knots.

At the beginning of the seventh hour in the morning we sighted land ahead of us and a little to the left, but owing to the mist we could not observe it carefully. At noon the land<sup>[16]</sup> which we sighted at the seventh hour appears now NE by N, 40 knots, N by E½E, 30 knots; mountains (not very high) in NNW, 25 knots; high land, on which there are several high peaks, in NNW¾W, 25 knots; a large round, snow-covered volcano NW by N¾W; the land ends W by N¾W, distant about 50 knots. Sailed past a dead whale on which were many sea birds called fulmars.<sup>[17]</sup>

- [16] Islands of Four Mountains.
- [17] Procellaria glacialis glupischa Stejneger

September 5, 1741

Latitude by observation 51° 53'; from Vaua, longitude 19° 55', rhumb S85°22'E, distance 730.4 knots.

September 6, 1741

Latitude 51° 29′; from Vaua, longitude 18° 58′, rhumb S83°08′E, distance 702.5 knots.

September 7, 1741

Latitude 51° 23′; from Vaua, longitude 16° 29′, rhumb S81°34′E, distance 613.7 knots.

# September 8, 1741

Latitude 51° 36′; from Vaua, longitude 12° 20′, rhumb S80°21′E, distance 459.4 knots.

From six in the morning until noon we saw floating sea cabbage, also many shore ducks and gulls flying.

MEETING WITH NATIVES ON ADAK

# September 9, 1741

Latitude by observation 51° 40′; from Vaua, longitude 11° 28′ 5″, rhumb S79°39′E, distance 429 knots.

At the ninth hour in the evening paid out 75 fathoms of cable. Took soundings, 25 fathoms; bottom fine gray sand. Heard the breaking of {p. 303} the surf on the beach to the SW, but owing to the mist we could not see the land.

At the ninth hour in the morning the fog lifted a bit, and we saw the shore [18] about 200 fathoms away. High, snow-covered mountains and tall green grass were seen, but no trees. In places cliffs came down to the very sea, and close to the shore were many rocks above and below the water. We caught sight of two men walking through the grass across the hills from north to south. They were close to a high hill out of which ran a small stream. It was evident that they had caught sight of us and came a little nearer so as to have a good look at our ship. We called to them in Russian and in Kamchadal that they should come to us. At the end of the hour we heard people shouting to us from the shore in the direction SSW, but we could not see them and owing to the surf could not make out their words. We replied, through the speaking trumpet and without it, asking them to come out to us.

At the tenth hour in the morning seven small boats, one man in each, were seen rowing towards us. Each of these boats was about 15 feet long, 3 feet wide, the bow very sharp, the stern somewhat rounded and blunt, and the whole covered with hair seal and sea lion skins. The deck was roundish and, like the sides, was sewed with some kind of skins except one spot between the center and the stern, where there was a round hole in which the man sat. He was dressed in a kind of shirt which covered his head and his arms and was made from the intestines of a whale or some other animal. There was something outside the hole that resembled leather breeching and which tied around the man. Some of these breechings were not tied, and we could see that there were rocks in the boats. They have light double paddles, made of birch wood, with which they paddle on both sides; and, as far as we could make out, the men were quite fearless in the water. They were not deterred by any kind of waves or seas and went through the water at a rapid rate. When they came within 50 fathoms of the ship they began to shout, turning first to one side and then to the other, not in the manner as if they wished to speak but as the Yakuts and Tungus do in their incantations. From this act we concluded that the people before us were doing the same thing and were praying that no harm might come to them from us. Whether this is the true explanation of their behavior or not I cannot tell. After they had carried on like this about seven or eight minutes they began to converse with one another in the usual tone of voice. While they were doing this we looked pleasant, bowed to them, and waved our hands as an invitation for them to come nearer our ship; but they did not quite dare to do so. They made a gesture with their hands as if drawing a bow, which showed that they were afraid we might {p. 304) attack them. To the best of our ability we tried to convince them that they had nothing to fear from us. We pressed our hands to our hearts as a sign that we would receive them in a friendly manner. To convince them still more I threw them a Chinese cup as a mark of friendship. One of the

men picked it up and after examining it made a gesture as if to indicate that he had no use for it. He was about to throw it back to the ship when we bowed and motioned for him to keep it, but he threw it into the water. I ordered that two pieces of damask should be tied to a board and thrown into the water near the ship. They picked it up and after handling it for a little while threw it away. I then gave the order to bring up the different things we had to give as presents—small boxes, small bells, needles, Chinese tobacco, pipes—and, holding them up, I invited them to come near. During this time I had few men on deck but had them concealed below with their guns loaded in case of danger. In spite of our efforts we could not convince them of our good will if they came close to the ship. It was only after we made them understand that we were out of water and had nothing to drink and that we looked to them for help that one of them dared approach us. We gave him Chinese tobacco and a pipe which he took and placed on the deck of his boat. When the others saw this they, too, became bold and paddled up. We distributed among them boxes, bells, needles, all of which they received rather indifferently as if not knowing what to do with them. They did not even know that needles would sink and did not make any effort to keep them out of the water, for among the presents we gave them some of the needles fell into the water, and instead of saving them they merely watched them go down. Among them we noticed several who raised one hand to their mouth and with the other hand made a quick motion as if cutting something near the mouth. This gave us the idea that they wanted knives, because the Kamchadals and the other peoples of this region when they eat meat or anything of that kind cut it at the mouth. I ordered that a knife should be given them, and when they saw it they were overjoyed and seized it from one another and with great eagerness begged for more. We then invited as many of them as would to come aboard so that we might show them friendly attentions and persuade some of them to accompany us, as the instructions of the Captain Commander required. Not being able to understand one another, we not only failed to persuade them to go with us but even to coax one of them to come on board so that we might show them how friendly we really were. We gave them a small barrel in which to bring us water from the shore. They understood what we meant, but they would not take the barrel and showed us that they had bladders for that purpose. Three of them paddled towards the beach and returned with water. When they came alongside one of them held up a bladder and indicated that he wished to have a knife in {p. 305} payment. This was given him; but, instead of handing over the bladder, he passed it to the second man, who also demanded a knife. When he got it he passed the bladder to the third man, who equally insisted on a knife. This act, as well as some other things they did, proves that their conscience is not highly developed.

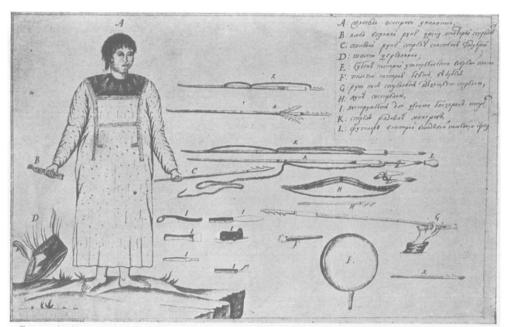


Fig. 14—An Aleut man from Unalaska. From same source as Fig. 12, lower. Explanation of kep: A, man of Unalaska; B, holds in his right hand a throwing stick; C, holds in his left hand a spear tipped with barbed bone; D, wooden hat; E, tambour used in dancing; F, tambour sticks; G, how the spear is thrown by means of the throwing stick; H, bow and arrow; I, instruments for making baidarkas and spears; K, different kinds of spears; L, sheath for the stone spears.

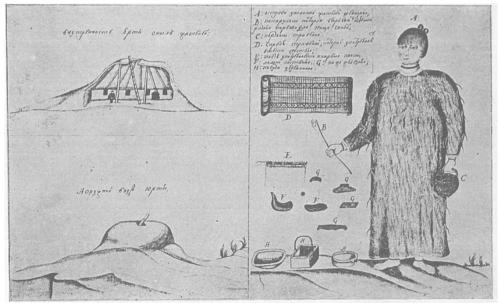


Fig. 15—Left: Inside and outside views of native hut, Unalaska. Right: An Aleut woman from Unalaska. From same source as Fig. 12, lower.

Explanation of key: A, native woman of Unalaska; B, an instrument for digging in the ground; C, grass basket; D, grass mat on which the natives sleep; E, belt used when they dance; F, spoons made out of bone; G, iron knives; H, wooden utensils.

These men seem to be of fair size and resemble the Tatars. They are pale and seemingly healthy. Almost all of them were beardless, whether naturally so or because they had plucked out the hair it is hard to tell; only two or three of them had anything like beards. They stuff roots into their noses which causes them to bleed. Some of these roots they were eating and gave us a few for the same purpose. In order to determine what these roots are we brought them along. In return for their gift we made them a present of sea biscuits. They brought us some kind of mineral wrapped in sea weeds. Aside from arrows, of which we secured four, there was nothing on board their boats. They wear on their heads a kind of hat made of thin birch boards, which are decorated with various colors and feathers. Some of these dippers (hats) had in the top small ivory statues. We secured one of these dippers by giving in trade a dull axe, which they received gladly. As a mark of friendship we offered them a copper kettle, which they kept for a little while and then handed back.

When they had been near the ship for a considerable time they returned to the shore. In the afternoon we were visited by fourteen of these boats, one man in each, among whom were a number who had been with us before noon. When they neared the ship they made the same kind of noise as before. Although they spent three or four hours alongside and we talked a great deal, yet we do not know anything they said, and we could not persuade one of them to come aboard. They would have remained near us even longer if I had not ordered that signs should be made to them to go ashore. I did this because the wind began to rise, making it possible for us to get out of the bay into which we had unintentionally entered. After much difficulty and the loss of an anchor we finally, with God's help, got out.

[18]

Adak Island.

WESTWARD AGAIN

# September 10, 1741

Latitude 51° 12′; from Vaua, longitude 11° 54′ 6″, rhumb S77°04′E, distance 451 knots.

At the sixth hour in the afternoon there was a very light offshore breeze, but we could see from the way the clouds were being driven eastward that beyond the mountains there was a west wind.

By the eighth hour the wind freshened a little. We began to heave in the cable and had already 35 fathoms aboard when all of a sudden a squall from the mountains struck us. The anchor began to drag. We hoisted the topsails and foresail. The tide was setting towards the north, {p. 306} forcing us on the land, which was about 300 fathoms to the east. Fearing that we might be driven ashore and dashed on the submerged rocks farther to the west we cut the cable (35 fathoms of which we had already heaved in) of the spare small bower anchor at the hawsehole, crowded on all sails and stood out to sea in a SE direction, and after great difficulty and great danger succeeded.

#### September 11, 1741

Latitude 50° 52'; from Vaua, longitude 11° 45' 8", rhumb S74°28'E, distance 451.8 knots.

## September 12, 1741

Latitude by observation 51° 12′; from Vaua, longitude 10° 52′ 3″, rhumb S75°59′E, distance 414 knots.

# September 13, 1741

Latitude 51° 01'; from Vaua, longitude 10° 05' 9", rhumb S73°18'E, distance 389.7 knots.

Saw a considerable quantity of floating weeds near the ship.

# September 14, 1741

Latitude 50° 31′; from Vaua, longitude 8° 19′ 0″, rhumb S65°22′E, distance 341.5 knots.

Saw a shore cormorant on the wing.

# September 13, 1741

Latitude 51° 01′; from Vaua, longitude 6° 27′ 9″, rhumb S64°53′E, distance 264 knots.

# September 16, 1741

Latitude 51° 54′; from Vaua, longitude 5° 26′ 5″, rhumb S73°30′E, distance 207.7 knots.

Captain Chirikov, Lieutenant Chikhachev, and the members of the crew are very ill, owing to the lack of water and the long and hard sea voyage. They are no longer able to work. One of the strongest, the sailmaker Michael Usachev, died of scurvy, and we lowered the body into the sea. All during the day we saw sea cabbage and floating grass, the kind that grows near the shore; the color of the water was green, unlike the color of sea water.

# September 17, 1741

Latitude 51° 30′; from Vaua, longitude 5° 17′ 9″, rhumb S66°56′E, distance 209.5 knots.

This day we saw the same kind of sea cabbage, grass, and water as the day before.

{p. 307}

# September 18, 1741

Latitude by observation 52° 33′; from Vaua, longitude 4° 44′ 8″, rhumb S83°20′E, distance 172.5 knots.

Saw the same kind of sea cabbage, grass, and green water.

## September 19, 1741

Latitude 52° 37′; from Vaua, longitude 4° 36′ 8″, rhumb S83°12′E, distance 167.5 knots.

#### September 20, 1741

Latitude 52° 36′; from Vaua, longitude 4° 17′, rhumb S83°46′E, distance 156.6 knots.

LANDFALL: AGATTU ISLAND

## September 21, 1741

Latitude 52° 35′; from Vaua, longitude 3° 29′ 5″, rhumb S81°51′E, distance 127 knots.

At the eighth hour we saw a small fish near the ship, took soundings, and got 60 fathoms. No land in sight, but for the sake of safety we put about.

At the tenth hour in the morning we saw land straight ahead of us, which did not look like Kamchatka. We came about on a right tack and went parallel to the shore on the east, distant about 4 knots. At noon the land was still in sight, extending from WSW, 8 knots, [19] to NW½W, 6 knots. Until 12:30 the southern half of the land seemed level, and the northern half mountainous; but the mountains were neither high nor snow-covered. A small island [20] loomed up in N by W½W, 10 knots. In a bay situated between the above-mentioned land in NW½W and NE by N high, snow-covered mountains were seen. [21]

- [19] This was the southeastern point of Agattu Island.
- One of the Semichi Islands.
- [21] The high land of Attu.

## September 22, 1741

Latitude 52° 07′; from Vaua, longitude 2° 34′ 3″, rhumb S63°54′E, distance 104.5 knots.

At the sixth hour in the afternoon the cape which at noon bore WSW, 8 knots, bears now NE by N<sup>3</sup>/<sub>4</sub>E, 12 knots, and the other cape, the western one, bears N by W, 6 knots; between them the shore is low and level; the low, snowless mountains, which at noon seemed to stretch from south to north, and the high, snow-covered mountains in the bay bear NW by W<sup>1</sup>/<sub>2</sub>W, 15 knots; and the land which we sighted yesterday in N by W is now N, distant about 15 knots.

Today we saw two otters asleep in the water.

{p. 308}

## September 23, 1741

Latitude  $51^{\circ}$  48'; from Vaua, longitude  $3^{\circ}$  10' 4", rhumb S54°52'E, distance 112.9 knots.

September 24, 1741

Latitude 51° 50′; from Vaua, longitude 1° 59′ 1″, rhumb S49°06′E, distance 96.2 knots.

September 25, 1741

Latitude 51° 27′; from Vaua, longitude 1° 03′ 1″ E, rhumb S31°10′E, distance 100.5 knots.

September 26, 1741

Latitude 52° 16′; from Vaua, longitude 0° 6′ 13″ W, [22] rhumb S5°45′W, distance 46.8 knots.

Assistant Constable Osip Kachikov died of scurvy and we lowered the body into the sea. Captain Chirikov, Lieutenants Chikhachev and Plautin, and six of the crew are very ill with scurvy; all the others are so weak from long sickness, hard work, and lack of water that they can barely come on deck and do their work. We have not more than seven barrels of water on board.

All the longitudes ought, of course, to be E, as the whole voyage lay to the eastward of Vaua. That their calculations from now on gave W longitudes (the E positions of September 27 and 28 were temporary setbacks because of head winds) made the officers of the *St. Paul* aware of the error in the ship's position: the total error in longitude amounted to 11° 39′ (see footnote 14, p. 322). The distances, rhumbs, and longitudes become intelligible when referred to the assumed position of Vaua, which was about in 170° 30′ E of Greenwich (and 52° 53′ N).

In his report (Chapter VIII, p. 322) Chirikov discusses this matter of error in longitude and its cause. He correctly ascribes it to lack of a known point at the farther end of his journey wherewith to check his observations. He also correctly infers that the currents are partially responsible; he made attempts to determine this element but was not able to. It is precisely in the adjustment to known positions through the identification of landfalls and in the allowance made for currents that lies the value of such modern reconstructions of Bering and Chirikov's tracks as is afforded by Pl. 1. It is interesting to compare this chart with the reproduction of the original chart of the navigators accompanying Sokolov's memoir in *Zapiski Hydrogr. Depart.*, Vol. 9, St. Petersburg, 1851 (copied on Lauridsen's "Vitus Bering," 1889, Map III.)—Edit. Note.

## September 27, 1741

Latitude 51° 44'; from Vaua, longitude 0° 38' 27" E, rhumb S18° 44'E, distance 72.9 knots.

Captain Chirikov, Lieutenants Chikhachev and Plautin, Professor of Astronomy Delisle de la Croyère, and twelve members of the crew are very sick with scurvy; and the others are weak and get about with great difficulty. We have only six small barrels of water, and the daily need is five cups per person. We no longer cook *kasha*.<sup>[23]</sup>

[<u>23</u>]

Buckwheat mush.

{p. 309}

WESTWARD ON THE LAST STRETCH

September 28, 1741

Latitude 51° 17′; from Vaua, longitude 0° 50′ 37″ E, rhumb S17°52′E, distance 101 knots.

September 29, 1741

Latitude 52° 11′; from Vaua, longitude 0° 21′ 53″ W, rhumb S17°18′W, distance 44 knots.

September 30, 1741

Latitude 51° 55'; from Vaua, longitude 1° 02' 53" W, rhumb S33°19'W, distance 69.4 knots.

At the ninth hour in the morning we had a heavy storm with squalls, hail, and snow. We furled the mainsail, lowered the main yards and fore yards, and hove to under the mizzen. The waves threw up on deck a small fish called stickleback (*khakhalcha*), which is not more than 2½ inches long.

#### October 1, 1741

Latitude 51° 28'; from Vaua, longitude 0° 32' 33" (?) W, rhumb S13°22'W, distance 87.4 knots.

Heavy sea running; rain, snow, and cold.

#### October 2, 1741

Latitude 51° 46′; from Vaua, longitude 2° 19′ 6″ W, rhumb S51°50′W, distance 108.4 knots.

#### October 3, 1741

Latitude 51° 58'; from Vaua, longitude 3° 48' W, rhumb S68°34'W, distance 150.5 knots.

#### October 4, 1741

Latitude by observation  $52^{\circ}$  56'; from Vaua, longitude  $5^{\circ}$  31' 4'' W rhumb N89°08'W, distance 199.9 knots.

At the second hour in the afternoon we had a heavy rain, and the crew had a chance to satisfy their thirst and to catch seven buckets of water in addition.

# October 5, 1741

Latitude 52° 33′; from Vaua, longitude 6° 48′ 4″ W, rhumb S85°23′W, distance 248.4 knots.

At the ninth hour in the morning topsail wind, heavy snow, and very cold. The men were so weak that they suffered much at their work.

## October 6, 1741

Latitude 52° 29'; from Vaua, longitude 6° 41' 7" W, rhumb S84°22'W, distance 244.5 knots.

{p. 310}

# October 7, 1741

Latitude 53° 12′; from Vaua, longitude 9° 32′ W, rhumb N86°54′W, distance 352 knots.

At the fifth hour in the afternoon Vasili Nizhegorodok of Yakutsk, the servant of Lieutenant Plautin, died of scurvy, and we lowered the body into the sea. At end of the tenth hour Lieutenant Chikhachev died of scurvy.

# October 8, 1741

Latitude 52° 37′; from Vaua, longitude 11° 04′ 1″ W, rhumb S85°07′W, distance 399.4 knots.

Navigator Vrange and Lieutenant Michael Plautin died of scurvy in the third hour of the afternoon. At the seventh hour in the morning we sighted land—high, snow-covered mountains. According to our opinion and according to the position of the land it must be the shore running north from Isopa to Vaua. [24] Owing, however, to the mist we could not see very distinctly.

At noon we were certain that the land in sight was Shipunski Cape bearing NNE¾E; Avacha, or Burning, Volcano bore NW by N¾W, Vilyuchensk Volcano W by N¾W; the land ended to the S and SW by W; Vaua could not be seen owing to the mist.

It was not the coast south of Vaua but north of it that was sighted, as was soon realized, as the first sentence of the next paragraph shows.

#### October 9, 1741

Latitude 52° 57'; from Vaua, longitude 11° 39' 4" W, rhumb N89°27'W, distance 422 knots.

At the sixth hour we sighted Vaua; but, owing to the head wind and the coming on of night, we could not enter the bay and therefore put out to sea. At noon the wind was very light, and the fog cleared a bit, and Vaua stood out, bearing according to compass W by N, distant about 10 knots.

RETURN TO PETROPAVLOVSK

#### October 10, 1741

At the fifth hour in the afternoon the wind from N increased a little, and we sailed WNW into the mouth of the bay.

At the eighth hour noticed a light on Vaua lighthouse.

At the ninth hour we safely passed Vaua and entered the mouth of Avacha Bay, where we anchored in seven fathoms.

At the seventh hour we fired five guns as a signal for small boats to come out.

At the ninth hour Ensign Levashev came out and told us that Captain Commander Bering on the *St. Peter* had not yet returned, that the galliot *Okhotsk*, in command of Assistant Navigator Andrei Sheganov, had {p. 311} come from Okhotsk bringing 1,500 poods of provisions, that Captain Spanberg with five ships had reached Bolsheretsk from Okhotsk on his way to Japan.

Professor of Astronomy Delisle de la Croyère died of scurvy at ten o'clock.

At noon Captain Chirikov was taken ashore in a very sick condition.

#### October 12, 1741

Brought the ship around into the Harbor of St. Peter and St. Paul for the winter and began to discharge cargo.

#### Note on the Loss of Chirikov's Men

The loss of Chirikov's men is the most dramatic incident of the voyage of the *St. Paul*. The question naturally arises, What was their fate? Has any account of this episode been handed down in the traditions of the Indian tribes of the region? This question was submitted to a number of authorities on the ethnology of the Pacific Coast. None of them had heard of any such tradition. Among previous investigators, Professor George Davidson, to judge by a footnote on p. 20 of his "The Tracks and Landfalls of Bering and Chirikof on the Northwest Coast of America," San Francisco, 1901, made an attempt in 1901 to ascertain the traditions of the Tlingits through the medium of two members of the Alaska Commercial Company. It is not known that any information was secured.

One of the ethnologists consulted, Lieutenant George T. Emmons, whose study of a similar first contact between a Pacific Coast tribe and white men (The Meeting between La Pérouse and the Tlingit, *Amer. Anthropologist*, Vol. 13, 1911, pp. 294-298), together with his

long labors among the Tlingits, makes him peculiarly well equipped to deal with this question, has likewise, during thirty years' investigation among the coast tribes, never been able to learn anything of the loss of Chirikov's men. However, in the communication that he kindly sends, he suggests that Chirikov's two boats may have been swamped in the strong tidal rips that occur at the mouths of such narrow fiord arms as Lisianski Strait, especially if they entered with the strength of a flood tide. That this might easily happen to small boats is evidenced by the fact that today even powerful steamers, as he states, enter Peril Strait, a similar passage somewhat farther south, only at slack water. The assumption that the boats were swamped and their occupants drowned would seem to be borne out by the fact that two native canoes put off from shore and approached the St. Paul. If the Russians had landed and if, in spite of Chirikov's admonitions to his men, there had been a fight, the natives, after this first experience of firearms, even if they had overpowered the landing parties, would certainly not have exposed themselves to the greater risk of facing the main body of the Russians. The fact that they approached the ship would rather prove their innocence. Also, the similarity of their call of "agai," as reported by Chirikov, to the Tlingit "agou," which means "come here," would seem to imply friendly intentions. In most later instances the first meetings of natives of this coast with Europeans, before the Russians commenced to appropriate their hunting grounds, says Lieutenant Emmons in conclusion, were friendly; indeed, the Tlingits were rather ready to trade.

The only suggestion of a tradition among the coast tribes that might shed light on the loss of Chirikov's men is contained in a recently published book, "The Story of Sitka, The Historic Outpost of the Northwest Coast, The Chief Factory of the Russian American Company," by C. L. Andrews, Seattle, 1922. The relevant passages (pp. 9-10) follow. The author assumes the locality of the tragedy to be Sitka Sound.

"Nearly two centuries have passed since the Russian seamen landed and no word has come from them. For more than seventy years the Russian Government sought for some sign of their fate.<sup>[A]</sup> Tales were told of a colony of Russians existing on the coast, but each upon investigation proved but a rumor.

"There is a dim tradition among the Sitkas of men being lured ashore in the long ago. They say that Chief Annahootz, the predecessor of the chief of that name who was a firm friend of the whites at Sitka in 1878, was the leading actor in the tragedy. Annahootz dressed himself in the skin of a bear and played along the beach. So skillfully did he simulate the sinuous motions of the animal that the Russians in the excitement of the chase plunged into the woods in pursuit and there the savage warriors killed them to a man, leaving none to tell the story. The disappearance of Chirikof's men has remained one of the many unsolved mysteries of the Northland, and their fate will never be known to a certainty."—EDIT. NOTE. [TNI]

[<u>A</u>]

"January 20th, 1820, a letter written by the Directory at St. Petersburg to Chief Manager Muravief at Sitka enclosing instructions previously given to Hagemeister, instructing him to find the descendants of Chirikof's lost men, urging that it must be done and expressing surprise that it had been neglected thus long. (Russian American [Company's] Archives, [State Department, Washington, D. C.,] Correspondence, Vol. 2, No. 108)."

# [<u>TN1</u>]

Transcriber's Note: the Errata of this work states, "Pallas says (*Neue Nordische Beyträge*, Vol. 1, 1781, p. 272) that on Heceta's expedition of 1775, in lat. 56° near the coast, a party of very white and blond natives in thirty canoes was met with, and he queries whether these might have been the descendants of Chirikov's men."

# **CHAPTER VIII**

# CHIRIKOV'S REPORT ON THE VOYAGE OF THE "ST. PAUL"

Captain Chirikov's report on the voyage of the *St. Paul*, together with a supplementary report in which he expresses his readiness to continue the explorations, with their respective enclosures, translated from the originals<sup>[1]</sup> in the Russian archives, reads as follows.

[1] Archives of the Ministry of Marine, Petrograd: Papers of Captain Commander Bering, No. 44.

# TO THE IMPERIAL ADMIRALTY COLLEGE, A REPORT

On May 4, 1741, Captain Commander Bering, I, Captain Chirikov, Lieutenant Chikhachev, Navigator Vrange, Fleet Lieutenants Sven Waxel and Plautin, Professor of Astronomy Louis Delisle de la Croyère, Fleet Master Sofron Khitrov, Acting Fleet Master Avraam Dementiev, and Navigators Andreyan Eselberg and Ivan Elagin met to hear the written instructions given to Captain Commander Bering by the Imperial Admiralty College, especially Articles 9, 10, and 17, and Article 6 of the general order of the ruling Senate, which was with the said instructions. After reading them we all agreed that, according to the instructions, to find the American coast we should sail at first, after leaving this harbor, SE by E by true compass and keep on this rhumb to the 46th parallel of north latitude unless we sooner found land, for, on the map of Professor Delisle de la Croyère, Juan de Gama Land was located on the 47th parallel of latitude and right on our course. We believed that it was a part of America because, on the general charts, land is indicated all the way from California to Juan de Gama Land, and this indication is also on the map of Professor Delisle de la Croyère.

Although Juan de Gama Land is represented as an island, consequently not a part of the American continent, yet we decided on the course we did because our instructions called for an examination of the islands lying on the way to America. It was agreed that in case land was not found in the latitude just mentioned we should sail steadily E by N (p. 313) until we met with success. If land was discovered either on the course SE by E or E by N, we determined to coast alongside of it from east to north or north to west, depending on its position, but not to follow it up if it stretched between south and east. In the latter case, we were to leave it and sail east until we sighted [other] land and when found to keep it in view likewise while going northerly, to the 65th parallel or at least as far as, God willing, time would permit. If we reached the 65th parallel in good season we planned to sail due west to the Chukchi country and determine the distance between America and Asia and when we had done that to steer for this port. If head winds should prevent us from keeping on the above-mentioned rhumb, we agreed to keep as close to it as possible until with God's help we discovered land and examined it in accordance with the instructions of the Captain Commander. In planning the voyage we had to keep in mind that we were to be back in this harbor towards the end of September. Although we discussed the suggestion of the Admiralty College, made before we left St. Petersburg, to go first to the Chukchi country and from there towards America (for the distance must be short), we did not act upon it because the season was too early and there was too much ice in the neighborhood of the Chukchi land, which is situated near latitude 65° N.

Therefore we concluded to follow the course first mentioned, and on May 29 we sailed out of the Harbor of St. Peter and St. Paul [Petropavlovsk] and anchored in the roadstead of Avacha Bay and there remained, on account of head winds, until June 4, when the wind died down and we put out to sea and kept the course agreed upon for Juan de Gama Land. By June 12 we had come as far as the 46th parallel without finding the said land, and it became quite evident that it did not exist, since we had sailed over the region where it was supposed to be. On June 13 we changed the course in order to find America and sailed E by N, or as near to it as the winds permitted. On June 20 because of the continuous fogs, which are common in this region, and the stormy winds (which obliged us to heave to under the mizzensail) the Captain Commander and I became separated. During this bad weather I searched for him as long a time as he allowed for such a purpose but without success. From this time on I did not again see his ship and was, therefore, compelled to continue the voyage alone on the course laid out.

On July 15 (having, from the mouth of Avacha Bay, where we had put up a lighthouse named Vaua, come east 61° 51′ of longitude, according to our reckoning, distance on the rhumb E by N6°57′E, 2,178 knots or Italian miles, or 3,793 Russian versts, counting 104½ versts to a degree—in returning we made 73° 30′ of longitude, distance on the rhumb E by N7°38′E, 2,589 knots, or 4,509 Russian versts—) we discovered land [Cape Addington] in latitude 55° 36′ north [noon position]. This land was without doubt the American coast, because, according to the map {p. 314} of the Nuremberg geographer Johann Baptist Homann and others, we were not far from parts of America that are well known. To illustrate this point more clearly we have joined (on the chart which is being sent to the Admiralty College) our discoveries with the American coast as it appears on the map of Homann and Professor Delisle de la Croyère, namely the northern part of California, the mouth of the Moozemleck River, <sup>[3]</sup> a portion of the interior of the eastern part of Hudson Strait. The longitude of Kamchatka, as given on the chart, is referred to Teneriffe Island and St. Petersburg as calculated by Professor Delisle de la Croyère.

When we stood near the land on the above-noted date we looked about for anchorage in order to make our observations as we were instructed. We approached within three versts of the shore and even nearer in some places, sounding as we went along, but found no good anchorage, for the depth was about 70 fathoms or more. The coast is irregular and mountainous; these mountains had a fine growth of timber and in places were covered with snow. In the journal and on the general chart may be seen the lay of the land, for we paralleled it. Not finding a good anchorage I sent the quartermaster Grigori Trubitsin with eight men in the longboat into a bay to ascertain whether it could be entered, the kind of anchorage, and the depth of the water. He did as he was told and returned in four hours and made a written report to the effect that he had been within 60 fathoms of the shore opposite the bay, where he found 40 fathoms of water and gravelly, sandy bottom. There was shelter from north and east winds, but no protection from west and south winds. It offered anchorage for only a small boat. The width of the bay from the cape to the shore is somewhere from 4 to 5 versts. In going by the cape we noticed on the rocks many sea lions. On the mountains were large trees of fir and pine. Human habitation we did not see. On July 16, at eight o'clock in the evening, we took the longboat aboard, because there was no good place to anchor; and, for more safety, we steered away from shore for the night. About five in the morning, the wind being fair, we came about and sailed north on the same rhumb on which we last saw land [Cape Ommaney] in the north the night before. At ten o'clock in the morning we came within a half verst of it. At the time it was quite foggy, and in order not to get too close we paralleled it, keeping between north and west. It was my intention to make a careful survey of a part of the American coast, but my plans were ruined by the misfortune of July 18. On that day we were in the 58th degree, and I noticed that the mountains had more snow on them than those we had passed. Evidently we were going into colder country, where it is more difficult to make observations than in warmer. With this idea in mind I ordered, my officers {p. 315} agreeing, the acting fleet master Avraam Dementies with ten armed men to take the yawl and examine the bay. It was then in the fourth hour. I followed them with the ship, with the purpose of anchoring when I was near the bay into which they entered. Much to our disappointment we found no place to anchor; everywhere the shore is broken up, and the mountains come right down to the water's edge; and, as is usual in such cases, the water is deep, which on sounding we found to be true, as may be seen in the officers' journals.

We approached within two versts of the bay, sounding as we went along, but got nowhere less than 65 fathoms. Almost everywhere the bottom was gravelly, and in many places rocks were seen above and below water. For these reasons we did not anchor but hove to and tacked in front of the bay, the bearings of which we took. Before he set out I handed Dementiev a copy of the instructions which had been given to us to display in public. He read it over several times. I gave him also the following order which was signed by me:

You are put in command of the longboat and ten armed men, one copper cannon and two rockets; and you are to go ashore and do the following things.

(1) When you come near enough to the shore, make a landing if possible; if not, come back to the ship and for our information fire two guns. (2) If with God's help you get ashore, look about for human beings; if you find them, be gentle with them and present them with a few small presents with which the ensign Choglokov will provide you, namely a copper and an iron kettle, two hundred beads, three packages of Chinese tobacco, one piece of nankeen, one piece of damask, five rattles [?], and a paper of needles. From me you will receive tenruble pieces which you may distribute among the inhabitants as you think best. Among other questions ask them, in case the Koriak interpreter who goes with you can enter into conversation with them (for it is not likely that any other language but his will be of any help), what kind of land this is and under what government they are; and ask some of them to come aboard our ship. (3) See whether there is a safe place for a ship to come in and anchor for a time, take soundings, and make a sketch map of the harbor, even if it is only rough. (4) Note the kind of trees and grasses on shore. (5) Examine the rocks and the soil to see whether they contain precious minerals; in order to help you a piece of silver ore is given you to take along and if you find something like it bring it aboard. (6) Ask the natives in what direction the land extends, whether it has any rivers that flow into the sea, and where they are; and obtain such other information as you can. (7) If the inhabitants should act in an unfriendly manner and make it unsafe to remain, return to the ship as quickly as you can; but do them no harm nor allow your men to do so. (8) Make every effort to carry out quickly the above instructions so that you may return to the ship the same day or at least not later than the next day. If thick weather should set in, making it impossible to see the ship, you had better not come out. If stormy weather should come on, delay your departure and, with that in view, take with you provisions enough to last your company a week. (9) As soon as you land signal to us with a rocket and when you embark let off another one. While ashore keep up a big fire, especially at night, if you think {p. 316} we are likely to see the flame, or the smoke in the day time. (10) When you are within a verst of the shore begin sounding, to ascertain the depth and the kind of bottom, (11) Fill with fresh water the two barrels which are being sent with you. In all things conduct yourself as a true and good servant of Her Imperial Majesty.

We had no signal of any kind from him. We saw them approach the shore, and that is all. Hoping that he would come out, we kept under sail for five days and as near the bay as we dared.

At first the weather was such that the longboat could have come without any trouble; later we had heavy rains, fog, and strong winds which carried us from the said bay a distance of about 30 knots. On July 23 we returned and went up quite close to the bay and there saw a fire which we thought was made by our men. During all the time that we had followed the coast we had seen no fire, no buildings, no boats, nor any other signs of human beings and therefore supposed that the country was uninhabited. When we observed the flame we fired a gun at intervals as a signal to the boat to come out; but no boat came, although the weather was fair for that purpose and we sailed quite close to the shore. As we fired the blaze on the beach grew bigger.

On July 24 we concluded that it was quite probable that the boat was damaged and could not come out. With this idea in mind all the officers consulted and decided (in writing) to send ashore the small boat with the carpenter, the calker, and the necessary tools to repair the longboat. Boatswain Sidor Savelev volunteered to accompany them, and the sailor Fadiev was asked to go and help row because he had expressed a desire to do so. These are the instructions (a copy of which is enclosed<sup>[4]</sup>) which

were given to the boatswain. On reaching shore and finding the boat in need of repairs he was to leave the carpenter and calker; and he, with Dementiev and three or four of the men, was to return to the ship without delay. When he departed the weather was very still; we followed him quite close to shore and saw him approach it. According to our time it was exactly six o'clock in the afternoon. The signals which had been agreed upon he failed to make and at the expected time did not return. The weather was fair. Next day, July 25, at one o'clock in the afternoon we sighted coming out of the bay into which we had sent our men two boats, one small and the other larger, and we concluded that they must be our boats returning. We went to meet them; as we drew near we noticed that they were not our boats, because their bows were sharp and the men did not row as we do but paddled. They did not come near enough for us to make out their faces; all we saw was that there were four men in one boat; one man stood at the stern and three paddled. One of them wore something red. We saw them stand up, motion with {p. 317} their hands, and heard them call twice, "Agai, Agai"; and then they turned about and paddled for the shore. I ordered white kerchiefs to be waved as an invitation for them to board our ship. This was done by a number of our men, but it did no good; the people in the boats paid no attention, proceeded shoreward, and entered the bay out of which they had come. We could not follow them because in the first place there was little wind and in the second place the small boat was fast and the larger one had not come very near us. We became convinced that some misfortune had happened to our men. [4a] Dementiev had been gone eight days, and during that time the weather was fair for returning and we stood close by. From the time that the boatswain left us we had hardly moved, and the weather was quiet. Surely something must have happened to them; otherwise they would have come. The action of the natives, their fear to come close to us, made us suspect that they had either killed our men or held them. We stood near the place the rest of the day; in the evening we kept offshore a bit but had a lantern at the stern so that in case our men came out they would see us.

The next morning at eleven we came about and coasted along the shore between north and west. By the end of July 26, we had come to latitude 58° 21′ N and longitude from Vaua, according to our reckoning as we went along, 54° 11′. [5] At this place and on July 27 we discussed whether we should still keep up the search. We had no small boat and therefore no means of sending a party ashore or bringing water and provisions on board. According to our reckoning in coming over we were nearly 2,000 knots from the Harbor of St. Peter and St. Paul, and we had no idea what kind of wind we should have. We had 45 casks of water, hardly enough for such a distance; we did not know whether they were full or partly empty (later it proved that we were seven short). Having taken all these circumstances into consideration, we—that is, I, Lieutenant Chikhachev, Navigator Vrange, Fleet Lieutenant Plautin, and Navigator Ivan Elagin—agreed not to continue on our course [not to follow the coast] but to start back at once for the Harbor of St. Peter and St. Paul. I enclose an accurate copy of our decision. [6] At the time we realized that it was too soon for going back and, had it not been for our misfortunes, we should not have done so. Altogether we saw about 400 versts of the [American] coast.

Having decided, we put about and sailed for this harbor. On the way we had contrary winds from northwest and southwest almost continuously. We unexpectedly ran into some land [Adak Island] which was on our course and nearly lost the ship and all on board. We saw whales, sea lions, walruses, porpoises, birds, many white-backed ducks, {p. 318} also another kind with a red crooked bill, and many different kinds of gulls. All along the coast the mountains are high, the shore steep, and the water deep.

The mountains along the shore which we first sighted were covered with growths of good-sized trees; some of the mountains had snow on them, increasing in quantity the farther north we went. From the place we turned back we could see in N<sup>3</sup>/<sub>4</sub>E very high snow-covered mountains [Mt. Fairweather], far higher than any in Kamchatka. On August 1, at five in the afternoon, we sighted land

in NW1/2W [SW end of Kenai Peninsula], about 30 knots distant, and towards the end of the day we took bearings of it. On this land there was a chain of snow-covered mountains, and we were of the opinion that this was a continuation of the land from which we had turned back a few days before. because in the interval we saw birds, gulls, ducks, also floating grass which grows along the shore. These we did not see on our outward voyage, when we were a considerable distance from land, except during two or three days when we ran into a little floating grass and observed one bird a day (not counting gray gulls and another kind of small bird that looks like the kestrel of the steppes, [7] which we always saw far out). On account of this we kept a little south of the regular course and the fair wind. Beginning with July 31 the color of the water was different from what it is far out at sea, but we saw no land on that day, probably because of the fog. On August 1 and 2 we caught sight of it and at the end of the day took its bearings. On August 4 and 5 we took soundings and got bottom between 43 and 90 fathoms. Many birds flew about, and the color of the water indicated that we were near land; but we did not see it. During the night of August 6 we came to a bank where the water was only 30 fathoms and the bottom sandy and rocky, and we were therefore obliged to come about and go on an easterly course. The land which we sighted on August 1 is marked on the chart alongside of the date, and our daily positions are also indicated there. The winds were contrary, and the fresh water was decreasing.

On August 1 I consulted with the officers and with their consent gave the order that the crew should have cooked kasha<sup>[8]</sup> once a day for two days and twice on the third day, and of drinking water no more than is necessary to quench the thirst. As to the officers, they were to have one cooked meal a day. When it rained the crew set buckets and other {p. 319} vessels to catch the water from the sails; and, although it was bitterish and tasted of tar, yet the men drank it gladly and said that it was good for the health and that the tar bitterness cured them of scurvy. In order that the men might not become too weak from lack of sufficient food I ordered that on those days when they had kasha just once they should be given (this did not apply to the officers and their servants) a cup of wine in addition to the usual allowance. As the head winds continued and the supply of water ran short without any hope of our getting more, the distance from the harbor being still considerable, I ordered that the crew should have kasha only every other day. The men took it in the right spirit, and on the days when they had no kasha they lived on biscuit and butter. On those days when additional food was allowed they had salt meat cooked in sea water. After September 14 the crew had cooked kasha but once a week, and on the other six days they lived on cold food. It was understood that if any one wished to use his allowance of drinking water for cooking his biscuit he might do so, but this would be the only warm food he would receive. These privations began to tell; many of the men came down with scurvy, and both officers and crew did their work under great difficulties. Some of the men were so feeble that they could not even come on deck. I began to fear that the worst might happen and therefore ordered that after September 14 the members of the crew should have daily two cups of wine and the petty officers one above the usual allowance.

About seven in the morning of September 4 we sighted land [Islands of Four Mountains], and at the end of the day we took the bearings of it. The reckoning on our returning voyage gave latitude 52° 23′ N, longitude from Vaua 32° 49′, distance on the rhumb E by S9°48′E, 1,186 knots, <sup>[9]</sup> or 2,065½ Russian versts. The land was full of mountains, the highest of which was covered with snow. At eight o'clock we came about to get away from the land and sailed on a course between S and W so that after we got by it we could continue on our regular course. On September 8 we had many indications of the nearness of land, namely birds and floating grass, and on that account between seven in the evening and seven in the morning we kept one or two points more to the south than usual, and after that we sailed on the regular course for a short time. At nine o'clock the fog set in and the signs of land were still plentiful, and I was again obliged to sail one point south of our regular course, or west

by true compass. At the end of the seventh hour in the evening the wind, by God's mercy, suddenly moderated. We took soundings and found bottom at 50 fathoms.

While we made ready to anchor the sea carried us into 30 fathoms and sandy bottom, and there we let go the small bower anchor and {p. 320} paid out a half cable. At the bow there was 28 fathoms and at the stern 24. We heard the breaking of the surf on the rocks, but the heavy fog hid everything from sight. Towards nine in the morning, when it cleared a bit, we saw land to the west [Adak Island], about 200 fathoms away. The high mountains on it were bare of trees but covered with grass. The beach was irregular, the eastern part seemed lower and about 300 fathoms away. Near the shore, on both sides, there were many rocks above and below the water, and we could see the surf breaking over them. To the north no land was seen.

As we examined the shore we caught sight of two men walking along the beach. We shouted to them in Russian and in the Kamchadal language to come aboard; a little later we heard human voices calling to us, but the breaking of the surf made so much noise that we could not make out what was said. Through the speaking trumpet and without it we again invited them to come. At ten o'clock seven men in seven small skin boats came near us and, after looking on for some time, went back to shore. In the afternoon (September 9) fourteen of these skin boats, one man in each, paddled up to our ship, and from them we secured one of the hats they wore (which was made of birch wood) and four arrows. They also gave us, wrapped up in seaweeds, some kind of mineral which I think is antimony (or stibnite), which I have sent to Bolsheretsk Post to be assayed by the assayer Gardebol; but up to this time I have not heard from him. They also gave us the roots of a grass with which they stuff their noses, and a few of these roots we brought with us for exhibition. As to how they came, their kind of boats, their dealings with us, and other such matters are written up in the journal.

At the eighth hour in the evening of September 10, the wind began to blow from the west, and, trusting to God's help, we attempted to get away from where we stood before it was too late. We started to heave in but while doing this drifted easterly to within 300 fathoms of the shore and were in danger of being blown on it. I feared also that there might be submerged rocks on the west. I, therefore, ordered to cut the cable (34 fathoms of which was still out) at the hawse hole, to put on all sail, and to go SE. This was done with God's help, but it was a narrow escape, for a strong wind blew off the mountains and from all directions.

The place where we were at anchor is in latitude 51° 40′ N, distant from Vaua, reckoning from our returning point on the rhumb E by S6°20′E, 852 knots, [10] or 1,484 Russian versts. After we cleared the land we proceeded to sail a little more westerly than our laid-out course, but the head winds greatly hindered us.

On September 21, at eight in the evening, we noticed a small fish close to the ship. We took soundings and got 60 fathoms. We let the ship drift {p. 321} and took more soundings and got the same depth with sandy bottom. There was no land in sight, probably because it was hidden by the darkness and fog; but we took no chances and stood out easterly for two hours and then hove to until three in the morning, when we proceeded on our course. At the end of the ninth hour in the morning, land [Agattu Island] was sighted on the rhumb W by N, but I knew that it was not yet Kamchatka. In the tenth hour we came about in order to clear it in the south, for the wind was favorable and we were keeping parallel with the shore between south and west. At the end of the day we took the bearings of the land, which was latitude 52° 35′ N, distant from Vaua 956 Russian versts, [11] reckoning from the returning point. The shore seemed broken up; here and there were mountains of no great size, but in the distance were high snow-covered mountains; but on the lower mountains and on the level there was no snow. At different times we noticed near the land four otters, the kind that live near Kamchatka, but which we had found nowhere else. We had the land in view until six in the morning

of September 22. I am of the opinion that the land which we sighted on September 4, 9, and 21 is one and the same body, and it is probably due to the fog that we did not always see it. We had enough evidence of it in the shape of shore birds, different kinds of animals that keep close to land, and floating grasses. As we sailed south these signs either decreased or disappeared altogether. On our outward voyage, when we kept much farther south than on the inward, we saw hardly any of the above indications, aside from sea animals and a small amount of fairly broken-up sea grass and that rarely. I am inclined to think that all the land which we saw is one body because from August 6, when it disappeared from view, until September 4, when we caught sight of it once more, there were signs that it was near. Another good bit of evidence to substantiate my theory is this: If the people we met with on September 9 were on an island it goes to show that the mainland is near, for how could they have come here otherwise? If it is not an island then it is the mainland itself. I cannot say for certain which it is

By the end of September all members of the crew were down with scurvy; many of them could not stand their watch, and those that came on deck did so because it was necessary and not because they had the strength. Between September 16 and the time when we returned to the harbor six men died. Their names, as well as those who were left on the American coast, are recorded in the register. [12] On the night of October 7, at ten o'clock. Lieutenant Chikhachev died; on the next day Navigator Vrange and Fleet Master Michael Plautin passed away. Chikhachev could not stand his watch for three weeks before he died, and Plautin (p. 322) for two weeks. I was so ill with scurvy and so weak that I expected death any moment. From September 21 to the time that we reached port I was not able to come on deck. The ship was navigated by Ivan Elagin, who, although very ill, yet would not give in and because of dire necessity remained on deck almost continuously. I gave him such help as I could, for, thanks to God, my mind did not leave me. I worked out the courses from the log book and told him what to do. When, according to our reckoning on the outward voyage, we should have sighted Kamchatka but failed to do so, I ordered him to steer west close to the parallel of this harbor. Elagin has good judgment, and, if it had not been for him and the strength which God gave him, some great misfortune would have happened to the ship. Because of his great merits, good judgment, soberness, as well as for numerous difficult services, I promoted him to the rank of fleet lieutenant, for he not only did the work of that office but ran the whole ship.

By the will of God we caught sight of Kamchatka at seven in the morning of October 8, and two days later, nine in the evening, we sailed into Avacha Bay and anchored. At the time we had but two barrels of water, which we had boiled out of sea water. At ten o'clock in the morning of October 10 Professor Delisle de la Croyère died. With God's help we entered the Harbor of the Holy Apostles Peter and Paul on October 12. At the time of this writing the Captain Commander has not yet arrived, and it is not known whether on account of some misfortune he has been obliged to winter somewhere. We had enough provisions on board both ships to last a half year in case of necessity.

Enclosed is a list of the crew (with their names) who are with the Captain Commander. [13] I am submitting to the Admiralty College the journal of our voyage and a Mercator chart. According to our reckoning the number of degrees of longitude between Kamchatka and America differs in going and coming, [14] owing to the fact that during all the time that we were at sea we reckoned from only one base, the meridian of Vaua, and had no other base or way to correct by. The outward voyage and the land discovered on it are marked on the chart in black ink; and the return voyage, with the land sighted and its extension, in red ink. During such a long voyage and period of time it is impossible even for the best navigators to escape errors altogether. If a more accurate map is desired, the professors of the Academy can make it from the reckonings going and coming or in some other way from the log, journal, and chart. To what extent the error in longitude is due to the currents I cannot tell. In going we tried twice to determine the current but failed. Along the American coast there was a

tidal current running up and down parallel  $\{p.323\}$  to the shore. In returning we had no small boat and could not make a study of the tide.

It took six weeks to go from Kamchatka to America; these weeks were in the months of June and July (by the middle of June we were in latitude 46° N), and yet it was as cold as our middle autumn. We had almost continuous fogs; only occasionally about the middle of the day did the sun show itself. During these six weeks we had only three really fair days. The same kind of weather prevailed along the American coast, for while we were there the weather was not fair. In August and September, when we returned, we had many more clear days with the usual strong autumn winds. In my opinion the best time to navigate these seas is August and half of September and not June and July.

The instructions of the Admiralty College require that this report be sent in care of an officer who took part in the expedition. Unfortunately this is not possible, as the officers are dead; and therefore I am sending it in care of the marine Semeon Splavshikov, who will follow the winter overland route. This route as far as Yakutsk is not very safe because of the unsubdued natives living between Kamchatka and the Kolyma Post, who sometimes kill, plunder, or detain Russian travelers. If I were not to send it, I should be blamed for delay. For fear that these papers may not reach their destination I intend, as soon as navigation to Okhotsk opens in the spring, to send to the Admiralty College exact copies of the report, journal, chart, list of the crew with their names, by a special messenger, the midshipman Yurlov. He will also take along the things we secured from the natives of the newly discovered land and hand them to the Admiralty College. I beg to add that in this journal the day of the month begins at noon as is customary in all naval journals.

To the Admiralty College from its humble servant.

Captain ALEXEI CHIRIKOV

# December 7, 1741

- The instructions of the Admiralty College to Bering are not given in the present work, but the orders of the Senate are. Article 6 will be found in Chapter IV, p. 30.
- On Homann's map (1712?) this river falls into the Gulf of California.
- [4] See below, p. 323.
- $[\underline{4a}]$  See note on p. 311.
- According to the journal (Chapter VII, p. <u>297</u>) the latitude is that of July 26 but the longitude that of July 27.
- [<u>6</u>] See below, p. <u>324</u>.

- According to Pallas, *pustolga* is the Russian name for the kestrel (*Falco tinnunculus*), which is common enough on the Russian steppes but does not occur in eastern Asia or in Alaska. The bird seen by Chirikov must therefore be another species of small hawk or falcon, possibly *Circus hudsonius*, or more likely *Falco columbarius*, the typical form of which has been recorded from the Prince William Sound region by Grinnell (*Univ. of California Publs. in Zool.*, Vol. 5, 1910, p. 387) while the dark form (*Falco c. suckleyi*) prevails between Sitka and northern California. (L. Stejneger.)
- [8] A buckwheat mush.
- These are the corrected longitude and distance. The journal for September 4 (see p. 302) gives: longitude, 21° 10′, distance 770 knots.
- This is the corrected distance. The journal for September 9 (p. 302) gives 429 knots.
- [11] Equivalent to 549 knots. This would be the corrected distance. The journal for September 21 (p. 307) gives 127 knots.
- [12] Not published in the present work.
- [13] Not published in the present work.
- Going, 61° 51′; coming, 73° 30′ (see Chirikov's report, above, p. <u>313</u>; also Chapter VII, footnote 22, p. <u>308</u>).

#### Enclosures

#### INSTRUCTIONS TO BOATSWAIN SIDOR SAVELEY

On the 19th of this month Acting Fleet Master and Navigator Dementiev went ashore and has not been heard of since, and it is possible some harm has come to him. We are now near the spot where he was sent, and I order you to go in the small boat to the place where he went. Take with you a carpenter and a calker and such tools as are needed for repairing the boat. When you come close to the shore, if you see no hostile natives or see Dementiev or some of his men, make a landing. If the boat is damaged and can be repaired, set the carpenter and some of Dementiev's men to work; but do you come back at once and bring with you Dementiev and as many of his men as are not needed to do the repair work. If the boat is beyond repairs bring aboard as many men as your boat will hold, and {p. 324} for the others another trip will be made. If you find his party and boat in good condition, signal that fact to us by making two fires—the smoke of which we could see in day time and the flames at night. If the boat can be repaired, build three fires; if it cannot be, make four some little distance apart. But

you are to come aboard with Dementiev and as many others as the boat will accommodate without overloading. Should you start back in the evening or at night, lay out the fires as best you can.

Captain CHIRIKOV

July 23, 1741

#### DECISION TO RETURN

On July 26, 1741, Captain Chirikov and the undersigned officers decided, owing to the loss of the two ship's boats with Dementiev and fourteen men, not to follow out the original plan but to start for Kamchatka that very day. There were no more small boats on board, which made it impossible to examine the shore or to take on flesh water. We had only 45 barrels of water, and this is a very small amount considering the long distance to Avacha, which is nearly 2,000 knots. We were not even sure that some of the water had not leaked out of the casks. We were equally in doubt as to the kind of winds we might have. Because of this shortage of water it was agreed not to examine the coast but to sail for Kamchatka so as not to suffer some great misfortune.

Captain ALEXEI CHIRIKOV Lieutenant IVAN CHIKHACHEV Lieutenant MICHAEL PLAUTIN Navigator IVAN ELAGIN

# TO THE ADMIRALTY COLLEGE, A [SUPPLEMENTARY] REPORT

Captain Commander Bering's instructions required us to examine the land which according to rumor lies opposite the Chukchi country, some distance to the east, also the last land we saw on our voyage, 956 versts from here [Agattu]. It is my humble duty as well as my great desire to secure full information about both of these lands. Of the company that was put under my command, that is to say the lieutenant, two navigators, constable, boatswain, and crew, some, by the will of God, have died, others were lost on the American coast (their names I have sent with my first report to the Admiralty College). At the present time I have only one man on board for navigating the ship, keeping the log, and mapping the coast, and that is the navigator Elagin. Although on the list of officers there is the name of the assistant navigator Yurlov (who was not taken along on the last expedition), yet he does not know his business. (It would seem that he was taken from a warehouse, where he acted as watchman, and put to study navigation, being then of an age when he could learn neither the theory nor the practice of it; and after a time, because of length of service, he was given the rank and pay of assistant navigator.) As to myself, I am quite unfit for sea duty. The scurvy is deep in my system, and this it is difficult to shake off because of the {p. 325} heavy atmosphere and especially because of the poor and insufficient food. Twice on the return voyage I nearly died of the disease, the last time it was October 26. Now, by God's mercy, I am just able to sit up; my feet are drawn up and full of spots, and the teeth are loose in the gums. The drugs on hand are so old that they are worthless. A similar state of ill health exists among the crew; some of them are not fit for sea service. From the enclosed lists [15] may be seen how many officers and men we still have, how many were left ashore, how many we should have according to the regulations of the Admiralty College, and how many we need. The ship's rigging is in bad condition, and I attach the report<sup>[16]</sup> made by the lower officers on that subject. We cannot replace it because we have no other rigging. Taking all these things into consideration—my illness, shortage in men, food, material—it is impossible to put to sea for the purpose of making a detailed investigation of the above-mentioned lands, namely the one we discovered and the one opposite the Chukchi country. I am going to ask help from Captain Spanberg (who is now at Bolsheretsk with five ships). If he himself cannot take part in the expedition, he may be willing to give us a navigator or an assistant navigator and provisions, a list of which I have made out and sent to him. If I should receive assistance, even if only enough to repair my rigging, and if I am not too ill I will do my duty and go to sea. If help should not come the best thing to do would be to take the men on board and go to Okhotsk or Yakutsk and wait there for orders. It would perhaps be better to go on to Yakutsk so as not to use up the provisions at Okhotsk, where they could be used later for the expedition.

Should it be the wish of her Imperial Majesty for us to explore the newly discovered land as well as that part which is supposed to lie opposite the Chukchi country and (according to the instructions to Captain Commander Bering) to bring the inhabitants under Her Imperial Majesty's subjection, it would be necessary to increase the number of men on the ship to the full complement as laid down by the Admiralty College. How many men and of what rank they should be is indicated on the enclosed list. [17] We need also new rigging, spare parts, and a number of other things. If I were at Yakutsk to hurry the material along it would reach here more quickly than by my waiting for it in these harbors. If I should receive no aid, I, with the assent of my officers, will do the best that we can for the interests of Her Imperial Majesty and will report to the Admiralty College.

According to the instructions of the Admiralty College we were required to bring to St. Petersburg a few inhabitants of the newly discovered land, or of land we might discover in the future. We could not {p. 326} persuade them to come, and to force them against their will without special instructions

was dangerous. Not having any of these people with me and not knowing their language I can say little about them. It is not likely that they will come on board willingly, and I do not suppose Her Imperial Majesty would have us use force. For that purpose a larger crew is necessary than we have had so far.

To the Admiralty College from its humble servant.

Captain ALEXEI CHIRIKOV

December 9, 1741

- [<u>15</u>] See p. <u>327</u>.
- [16] Not published here.
- [<u>17</u>] See p. <u>326</u>.

# **ENCLOSURES**

List of the Complement of Men on My Ship, According to the Regulation of the Admiralty College, the Number on Hand (Besides Those Who Are Unfit for Sea Service), the Number Needed, and Their Rank

Rank	Complement	Present	Needed
Captain	1	1	
Lieutenant	1		1
Navigator	1	1	
Assistant navigators	2		2
Surgeon	1		1
Assistant surgeon	1	1	
Surgeon's apprentices	2	1	1
Boatswain	1		1
Boatswain's mates	2	2	
Quartermasters	2	1	1
Purser	1	1	
Assistant constable	1		1
Cannoneers	6	4	2
Copyist	1	1	
Assistant storekeeper	1	1	
Sailors	12	8	4
Calkers	3		3
Sailmakers	3	2	1
Carpenters	3	3	
Coopers	3	2	1
Corporal	1		1
Soldiers	24	24	
Drummer	1	1	
Monk	1		1
Total	75	54	21

In addition we need a boatswain's mate in place of Evdokim Fedorov.

Captain ALEXEI CHIRIKOV

{p. 327}

LIST OF ADMIRALTY MEN, ARTILLERISTS, AND SIBERIANS OF VARIOUS RANKS WHO ARE REGISTERED IN THE HARBOR OF THE HOLY APOSTLES ST. PETER AND ST. PAUL. Some of these men are on hand and others absent

				Abs	sent				
Rank		Registered	(a) (b)		(c) (d)		Absent	Present	
Captain		1						1 2 1 1 1 1 1 1 1 2 2 1	
Ensigns		2						2	
Assistant surg	geon	1						1	
Surgeon's app	prentice	1						1	
Navigator		1						1	
Assistant navi	gator	1						1	
Assistant store	ekeeper	1						1	
Midshipman		1						1	
Clerk		1						1	
Copyist		1						1	
Boatswain's n	nates	2						2	
Registrars		2						2	
Cannoneer co	rporal	1						1	
Cannoneers	1st class	2						1 2 1 1 1 1 1 1 2 2 1	
	2nd class	1						1	
		1						1	
Quartermaste	er –	1						2 1 1 1 1 1 1 1 1 2 2 1 1 3 3 2 1 1 1 1	
Sailors	1st class	3						1 2 1 1 1 1 1 2 2 1 1 1 1 1 1 1 1 1 1 1	
Sanois	2nd class	3							
	Ziid Vidos							3	
Ranked as	Siberian carpenters	2						2	
sailors	•								
	Workman	1						1	
Assistant cor	poral	1							
Soldiers		2	1				1	1	
	Carnenters	1						1	
	Carpenters Turner	4							
	Blacksmiths	1						1	
		1						1	
A denimalter	Foreman Smiths	1							
Admiralty		2							
	Cooper	1							
	Assistant cooper and Siberian carpenter	1						l	

	Calkers	2						2
	Sailmakers	3						3
Secretaries		2						2
Siberian	Drummer	1						1
garrison	Soldiers	19			1		1	18
From Yakutsk regiment		8		1			1	7
Siberian carp	4			1		1	3	
Employees of	2				2	2		
Total		83	1	1	2	2	6	77

Captain CHIRIKOV

<sup>(</sup>a) Sent to St. Petersburg with a report.(b) Sent to buy deer.

<sup>(</sup>c) Guard the deer herds at Bolsheretsk.

<sup>(</sup>d) In Lower Kamchatka Post.

#### CHAPTER IX

#### THE END OF THE EXPEDITION

Bering's second expedition came officially to an end in 1749, although very little in the line of exploration and discovery was done after 1742. Counting from the time when Peter the Great signed the instructions for the first expedition, twenty-five years had been spent in the attempt to solve the mysteries of the North Pacific and the Arctic. Many of them were solved. It was proved that a northeast passage was impracticable; that Novaya Zemlya was not a peninsula; that the Asiatic coast extended much farther to the eastward than was supposed; that Terra de Ieso, Company Land, and Gama Land, as pictured by the cartographers, did not exist; that Japan was an island; and that the American coast ran in a northwesterly direction from Cape Blanco. In brief, it made clear all the points which were in doubt at the time of Peter's last visit to Paris.

Unfortunately, the one question, the important question, the *raison d'être* of these undertakings, whether Asia and America were united, was not answered, owing to the fact that the explorers along the Arctic coast were unable to go from the Kolyma to the Anadyr. The same questions were asked after the second expedition as at the end of the first expedition; and they continued to be asked until another Russian, Baron Ferdinand Wrangell, answered them during the winters of 1821 and 1823, when he walked along the Arctic shore from the Kolyma to Kolyuchin Island, a place that had been charted by Billings, of the Russian Navy, in 1791. So, after all, Russia did solve that problem, and to her belongs the credit.

It may be of some interest to the reader to know what became of the officers who survived the hard voyage. Chirikov passed the winter of 1741-1742 at Petropavlovsk, and in the spring he {p. 329} sailed on the *St. Paul* to the eastward in the hope of finding Bering and locating the American coast opposite East Cape. He failed in both of his objects largely because of the poor health of his men, the poor equipment, and the unseaworthiness of his vessel. He did, however, reach the islands of Attu and Atka, the first being a new discovery, the second probably a resighting of an island seen by Bering on September 25, 1741. During the summer of 1742 he sailed for Okhotsk, where he left the *St. Paul*, and from there he proceeded inland. He remained in Siberia as the head of the expedition until 1745, when he was asked to come to the capital and was promoted to the rank of captain commander; but he died in 1748 as a result of a disease contracted on the voyage. Waxel left Kamchatka in 1743 for Okhotsk, and from there he went to Yakutsk and Yeniseisk, where he found Chirikov. When the latter was called to St. Petersburg, Waxel assumed command until he was summoned home. There he was made captain of the first rank, and when he died his widow was granted a pension of 2,000 rubles.

Khitrov was made rear-admiral in 1753. Ovtsin in 1757 was in command of the *Poltava*, holding at the time the rank of *oberster Kriegskommisar*.

All others who took part in these expeditions were advanced one grade in rank, dating from July 15, 1744, and their wages were paid accordingly. The Senate requested the Admiralty College to reward them as it should seem best.

When Bering's death became known at Kamchatka his private property was sold at auction and the proceeds, about 1,000 rubles, were sent to his family. Whatever wages were due him at the time of

his death were also paid over to his wife and children. In addition the Senate voted him a reward of 5,000 rubles.

# NOTE TO ACCOMPANY THE CHART OF THE VOYAGE OF BERING AND CHIRIKOV FROM KAMCHATKA TO THE ALASKAN COAST AND RETURN, 1741<sup>[1]</sup>

ELLSWORTH P. BERTHOLF
Captain-Commandant U. S. Coast Guard (retired)

The tracks of both vessels, as laid down on the accompanying chart (<u>Pl. 1</u>), show the approximate noon positions throughout the voyage and indicate the several portions of the coast and the islands sighted or examined by the navigators.<sup>[2]</sup>

- The following material (translated by Professor F. A. Golder) was made use of in constructing the chart. In connection with the *St. Peter*: (a) Yushin's log book; (b) Khitrov's log book; (c) the report of Lieutenant Waxel, who succeeded to the command after Bering's death; and (d) the journal of the naturalist Steller (published in Vol. II of the present work). In connection with the *St. Paul*: (a) the log book, (b) the daily journal, and (c) the report of Captain Chirikov. [Captain Bertholf, shortly before his sudden death in November, 1921, was able to revise a proof of the chart. As it now stands it represents his final judgment.—EDIT. NOTE.]
- In the course of several tours of duty in Alaskan waters, as executive and commanding officer in the U. S. Revenue Cutter Service and the U. S. Coast Guard, the writer became familiar with the coast and islands of that territory, and this knowledge has been of great help to him in identifying the land sighted by Bering and Chirikov.

#### THE JOINT VOYAGE OF THE "ST. PETER" AND THE "ST. PAUL"

The brigs *St. Peter* and *St. Paul*, commanded respectively by Captain Commander Bering and Captain Chirikov, sailed out of Avacha Bay, Kamchatka, on June 4, 1741, and entered on their eventful voyage of discovery. Bering's instructions from the Admiralty College required that he should steer SE by E, true, until he reached latitude 46° in order to locate Juan de Gama Land, which, according to the map of the astronomer Louis Delisle de la Croyère, extended to the 47th parallel of north latitude. If no land was sighted on that course he was to steer E by N, true, until he came to the American continent. The wind being fair, the ships were able to make good the true course, SE by E, and found themselves on June 12 in latitude 46°. No land being {p. 331} sighted and no bottom being found at 100 fathoms, Bering, on the 13th, gave the order to change the course to E by N. The wind was now unfavorable, but the vessels continued in company until the 20th, when stormy weather overtook them and they became separated during the night. Although up to this time the vessels had exchanged signals almost daily and had frequently spoken to each other and compared positions, nevertheless the noon positions recorded in the log books of the two vessels do not always agree even

on those days when they both obtained observations of the sun. On June 10 both vessels took observations within sight of each other, but the *St. Peter's* log records the latitude as 47° 29′, while the *St. Paul's* log gives the latitude as 47° 45′. In plotting the noon position of the vessels while in company we have therefore averaged the positions recorded in the two log books.

On June 20 the wind was strong from the eastward with a heavy sea running, and both vessels were under short sail. The *St. Peter's* log for that day records that at 10 p.m. the *St. Paul* bore NW distant 2 miles, and that at 1 a.m. the latter was no longer within sight, in consequence of which the *St. Peter* hove to. The log of the *St. Paul* for June 20 records that at 3 a.m. the *St. Peter* was 10 miles distant, and at 5 a.m. she began to disappear from sight, whereupon the *St. Paul* hove to, and both vessels, being hove to on the port tack, drifted to the southward and westward. The following day the weather moderated, and in accordance with Bering's previous instructions each vessel began to search for the other in the direction in which the other was last seen. Bering believed the *St. Paul* to be northwest of him and began his search in that direction. Chirikov, however, reckoned the *St. Peter* to be north-northeast of him and endeavored to search in that direction, but as the wind was from that same quarter the *St. Paul* made little progress.

#### THE SEPARATE VOYAGE OF THE "ST. PETER"

Bering searched for the *St. Paul* until the 22nd and then resumed the voyage; but, after taking council with his officers, he {p. 332} decided to shape again his course to the southward as far as latitude 46° in order to make another attempt to locate the elusive Gama Land. Noon of the 25th found the ship in latitude 45° 16′, with clear weather and no land in sight. This finally convinced Bering that the map of Delisle de la Croyère was incorrect and that Juan de Gama Land did not exist, and consequently he changed the course to E by N, true. He had fair winds and made good progress, but no land being sighted by July 6 he began to keep more to the northward. On July 14, being fearful of the water supply, a council of the officers was called, and it was decided to steer more towards the north, in the hope of reaching some land where the empty water casks might be refilled.

#### DISCOVERY OF LAND

At noon July 16 (the end of the log book day<sup>[3]</sup>), the ship was in latitude 58° 17′ by observation. Thirty minutes later land was sighted, high mountains covered with snow, and at 1 P.M., July 17, a particularly high snow-covered mountain bore N by W. This was Mt. St. Elias, Bering's first glimpse of the American continent, at a distance of about 120 nautical miles. The longitude according to the reckoning was 151° 26′ W, but this was more than 9° in error, the correct approximate longitude of the *St. Peter* at noon July 16 having been 142° 10′ W. These early navigators were sailing unknown seas and had no means of knowing that during the greater part of their voyage a current set them constantly to the eastward. The errors in reckoning the ship's position were due in small part to crude methods and lack of instruments, and in a larger part to the unknown currents. In plotting the positions of Bering and Chirikov we have endeavored to make due allowance for these currents.

{p. 333}

In approaching land the vessel made slow progress against the light head winds prevailing, and on the 18th foggy weather obliged Bering to proceed with caution. No land was seen that day, although there were many indications that the shore was close aboard. At 8 P.M. on the 19th the fog lifted, and the *St. Peter* found herself in the bight to the eastward of Kayak Island, with the southern point of the island and its detached Pinnacle Rock in plain view bearing SW by W. During the night the ship was worked around the point, and on the morning of the 20th the *St. Peter* dropped her anchor on the west

side of Kayak Island about midway of its length. Bering named the island St. Elias, and the southern point Cape St. Elias. The two boats were put overboard, and men were sent ashore to fill the empty casks. Khitrov sounded out the passage between Kayak and Wingham Islands to find sheltered anchorage in case of need; he also landed and examined Wingham Island.

While the civil day begins at midnight and ends the following midnight, the astronomical day is reckoned from noon to noon. The log books of the *St. Peter* and the *St. Paul* were kept according to the astronomical date, and the log date of July 16 begins at noon July 15 and ends at noon July 16. The civil date coincides with the log date during the hours of the forenoon, but during the hours of the afternoon the log date is one day in advance of the civil date. The *St. Peter's* log book records that land was sighted July 17 at 12.30 P.M., or 30 minutes after that day began; the civil date was July 16, 12.30 P.M. (Russian calendar).

#### SKIRTING THE ALASKAN COAST

The next morning at daybreak, the wind being fair, Bering, taking into consideration the lateness of the season and the signs of scurvy among the crew, gave orders to weigh anchor and begin the return voyage. After leaving Kayak Island early in the morning of July 21, the *St. Peter* made Cape Hinchinbrook, opened out the passage into Prince William Sound, and then hauled to the southward along Montague Island. The officers took bearings of the Wooded Islands, and at noon of the 22nd the ship was just below Cape Cleare and about 25 miles distant. The weather being thick no land was seen on the 23rd, 24th, and 25th, although on the 24th the course was changed more to the westward in order to draw near to land. At 4 a.m. on July 26 they suddenly made high land bearing NE by N distant about 8 miles and got bottom at 35 fathoms. This was Black Point, the southern point of Sitkalidak Island. After sighting Black Point, the *St. Peter* stood about due south until noon, covering a {p. 334} distance of some 32 miles, and then hauled more to the westward until noon of the 27th. Frequent soundings were taken and the water shoaled to 35 fathoms. The weather being thick, no land was seen after leaving Black Point, but at noon of the 27th Bering decided that they were getting too near the land and hauled to the southward and eastward to work offshore until the weather cleared.

From noon of the 27th until noon of the 31st the *St. Peter* stood off shore in a general southeasterly direction. On the 31st the weather cleared, and shortly before noon the course was changed to the northward and westward in order to get in touch with the land. Towards evening of August 2, a heavy fog set in, and the vessel was again headed offshore as the water had shoaled to 30 fathoms. At 1 A.M. the fog temporarily cleared and disclosed land close aboard bearing SE by S. The log records that a sounding shoaled 20 fathoms, whereupon the ship was put about and anchored in 18 fathoms to await daylight. Steller records this incident in his diary as follows: "About one o'clock in the night it was discovered on heaving the lead that the boat was in 4 {p. 335} fathoms of water, but it was otherwise reported to the captain. Gradually the ship worked out of this into 18 and 20 fathoms, where anchor was dropped to wait for daylight."

This was Chirikov Island, and at daylight the bearings showed the ship was anchored about  $1\frac{1}{2}$  miles off the northern end. They named this island Tumannoi (foggy). Towards evening of the 3rd the anchor was raised, and the *St. Peter* stood to the northward and westward. At 3 P.M. of August 4 Mt. Chiginagak was sighted, and at 8 P.M. the officers made out the mainland from Cape Providence to Chignik Bay, with Sutwik Island in plain view. The vessel was now working to the southward; but the

wind had fallen to light variable airs, and she made little progress during the night. In the morning the wind freshened from the eastward; and at noon August 4, according to the bearings, the *St. Peter* was 5 miles to the eastward of Anowik Island of the Semidi group. The largest and most northerly island of the group must have been hidden by the fog, as both the log and Waxel's report state that only five islands were seen. Owing to the fog, unsteady winds, and numerous islands, Bering decided to work offshore {p. 336} and, after sighting the Semidi Islands, stood to the southward until August 10 when he concluded to work to the westward along the 53rd parallel of latitude. But he now experienced a succession of head winds and storms and made so little progress on the homeward voyage that on the 27th he again became troubled over the water supply and called a council of the officers. There were but 25 casks of fresh water remaining in the hold, and if the westerly winds continued for any length of time they could not hope to reach Avacha Bay before the water supply was exhausted. According to the reckoning land was about 240 miles<sup>[6]</sup> distant, and it was agreed "for safety's sake, to go nearer the land with a view to finding good anchorage where we might take on water enough to last until our return so that in case of head winds we should not suffer extremely."

<u>[4]</u>

It has been stated that Bering named the point Cape St. Hermogenes, but no mention of this is made in any of the ship's records or in Steller's diary.

Mr. George Davidson in his "The Tracks and Landfalls of Bering and Chirikof, on the Northwest Coast of America," San Francisco, 1901, concluded that the St. Peter, after leaving Black Point, passed through Douglas Channel between the Trinity Islands and the southern end of Kodiak Island. There is nothing in the original records to support that conclusion, while there is much evidence to the contrary. After sighting Black Point at 4 A.M., July 26, the St. Peter made 32 miles due south up to noon and was then some 25 miles to the eastward of Douglas Channel. From this point the vessel turned to the westward, and if she did indeed pass through this channel she must have done so between noon and 9 P.M. because at that hour the course was changed to WSW, true. From noon to 1 P.M. the St. Peter made SW by S, true; from 1 to 2 P.M., SW1/2W, true; from 2 to 3 P.M., W by S, true; and from 3 to 9 P.M., W1/2S, true, covering from noon until 9 P.M. a distance of 29 miles according to the log. All this time soundings were taken frequently, but no depth less than 35 fathoms is recorded. As the water in Douglas Channel shoals to 7 fathoms, it is clear the ship could not have reached the narrowest part of the channel by 9 P.M. From 9 P.M. to 11 P.M. the course was WSW, true; from 11 P.M. until daylight the course was generally SW, true; and at midnight they sounded in 40 fathoms. If the exact position of the St. Peter at noon on the 26th was such that the courses steered between noon and 9 P.M. carried her in the direction of Douglas Channel, then at 9 P.M. she must have been in the immediate vicinity of the eastern entrance to the channel, because the soundings show she had not passed through the channel up to 9 P.M. Being in that position at 9 P.M., the course steered after that hour would have put the ship ashore on the Trinity Islands.

By plotting on the modern chart the hourly runs of the St. Peter from 4 A.M., July 26, until noon of July 27, making due allowance for the tides and currents and noting at the proper intervals the soundings recorded in the log, it at once becomes apparent that the vessel passed to the southward of the Trinity Islands and at noon of the 27th was about 15 miles south of Tugidak Island. Mr. Davidson states that at night the vessel found herself in shoal water, tossed by heavy current rips. This would indeed have been the case had she passed through Douglas Channel with the SE storm prevailing, but there is no entry in the log indicating any unusual conditions. At 7 and 8 P.M. the log records depths of 35 and 40 fathoms, and at 9 P.M. is the following entry: "Sounded, but no bottom. We are in danger of running on sand banks and therefore cannot keep close to land, hence have kept off a few points." At that hour the course was changed to WSW, true; and at midnight, having found bottom at 40 fathoms, the vessel was hauled off to SW, true. Waxel makes no mention of unusually shoal water at this time, and Steller, who was an exceptionally keen observer and painstaking recorder of events, makes only the following comment in his diary covering the 26th and 27th: "These gentlemen (the navigators) thought it necessary always to hug the coast, instead of which it might have been better after sailing a hundred versts to try and go north one or two degrees. Their navigation and a small storm drove us during the night of July 27 on a bank 50 fathoms under water, that stretched out from the shore into the sea, but the land itself, to our great fortune, was so distant as not to be seen." {Transcriber's Note: The ERRATA in Vol. 2 states, "The quotation from Steller's journal is not literally coincident with the same passage in the present volume (p. 61) because it was taken from Dr. Golder's and not Dr. Stejneger's translation (see

above, p. x)."} Steller apparently seized every opportunity to criticize Bering and the navigators. On more than one occasion he recites that shoal water and other unusual events were kept from the knowledge of the Captain and suppressed from the log, and it is fair to assume that if the *St. Peter* had passed through Douglas Channel on the stormy night of the 27th, Steller would not have failed to note the unusual conditions and record them in his diary.

[<u>6</u>] "60 German miles."

#### LANDING ON THE SHUMAGIN ISLANDS

Accordingly, on August 27, the ship was headed to the northward; on the 29th, shortly after daylight, a group of islands came into view, and on the afternoon of the 30th the *St. Peter* anchored between Near Island and Nagai Island of the Shumagin group. The following morning the task of filling the empty water casks was begun, and Khitrov was sent ashore to examine the land in the vicinity of a fire which had been seen the night before.<sup>[7]</sup> Steller went ashore with the water party to pursue his studies, the results of which he has minutely recorded in his diary.

On September 1 the work of filling the water casks was completed, and the sick men were brought on board in the longboat; but the wind had freshened and kicked up a sea, and Khitrov, who had landed in the small boat and extended his explorations some distance along the shores of Nagai Island, was unable to return to the ship. Towards noon of the 2nd the weather moderated {p. 337} somewhat, and the longboat was sent ashore for Khitrov and his party, but, owing to the fog and squally weather, the party did not return until the forenoon of the 3rd. Khitrov reported finding the place where the fire had been and many signs of human beings but had seen no people.

Just before noon of the 3rd the *St. Peter* got under way, but the wind fell to light airs from the SW, and, being unable to work out to sea, Bering anchored off the north end of Bird Island on the evening of the 4th. The following morning they again attempted to get to sea; but the wind was baffling and the current against them, and in the afternoon of the 5th Bering again anchored close to Bird Island. Scarcely had the anchor been dropped when human voices were heard from the shore; soon two *baidarkas*, or skin boats, with one man in each, approached the *St. Peter*, and Bering and his ship's company had their first glimpse of the people who inhabited the land they had discovered. The longboat was lowered, and a party went ashore to distribute presents and interview the natives. The account of this incident, as given in the log and in Steller's diary, will be found very interesting.

On the afternoon of the 6th another attempt was made to get to sea; but it was unsuccessful, and the *St. Peter* was obliged to return to the anchorage off Bird Island. The following morning the *St. Peter* sailed around the northern end of the island, passed out to sea through Otter Strait between Bird and Chernabura Islands, and by noon was clear of the land, standing to the southward. This course was held until the 8th, when Bering again turned to the westward along the 53rd parallel. The wind still held from the westward and the progress towards Avacha was necessarily slow.

There were now ten of the ship's company down with the scurvy, and these men were sent ashore for rest and fresh air; but one of the sick seamen, Nikita Shumagin, died just after he was landed. He was buried on shore, and in his memory Bering named the island Shumagin. But the name has come down to us as applied to this entire group, and the particular island which Bering named Shumagin is now known as Nagai Island.

#### LANDFALL OF ADAK AND ATKA ISLANDS

On September 22 an observation of the sun gave their latitude as 50° 27′, and the vessel was headed more to the northward to work towards the 53rd parallel. On the 24th they got another sight of the sun at noon and found themselves in latitude 51° 30′. {p. 338} A few hours later, 3 p.m. of September 25, land was sighted; one point of land bore W by S, another point bore ENE, and a high snow-covered mountain, which they concluded was on the mainland, bore NW by W½W. They sounded and got no bottom, but nevertheless the ship was put about and pointed off shore. According to our adjustments for errors in reckoning and currents, the *St. Peter* was in longitude 175° 23′ W, and the snow-covered mountain was the 5,000-foot peak on Great Sitkin Island. The land seen to the westward was the south shore of Adak Island or one of the small islands close by, and to the eastward they saw the shores of Atka Island. No name was given in the log to the land sighted on the 25th.

#### BESET BY STORMS AND SCURVY

A series of westerly gales now set in which continued with varying violence, driving the ship to the eastward, until October 11. On September 30 a particularly violent gale broke upon the little craft and rendered her all but helpless for two days. Steller records that "We had never experienced the like of it before, and it is hard to even imagine it. We expected to be smashed to pieces any minute; we could neither stand, sit, nor lie down. No one stood his watch, and the storm drove the ship where it willed. Half of our crew were sick and feeble, and the other half were on their feet only because they had to be, but on account of the storm and the violent motion of boat were out of their heads."

On October 11 the weather moderated and a noon observation of the sun was obtained. The *St. Peter* was in latitude 48° 15′, longitude 168° 25′ W, having been driven some 350 miles south-east from the landfall of September 25. On October 12 they made fair progress to the westward, but another storm forced them to the northward until the 15th, when the wind again permitted working to the westward. The scurvy was now in full swing; 32 of the ship's company were ill, several had died, and deaths were occurring almost daily. Bering himself was affected and, although he had found some temporary relief in the antiscorbutic plants gathered by Steller on the Shumagin Islands, he gradually {p. 339} grew worse. On October 18 he was unable to leave his bed and from that date was carried on the sick list.

#### LANDFALLS OF KISKA AND BULDIR ISLANDS

On October 23 the course was changed more to the northward in order to regain the 53rd parallel; and at 8 A.M. on the 25th a high, rocky, and treeless island was sighted in the northwest which Waxel in his report states they named St. Markiana. This was Kiska Island, the approximate position of the *St. Peter* being latitude 51° 11′, longitude 178° 23′ E.

Passing to the northward and westward beyond Kiska Island the *St. Peter* encountered the heavy tide rips frequently met with in that vicinity, and at daylight on October 28 was close to Buldir Island. Steller records in his diary that "it was quite evident we were in a strait because the waves, even in

stormy weather, were not so high." Early in the morning of the 28th signs of land were observed; and, the weather being foggy, the vessel was put under short sail. Shortly after daylight the fog cleared and disclosed a small island directly in the path of the vessel not more than 3 miles distant. The log records that early in the morning one of the ship's company, Stephen Buldirev, died, and his body was lowered into the sea after land was sighted. Waxel states in his report that they named the island St. Stephen; the modern name is Buldir.

#### LANDING ON BERING ISLAND

The wind was now fair, and the *St. Peter* steered between W and WNW, true, until 10 A.M. the following morning, October 29, when another island was sighted which they named St. Abraham. This was the eastern of the Semichi Islands. The *St. Peter* passed to the northward of these islands and the island of Attu, and on the morning of November 4 the eastern island of the Commander group was sighted. At first it was believed the land was Kamchatka, but after rounding the southern point they realized their error. [TN2] By this time conditions on board were pitiful. Twelve of the crew had already died, and of the remaining 65 Waxel reports {p. 340} that there were only eight who, with great pain, could help themselves, and only three of these were able to be on deck. Bering called into consultation such of the officers and men as were able to drag themselves into the cabin; and, being convinced they would not be able to handle the ship in the event of a storm, it was decided immediately to seek an anchorage where they might winter on shore and rid themselves of the dreadful disease that had gripped the ship's company.

The St. Peter was therefore worked over to Bering Island, and on November 6 a small anchor was dropped in 12 fathoms of water. The cable parted, and another small anchor was let go; but this cable parted also, and by the time the heavy anchor could be got overboard to hold the ship the fresh easterly breeze had carried her into  $4\frac{1}{2}$  fathoms, close to the shore. The longboat was lowered, and the task of getting the sick men ashore was begun; but with the very few men who were able to move about this was not completed until the 15th, and meanwhile the scurvy had claimed seven more victims.

A narrow section of sandy beach was discovered near the camp, and it was decided to haul the *St. Peter* ashore at this place, where they might secure her against the winter storms. It was found, however, that there was no sufficient strength left in the crew even to raise the anchor, and the ship remained where they left her until November 28, when a heavy gale drove her ashore and wrecked her on the very beach where they had planned to lay her up.

Bering was very ill when he was carried ashore on November 8 and realized that he could not last many days; but he retained his mind and power of speech and continued to direct affairs to the end. At 2 o'clock in the morning of December 8, 1741, he passed away, and his comrades reverently interred his remains on the island that bears his name and marked the spot with a cross.

With the fresh water and fresh meat which they were able to procure on shore the health of the men rapidly improved, and by Christmas most of them were on their feet again. As they  $\{p, 341\}$  regained their strength Waxel, who had succeeded to the command, sent out exploring parties, which reported that they were on an island and that the Kamchatka coast was not far distant.

[<u>TN2</u>]

Transcriber's Note: The Errata in Vol. 2 states, "interpretation of track of *St. Peter* on approaching Bering Island from the east should be modified according to Fig. 15 and footnote 300a of the present volume."

#### RETURN TO PETROPAVLOVSK

In the spring they began to break up the *St. Peter* to build a small craft to carry them to the mainland. On August 10 the boat was launched, and preparations were made to leave the island. This boat was 36 feet long, with a beam of 12 feet and a depth of 5¼ feet, sloop-rigged with a bowsprit. They named her the *St. Peter* and in this small craft Waxel loaded his 45 men together with food, water, and baggage, and set sail from Bering Island on August 13. On the 15th the hooker began to leak badly; but the carpenter managed to patch up the hole, and they kept on. On August 27 they sailed into the harbor of Petropavlovsk. Of the 77 officers and men who left on the *St. Peter* fourteen months before only 45 returned, and these had suffered shipwreck and untold hardships; but their misfortunes did not end with their safe return, for they soon learned that they had been given up as lost and that the personal property they had left behind had been appropriated by the inhabitants of Avacha! Truly the lot of those early explorers was not altogether a happy one.

#### THE SEPARATE VOYAGE OF THE "ST. PAUL"

When the weather moderated on the morning of June 21, Chirikov reckoned that the *St. Peter* was NNE from him and began his search in that direction; but the wind was ahead, and little progress could be made. On the 23rd he gave up the search and resumed the E by N course agreed upon. On July 1, no land having been sighted, Chirikov steered more to the northward. Both vessels had been favored with fair winds since they parted company; but, as Bering had stood south to the 45th parallel before resuming the easterly course, the *St. Paul* was considerably in advance of the *St. Peter*, and Chirikov's noon position on July 1 was within 30 miles of Bering's noon position on July 8.

{p. 342}

#### DISCOVERY OF LAND

On July 14 large numbers of shore ducks and gulls indicated that land was not far distant, and at daybreak on the 15th the land to the northward of Dixon's Entrance was sighted. At 3 A.M. Capes Addington and Bartolome were in plain sight; but, the wind being very light, it was not until noon that the St. Paul could be worked in under the shores of Cape Addington. In the afternoon of the 16th a boat was sent to examine the bay between the two capes; but, finding the anchorage unprotected from the west and south winds, Chirikov stood offshore when the breeze freshened at sundown. At daylight the course was changed to the northward, and the St. Paul passed outside the Hazy Islands, which were sighted at nine o'clock in the forenoon. An hour later the highland of Cape Ommaney loomed up through the mist, and at noon, July 16, the St. Paul was under the hills of Puffin Point. Chirikov now paralleled the coast until 9 P.M. of the 17th, keeping from three to four miles from the shore, and then hauled offshore until 11 P.M. when he hove to until daylight. From noon until 8 P.M. of the 17th the vessel logged a distance of 36 knots; adding to this a favorable current of about one knot per hour would place the St. Paul at 8 P.M. abreast that part of the coast where the land falls away to form the southern shores of Sitka Sound, and the log records that at 8 P.M. the "coast seemed to end in N3/4E, distant 8 knots, and in its place appeared low land with sea cliffs, with the high mountains receding in the background." An hour later the St. Paul's course was changed to WNW1/4W, true, for two hours. At 11 P.M. she was hove to, and at daylight the course parallel to the coast was resumed. All this time the current was setting to the northward along the coast so that the St. Paul passed Sitka Sound in the night and was well north of Cape Edgecumbe at daylight. Indeed the log records at 9 A.M. on the 17th a cape to the SE, which could be no other than Cape Edgecumbe. At the same time another point of land (Cape Cross) loomed up about NNW; Chirikov's observation on the 17th gave the noon latitude as 57° 39'; the bearings at noon as given in the log and the courses and distances (p. 343) run since the

previous noon, augmented by allowance for current, all coincide in fixing the position of the *St. Paul* at noon, July 17, as abreast Cape Edward, and about ten miles offshore. At 3:30 o'clock in the afternoon of July 18 the longboat was lowered and Fleet Master Dementiev with ten armed men was sent to examine the shore. Comprehensive instructions were given him, which are fully set forth in Chirikov's report, and Dementiev was to signal with a rocket as soon as he landed.

#### LOSS OF TWO LANDING PARTIES

In his report Chirikov states "we had no signal of any kind from him. We saw them approach the shore, and that is all." For five days the *St. Paul* kept as near the bay as possible, waiting for the boat to return. At first the weather was such that the longboat could have come off without trouble, but later they had strong winds that at times carried the ship a distance of 30 miles. On July 23 the *St. Paul* returned and upon approaching the bay saw a fire which they thought had been made by Dementiev, because all the time they had followed the coast they had seen no fire, buildings, boats, nor any other signs of human beings and supposed the coast was uninhabited. Upon noting the fire a gun was fired at intervals as a signal, and the *St. Paul* was sailed close to the shore. As the gun was fired the fire on shore appeared to grow brighter, but there was no sign of the boat. On July 24 Chirikov concluded the longboat had been damaged and was unable to come off, and it was decided to send the small boat ashore with tools for repairing the longboat. Accordingly, boatswain Savelev was sent in the small boat with a carpenter, a calker, and a seaman.

Chirikov reports that when Savelev departed "the weather was very still; we followed him quite close to the shore and saw him approach it. According to our time it was exactly six o'clock in the afternoon. The signals which had been agreed upon he failed to make and at the expected time did not return." We can well imagine the anxiety with which Chirikov and his ship's {p. 344} company watched and waited that night and the following day, for their last boat had gone and this left them no means of reaching the shore; but at one o'clock in the afternoon (July 25) two boats were seen coming out of the bay which the St. Paul's boats had entered. One of the boats was larger than the other, and at first it was thought the ship's boats were returning; but they soon saw their error, for the small boat approached rapidly and the four men in it used paddles instead of oars. This boat stopped at some distance from the ship; the four occupants stood up and shouted twice "Agai, Agai," waved their hands, and turned back to the larger boat, which had stopped at a still further distance from the St. Paul. White kerchiefs were waved, and every effort was made to induce the boats to come closer, but to no avail; and the two boats rapidly returned to the bay from which they had come. The actions of the natives and their fear to come close to the ship convinced Chirikov that his men had either been killed or held captive, and the ship's company began to realize the full extent of the disaster that had overtaken them. They had lost 15 of their shipmates and their only two boats; they could not follow the native boats in the St. Paul and were helpless to avenge or release their comrades, since they had no means of reaching the shore. The remainder of the afternoon the St. Paul kept close to the mouth of the bay but at sundown headed offshore for the night and in the morning coasted along the shore to the northward. At noon of the 26th, being in latitude 58° 21', Chirikov called a council of the officers, and it was decided that as the remaining water supply was barely sufficient for the return voyage and they had no boats with which to obtain a fresh supply or even to examine the shore, it was the part of wisdom to sail at once for Kamchatka.

#### IDENTIFICATION OF PLACE WHERE CHIRIKOV'S MEN WERE LOST

At this point it is of interest to discuss the location of the bay where the *St. Paul* lost her two boats and 15 of her crew, as there appears to have been some doubt on this point. The position of {p. 345} the *St. Paul* at noon on July 17, checked by her observed latitude, the bearings of the land given in the

log, and the traverse table from the previous noon, was latitude 57° 39′, longitude 136° 34′ W, about 10 miles SW by W from Cape Edward. Three hours and a half later (3:30 p.m., July 18) the longboat was sent ashore, and in that time the *St. Paul* had made good 8 miles N, true, which placed her about 5 miles WSW, true, from the entrance to Lisianski Strait. On the 24th when the small boat was sent ashore the weather was clear, and Chirikov took a noon observation close to the mouth of the bay and found the latitude to be 57° 50′. This is the correct latitude of Lisianski Strait. On other occasions where it has been possible to check Chirikov's observed latitude with the definitely known position of the ship, his noon sights have proved to be very good, and there is no reason to doubt the general accuracy of his observation on this occasion. Mr. Davidson states<sup>[8]</sup> that Chirikov designated the place as "a great bay in latitude 57° 15′." Chirikov in his report simply refers to a bay with nothing to indicate particularly whether it was large or small. The log book which was kept by Chirikov records the latitude as 57° 50′ and gives the impression that the bay was considered small. The entry in the log for July 18 recites that "At 3:30 stood for the land as near as we dared and sent ashore in the boat the Fleet Master Dementiev and ten armed men. . . . He carried a written order which, among other things, told him to make *for the opening, which seemed to us a bay, and take its hearings*."

Another entry on the same day recites that "According to the reckoning at 4.30 in the afternoon, taking also into consideration the position of the bay into which Dementiev was sent, we set down the position of the said bay as 57° 23′ N, longitude from Vaua 59° 36′... By correction the latitude is 57° 50′, longitude 58° 54′. The true latitude we got by observation on the 24th."

Chirikov's observed latitude, the traverse table, the bearings taken during the several days the *St. Paul* remained in the vicinity, and the references in the log all point with certainty to {p. 346} Lisianski Strait as the place where the boats of the *St. Paul* met with disaster.

<u>[8]</u>

P. 19 of work cited in footnote 5, p. 334.

#### BEGINNING OF HOMEWARD VOYAGE

In accordance with the decision of the council the homeward voyage was begun. At noon of the 26th Mt. Fairweather was sighted at a distance of 40 miles, and on the morning of July 27 they made out Ocean Cape where the land falls away to form Yakutat Bay. On August 1 the Kenai Peninsula came into view, and Chirikov hauled to the southward. At noon Cape Elizabeth was 50 miles distant. At noon of August 2, although the St. Paul was keeping well offshore, the northern end of Afognak Island was sighted with Mt. Douglas in the distance, and on the 3rd they caught a glimpse of the high land in the vicinity of Cape Chiniak. Chirikov now worked to the southward and westward until the parallel of 53° was reached on the 12th, when he again hauled to the westward; but a spell of contrary winds and bad weather set in, and between that date and the 30th the St. Paul advanced but 100 miles to the westward. On August 31 the wind was fair, and good progress was made until September 4, when Umnak Island and the Islands of Four Mountains were sighted. At noon the St. Paul was about 25 miles to the southward of the islands, the weather was clear, and as the land seemed to extend to the southward and westward Chirikov stood in that direction for two days before continuing west. On September 8 there were many indications that the ship was again approaching land, and on the 9th they found themselves on soundings. At sundown it was calm with a dense fog; a cast of the lead showing only 30 fathoms of water, Chirikov wisely brought his ship to anchor. During the night they could hear the surf breaking on the beach, and the lifting of the fog the following morning revealed a rocky shore scarcely a quarter of a mile away. The St. Paul had anchored in one of the small bights on the south shore of Adak Island, probably the easternmost one. During the night the tide was running to the westward, and but for Chirikov's prudence the night before the *St. Paul* would have drifted upon the rocks in the fog.

{p. 347}

#### LANDFALLS IN THE ALEUTIAN ISLANDS

Soon after the fog cleared two men were seen on the beach, and in a short time seven *baidarkas*, each carrying one man, approached the ship. Gifts were distributed by Chirikov, but the natives could not be persuaded to come on board. In the afternoon (September 10) 14 of these skin boats came out to the ship; but none of the natives would come on board, and Chirikov had no boats in which to send a party ashore. The log for September 9 has an interesting account of this meeting. Late in the afternoon of September 10 the wind freshened, heavy squalls came down the hills, the *St. Paul* began to drag towards the rocks which lined the shore, and Chirikov was obliged to cut the cable and put hastily to sea. For the next four days, until September 14, Chirikov steered to the southward of west to keep clear of the land, but on the latter date, being in latitude 50° 31' with no signs of land, the course was changed to the northward of west so as to work up to the 53rd parallel. This course took the *St. Paul* within 20 miles of Kiska Island on the 16th, but the weather was overcast and no land was seen.

In the latter part of August, Chirikov found it necessary to put the crew on short allowance of both food and water, and he reports that the crew had cooked *kasha* (a buckwheat mush) but once a week and on the other six days lived on cold food, with an allowance of water just sufficient to quench the thirst. These privations soon sapped the vitality of the men, and on September 16 the log records the death of one man from scurvy and the fact that many of the men were very ill, Chirikov among the number

At sundown of September 21 a cast of the lead indicated 60 fathoms, and Chirikov, with his customary prudence, gave orders to shorten sail and heave to for the night. In the morning land was sighted, and at noon the *St. Paul* was close under the eastern shores of Agattu Island. The atmosphere was clear, and they made out the Semichi Islands and the peaks of Attu in the distance. By this time all but one of the officers and most of the crew were down with scurvy, and only a few were able to drag themselves on deck to work the ship. Chirikov himself was so {p. 348} ill that after September 21 he never left the cabin until he was carried ashore when they made port. The only officer not confined to his bed was Ivan Elagin, who although affected by the scurvy would not give up and kept the deck almost continuously. Chirikov, lying in his bed, worked out the sights and the reckoning and directed Elagin what courses to steer; when according to their reckoning they had run up their longitude and no land was sighted Chirikov gave directions to keep to the westward close to the 53rd parallel. On October 7 Lieutenant Chikhachev died, and the next day both Lieutenant Plautin and Navigator Vrange passed away.

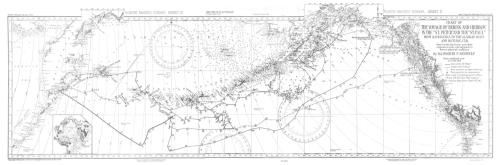
#### RETURN TO PETROPAVLOVSK

On October 8 they were gladdened by the sight of land, at noon they recognized the familiar outlines of Cape Shipunski, and two days later the *St. Paul* anchored in Avacha Bay. Professor de la Croyère died just as the anchor was dropped. Chirikov was very low, but he was immediately taken ashore, where he rallied sufficiently to write his report and resume direction of affairs. He never fully regained his health. Thus ended the eventful voyage of the *St. Paul*. Of her 76 officers and men who sailed from Avacha Harbor June 4 but 54 returned, and all of these were suffering from the scurvy.

The voyages of Bering and Chirikov are events of great importance. These two navigators crossed the Pacific and discovered the northwestern coast of the American continent at a tremendous cost and in the face of untold difficulties; and a seaman reads the details of their struggle with increasing

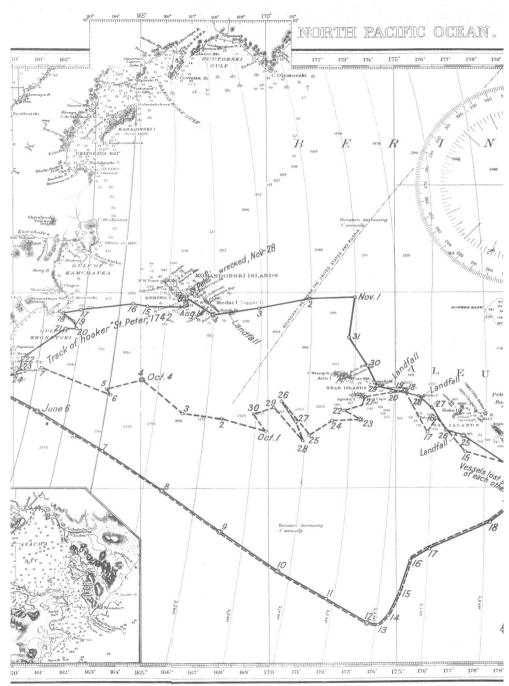
pect and admiration for the men who achieved so great an object with tools so inadequate for pose.	the

## Pl. 1—Chart of the Voyage of Bering and Chirikov in the "St. Peter" and the "St. Paul" from Kamchatka to the Alaskan Coast and Return, 1741

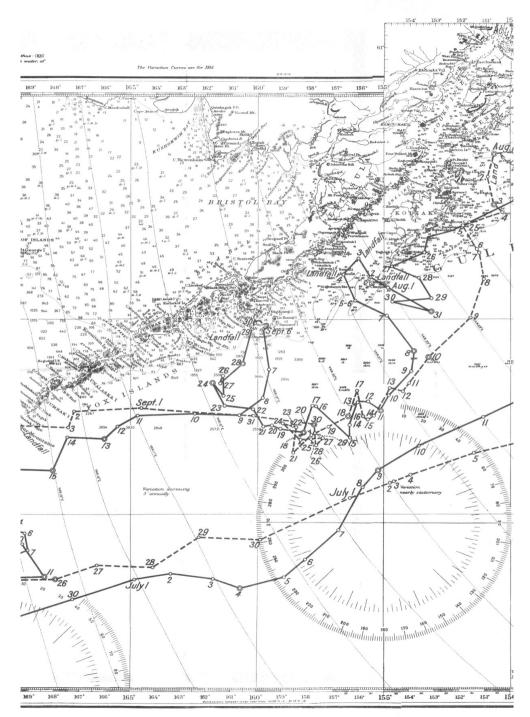


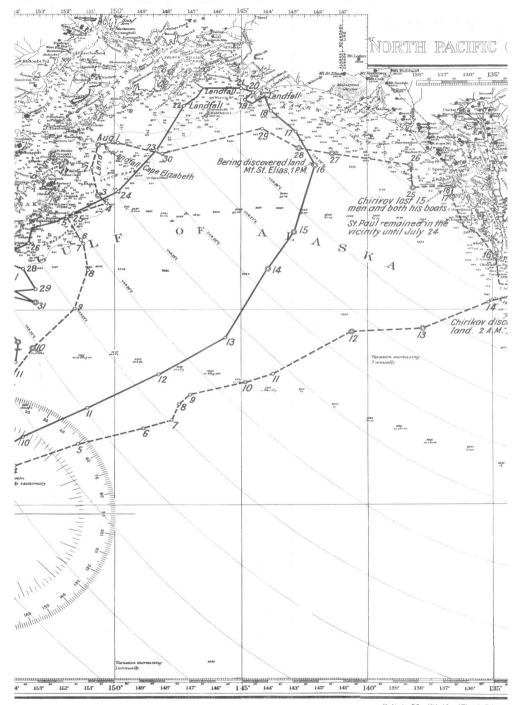
Transcriber's note: This shows the full chart (98 cm long). Following are close-ups of individual sections of the chart.

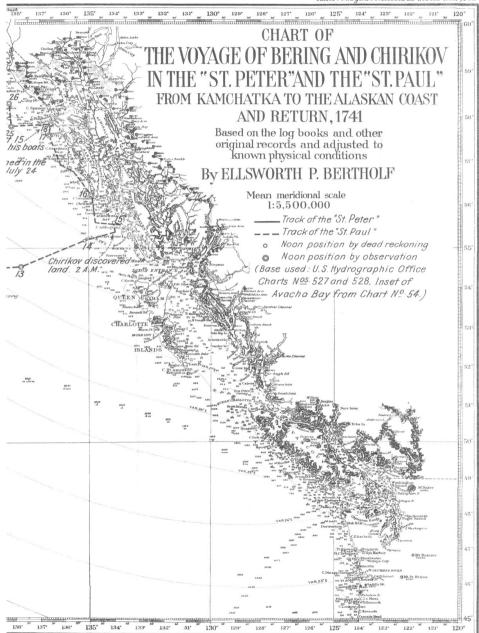
Copyright 1922, by the American Geographical Society of New York



176°	177°	178°	179°	180°	179°	178°	177*	176°	175°	174°	173°	172°	171°	170°	169°	168°	167°	166°
\ \ \ \ \ \ \ \ \ \ \ \ \ \ \ \ \ \ \	···········	Minnel			713		71		70	59 59 5656	43 43 52	40 47 41 55	35 30 90 M S	41 26 36	25 21 24 4 26	18 11 21 21 21 21 21 21 21 21 21 21 21 21	19 20 00 19 19 19 19 19 19 19 19 19 19 19 19 19	C.Me
	Milling 320	330	1/11/	111	1830 12	36 1/11	William Strain	77 90.M. 58 73	68 56	60 55 76	57 95.44 48 47 57 95.46-4	53 8 55 56 60	40 90.M.S 50	25	28 24 27 30# 5	26 22 4 9 <sup>7,5</sup> 22 38 16	18 16 20 19 25 22	16 17 21 17 23
2041	7068		N	(	$\vec{r}$	13	11111111	70 88 1111	1	977 58 3	E 65	57 47 £	45 4	M.5 33	38 36 4.5 38	25 35 35 ?	25 21 25 31 25 31 37	24
0,000 20 26			2000	2084	2059	2059	1994	00 00 00		445 150 \$	71 65 73 70 68 69 65 62	62 52 61 60 60 56 5	49 49 49 60 #3 36 62 55 44 59 72783 2	42 39 34 36 39 37.5.58 39 M	34 36 8 5 7 7 7 33 11 42	36 40 9-3 3 43 40 41	34 39 36 47 16 39 3 40 38 40	32 32 84
0.22 260 250 250						11/1	11/1/1/	0 20	1887 1825	1787	314 71 16 78 16 78 16 78 16 74 81 174 81 18 72 96	9 69 69 8 76 69 8	7 English 7 63 5.4 5.47 64 72 64	22 37 PRIB 57 59 31 Dalnbi Pt 36 56 3	StGeorge	NDS 44 46 55 I 54 46	48 41 4 0 87.5 41 4 52 52 57 63 87.5 55	32
19	Anny 20	210	/245, [, ]	/ / 20pd //	11/083/	I I I I	058 18 1111	19	98		156	7 1625 1020 1496	924 (26	62 72 62 2 1626	92 97 92 97 341 77 125 1036 141 7	56 85 62 79 72 6 77	49 75 67 77 83 75	66 68
		ahadaa		mun andy	11/11/11/11/11/11/11/11/11/11/11/11/11/	minihit.	2086		136	111	1901	1819	1664	1554	1187 E 1035 9	74 62 843 944 367 81 1132 756	70 65 73 65 66 5 75 7:	2 - 55 cg 7
	BOWE	RS BANK	913 12 310 597 244 1226 708 45 897	636	2106		,300	21	.7	Company of the last of the las	193	2	1053	135 1025	91 82	122 442 12 538 1048 1263 Cara	225 Page 320 230 Page 320 Pa	171 21 24 70 74 202 74 203 74
all L			1718					201	13	s I	1948 L A	N 1429	1130	5"	58 Bo	200		N. S.
A L	ndfall	I.	Petre	842	2050 A	N	Vano Gree	TO LEAR	C41766	12577	1029	928 0 369				CARCAR.	2 2267	OX
160	Kiska L	ND S	Bank 200, at I	80 29 63) 56 39 108 12 8 (ZD)	oleano Tun							248 283 (330	6/	Ø5	Anni Monda	8	14	/3
Landf	26	5		1358 1358 1358		13		HOE A	24 OF 23	25 S II	ANUT	719 19	18	7 16				W8 16.5
	ν	essels of eac	10	24	9				4002	366 22 2 2892		27 00	:t.1/	2 3	1	18. C		1
			2/8	20		23	20	19	/k	717	NAR IS C	28° 16 30	29	35		\		
17					22		23		W#.II.E				13	/2	10	0/1 0/26	\	°
16				23	22		VAR.10°E			24	THE SECTION	330 340	1111	29	11/4		30 July	
WR7'E		VAR 6°E	/	/   3			26			27	1	28				//		800
			12	25			26		Щиннит									. \
176°	177°	178°	179°	180°	179°	178°	177°	176°	175°	174°	173°	172*	171°	170°	169°	168°	167°	166°







#### **BIBLIOGRAPHICAL NOTE**

#### Manuscript Sources

Golder's "Guide to Materials for American History in Russian Archives" (*Carnegie Instn. Publ. No. 239*, Washington, D. C., 1917) lists all the unpublished documents on this subject that are to be found in Petrograd and Moscow.

In the Archives of the Ministry of Marine at Petrograd there are classified under the heading "Captain Commander Bering" 111 bundles of documents, some of which contain between 2,000 and 3,000 pages. In addition there are many other papers in the archives relating to this subject catalogued under different heads, such as "Admiralty College," "Count Apraksin," and various other names. These are by no means all the documents. The Hydrographic Section of the Ministry of Marine, the Academy of Sciences, the Archives of the State, the Ministry of War, and most of the other archives, both at Petrograd and Moscow, have manuscript material in this field.

This vast amount of material is, however, out of proportion to its importance. Many of the 111 bundles associated with the name of Bering have nothing whatever to do with him, his work, or his period, but deal nearly altogether with purely Siberian affairs of a much later time. In the remaining bundles which do concern the Bering expeditions, much of the material contained is worthless because of duplication. Each undertaking went through the hands of several administrative bodies and bureaus, all of which made copies and comments; by the time a decision was reached a large number of papers had accumulated that were merely repetitions of the same subject. To give concrete illustrations: The trouble between Spanberg and one of his lieutenants fills many bundles of documents—the same charge (a very petty one) being repeated again and again. The petition of {p. 350} Bering's family, after his death, that the pay due him should be handed over to them makes two or more bundles of affidavits, copies of certificates, comments of various bureaus, etc. The good and the worthless material is all tied up together.

In the archives of the Ministry of Marine at Paris there is a collection of valuable papers as yet unpublished. These are letters, copies of journals, charts, reports of conversation, newspaper clippings, and other such material collected by the members of the Delisle family—all of which throw interesting side lights on the period and the men. The papers which are of special importance for this study are those gathered by Joseph Nicolas Delisle during his twenty-one years' (1726-1747) residence at the Russian capital as an officer of the Academy. Those of his papers which have recently come to light in the Bibliothèque Nationale have been discussed by Isnard.

The principal materials for the present work are the original log books and other naval papers of the navigators. They have all been preserved except the journal of the *St. Peter*, which was lost at the time of the wreck of the ship. The documents dealing with Bering's second expedition have never been published, not even in Russia, and have been used only once before—by Sokolov for his study. But even Sokolov was ignorant of the existence of some of the material. On his return from Petrograd in 1917 the author prided himself on having examined all the documents, but it seems that he was mistaken. His attention has recently been called to a reference by Eugen Büchner ("Die Abbildungen der Nordischen Seekuh," St. Petersburg, 1891, p. 1) to "eine handsschriftliche Beschreibung der zweiten Bering'schen Expedition . . . die den Schiffs-Capitain Swen Waxell . . . zum Verfasser hat," which is deposited in the Emperor's private library in Tsarskoe Selo. Whether this is merely a copy of

the document here published or something different it is difficult to say. It cannot be greatly different since the same man wrote both; however, that is an open question for the time being.

{p. 351}

When the officers returned to Kamchatka they had several copies made of their papers and forwarded them to the Admiralty College. These copies occasionally differ from one another, as might be expected, because of the copyists; but it is possible to check up the errors. Many of the expressions then used are now archaic and can be found only in old Russian and Dutch dictionaries.

#### Published Sources

For the first two decades of the eighteenth century the printed material is found in the "Pamyatniki Sibirskoi Istorii." The "Polnoe Sobranie Zakonov Rossiiskoi Imperii" contains the instructions to the officers in Siberia and the navigators. Bering's report to the Empress on his first voyage is printed without comment in Zapiski Voenno-Topograficheskago Depo. Berkh in his "Pervoe Morskoe Puteshestvie Rossiyan" edited the log book of the first voyage which was kept by the midshipman, Peter Chaplin. Vakhtin in "Russkiye Truzheniki Morya" printed additional documents on this voyage. Gvozdev's report and other material bearing on the sighting of the American coast in 1732 may be found in Zapiski Hydrograficheskago Departamenta. Steller's "Reise von Kamtschatka nach Amerika" is the only original document of importance dealing with the second sea voyage which has up to this time appeared in print.

Müller, Gmelin, and Krasheninnikov were members of Bering's second expedition though they did not go to sea with him. Their writings may be classed partly as original and partly as contemporary documents, depending altogether on the topics which they discuss. About the middle of the nineteenth century a friendly controversy arose between Karl Ernst von Baer, a German scholar residing at St. Petersburg, and Lieutenant Sokolov of the Russian Navy. In 1848 and 1849 Baer wrote a series of newspaper articles on Peter the Great's contribution to the advancement of geographical knowledge. These papers were translated into Russian and published in the Proceedings (Zapiski) of the Geographical Society in 1849 and 1850. As soon as they appeared {p. 352} Sokolov replied to them, heading his papers "Bering and Chirikov." His contention was that Chirikov did not receive all the credit he merited for the part he took in the Bering expeditions. Baer took notice of the attack and defended his position in the St. Petersburger Zeitung (Nos. 114, 115, 116). The controversy had this good in it: it stimulated a study of the original documents, and the results of these researches appeared in the Zapiski Hydrograficheskago Departamenta and brought out many points unknown before. In 1872 Baer, then eighty years of age, completed his monograph and summarized the points of the controversy in an admirable way. Towards the end of the nineteenth century Lauridsen, a Dane, took up the cudgels in behalf of Bering.

#### SECONDARY MATERIALS

Mezhov's "Bibliographia Sibirica" is the best published work on the subject but is neither complete nor wholly reliable. A hitherto unpublished card bibliography of Alaska which has been prepared by Judge James Wickersham of Juneau is much better than Mezhov's for Alaska.

The secondary material is not altogether satisfactory. It is almost two hundred years since Bering received his commission to undertake his first voyage, and during that long period only six men have been sufficiently interested in the subject to give it careful consideration, either in whole or in part. These men are Müller, Coxe, Sokolov, Baer, Bancroft, and Lauridsen. One of these is a Russian, and

the two Germans were in the service of Russia at the time of their writing. The most important book in this field is, after all, the third volume of Müller's "Sammlung Russischer Geschichte," published in 1758. Soon after its appearance this work was translated into Russian, English, and French. Although since that time much paper and ink have been used up in telling this story, yet very little that is new has been added to our knowledge of the subject. Both Russian and non-Russian scholars have preferred to follow Müller's version than to consult the originals. Müller's work, although very valuable, should not be used as a source, but along with the sources. Müller was too {p. 353} much a part of the period to see it in its true proportions. His judgment of the men of his time is not critical; he usually rates their deeds at a higher value than they deserve. His lenient attitude may be partly explained by the fact that many of the men of whom he was writing, or their friends, were yet alive, and it was wise not to say anything which might offend.

"Peter's des Grossen Verdienste um die Erweiterung der geographischen Kenntnisse," the monograph by Karl Ernst von Baer referred to above, gives an excellent summary of the Bering voyages. It is scholarly, readable, and fair in its judgments. Lauridsen's "Vitus Bering" has brought to light many interesting facts. Bancroft's "History of Alaska" is of much value and may be used with profit in connection with the sources. Dall's "Critical Review of Bering's First Expedition" is the first really critical discussion in English of the first expedition. There are many helpful papers in the *Morskoi Sbornik*. Fischer's "Sibirische Geschichte," Slovtsov's "Istoricheskoe Obozryenie Sibiri," and Pallas' "Neue Nordische Beiträge" have much important material. The journals of Cook, Lapérouse, Krusenstern, and other navigators in the North Pacific Ocean help in understanding the difficulties and problems which confronted the Russian sailors of the seventeenth and eighteenth centuries.

In conclusion it should be said that nearly all of the manuscript material used in this work was photostated and is now deposited in the Library of Congress at Washington, D. C., and the library of the University of Washington at Seattle. As far as printed material is concerned, the Yudin Collection of the Library of Congress is richer for the study of this subject than any library in Western Europe and, according to the statements of certain Russian scholars, even than the Imperial Library at Petrograd.

#### BIBLIOGRAPHY

In the following list of references the author's original entries have been editorially amplified, classified, and commented upon. This amplification includes the addition of a number of {p. 354} entries, especially the papers published during the first half of the nineteenth century by Russian students of the subject. The author has not had occasion to see proofs of the bibliography. The titles are grouped by topics in the natural order of the development of the theme. Within each group the titles are arranged logically, beginning with the more general ones, or chronologically. Comment is often added to characterize the title's relation to the Bering expeditions. Russian titles are transliterated and translated.

#### History of Siberia

Mezhov, V. I. [on title page in quasi-French transliteration, Méjow]. Bibliographia sibirica: Bibliographie des livres et articles de journaux russes et étrangers concernant la Sibérie. 4 vols. in three. St. Petersburg, 1891-92. [Vol. 2 deals with geography and voyages.]

Akty istoricheskie (Historical documents). Collected and published by the Archeographical Commission. Vols. 1-5, for 1334-1700. St. Petersburg, 1841-43. Separate index, 1843.

- Dopolneniya k aktam istoricheskim (Supplementary historical documents). Collected and published by the Archeographical Commission. Vols. 1-12, for 1150-1700. St. Petersburg, 1846-72. Separate index to Vols. 1-10, 1875.
- Pamyatniki Sibirskoi istorii xviii vyeka (Memoirs for Siberian history of the eighteenth century). Edited for the Archeographical Commission by A. I. Timofeev. 2 vols. (Vol. 1, 1700-1713; Vol. 2, 1713-1724). St. Petersburg, 1882-85.
- FISCHER, J. E. Sibirische Geschichte von der Entdekkung Sibiriens bis auf die Eroberung dieses Landes durch die russischen Waffen. 2 vols. Acad. of Sci., St. Petersburg, 1768. [Russian edition was published in 1774. Fischer was one of the scientists who were members of Bering's second expedition.]
- Andryevich, V. K. Istoriya Sibiri (History of Siberia). 2 vols. St. Petersburg, 1889.
- SLOVTSOV, P. A. Istoricheskoe obozryenie Sibiri (Historical survey of Siberia). 2 vols. in one. St. Petersburg, 1886.
- KUZNETSOV, E. V. Sibirskii lyetopisets. Lyetopis kontsa xvii i nachala xviii stolyetii, vedennaya v Tobolskye (Annals of Siberia. Annals of the seventeenth and beginning of the eighteenth century, recorded in Tobolsk). Tobolsk, 1892.
- [Titov, A. A.] Sibir v xvii vyekye. Sbornik starinnykh Russkikh statei o Sibiri i prilezhashchikh k ner zemlyakh. S prilozheniem snimka so {p. 355} starinnoi karty Sibiri. (Siberia in the seventeenth century. A collection of old Russian publications on Siberia and its borderlands, accompanied by a reproduction of an old map of Siberia.) Edited by G. Yudin. Moscow, 1890.
- Trrov, A. A. Tyumen v xvii stolyetii (Tyumen in the seventeenth century). Published by A. I. Chukmalsina, Moscow, 1903.
- SUKACHEV, V. P., edit. Pervoe stolyetie Irkutska (First century of Irkutsk). St. Petersburg, 1902.
- Remezov, S. Chertezhnaya kniga Sibiri (Map book of Siberia). Archeographical Commission, St. Petersburg, 1882. [A modern reproduction of an atlas of Siberia and the accompanying notes made at the request of the tsar by Remezov towards the end of the seventeenth century. The important general map of Siberia in this atlas is reproduced in A. E. Nordenskiöld's Periplus, Stockholm, 1897, Pl. 37.]
- Cahen, Gaston. Les cartes de la Sibérie au xviiie siècle: Essai de bibliographie critique. Paris, 1911.
- Popov, M. Pervaya morskaya expeditsiya k ustyu ryeki Obi (First sea expedition to the mouth of the Ob). St. Petersburg, 1907.

#### Geographical Knowledge of the North Pacific Prior to Bering's Expeditions

- NACHOD, OSKAR. Ein unentdecktes Goldland: Ein Beitrag zur Geschichte der Entdeckungen im nördlichen Grossen Ocean. Separate from *Mitt. der Deutschen Gesell. für Natur und Völkerkunde Ostasiens*. [Tokyo, 1900.] [Deals with the voyages of the Spaniard Vizcaíno from Mexico in 1611 and 1612 in search of the rumored gold islands east of Japan.]
- HEERES, J. E., edit. Abel Janszoon Tasman's journal of his discovery of Van Diemens Land and New Zealand in 1642, with documents relating to his exploration of Australia in 1644. Amsterdam, 1898. [Contains a good brief account of Tasman and Quast's voyage in 1639 in search of the rumored gold islands, on which they reached 42° N 600 Dutch miles east of Japan and discovered the Bonin Islands.]

- LEUPE, P. A., edit. Reize van Maarten Gerritsz[oon] Vries in 1643 naar het noorden en oosten van Japan, volgens het journaal gehouden door C. J. Coen, op het schip *Castricum*. Published under the auspices of the Koninklijk Instituut voor Taal-, Land-, en Volkenkunde van Nederlandsch Indië. Amsterdam, 1858. [First publication of the journal of Vries's voyage of 1643.]
- Teleki, Paul. Atlas zur Geschichte der Kartographie der Japanischen Inseln, nebst dem holländischen Journal der Reise Mathys Quasts und A. J. Tasmans zur Entdeckung der Goldinseln im Osten von Japan {p. 356} i. d. J. 1639 und dessen deutscher Übersetzung. Budapest, 1909. [Contains the complete journal of Quast on Tasman and Quast's voyage of 1639 in search of the rumored gold islands east of Japan: also an account of Vries's voyage of 1643.]
- WITSEN, NICOLAAS. Noord en oost Tartaryen, behelzende eene beschryving van verscheidene Tartersche en nabuurige gewesten, in de noorder en oostelykste deelen van Aziën en Europa. 2 vols. 2nd edit., Amsterdam, 1785. [First edition, 1692.]
- Histoire [i.e. Mémoires] de l'Académie des Sciences [de Paris]. Vols. for 1714, 1720, 1725, 1729. [These volumes contain papers by Guillaume and Joseph Delisle. The volume for 1720 has one by Guillaume Delisle, for instance (Détermination géographique de la situation et de l'étendue des différentes parties de la terre), in which he excellently sums up the geographical knowledge of the North Pacific at the time. In this he advances the opinion that Terra de Yezo is a part of the continent of Asia and Japan a peninsula of Yezo. From 1699 to 1789 the title of the Mémoires was Histoire.]
- Vaugondy, Robert de. Observations critiques sur les nouvelles découvertes de l'Amiral Fuentes. Paris, 1753. [Bartolomé de Fuentes was a Spanish admiral who made a voyage in the North Pacific in 1640 to discover a northwest passage. See also the paper by J. N. Delisle listed on p. 360-361.]
- KAEMPFER, ENGELBERT. The history of Japan, giving an account of the antient and present state and government of that empire. Written in High Dutch by E. Kaempfer . . . and translated from his original manuscript, never before printed, by J. G. Scheuchzer . . . 2 vols. London, 1728. [One of the accompanying maps shows Kamchatka and Terra de Yezo as the same land.]
- STRAHLENBERG, P. J. VON. An historico-geographical description of the north and eastern parts of Europe and Asia, but more particularly of Russia, Siberia, and Great Tartary . . . Written originally in High German by Mr. Philip John von Strahlenberg . . . London, 1738. Original edition, Stockholm, 1730. [Strahlenberg was a Swedish officer who was made prisoner by the Russians at the Battle of Pultava. During his captivity in Siberia, where he enjoyed much freedom of movement, he made the observations on which this book is based. The important map of northern Eurasia accompanying the original edition is reproduced in facsimile in A. E. Nordenskiöld's Periplus, Stockholm, 1897, Pl. 38.]
- Bernard, J. F., edit. Recueil de voyages au nord, contenant divers mémoires très utiles au commerce et à la navigation. 10 vols. Amsterdam, 1725-38. [Vol. 4, published 1732, contains account of report by Jesuits in 1566 of body of land north of Nippon called Yezo.]
- CHARLEVOIX, [P. F. X.] DE. Histoire et description générale du Japon. {p. 357} 2 vols. Paris, 1736. [One of the accompanying maps, by Bellin, "Ingénieur au Dépôt des Cartes de la Marine" (facsimile reproduction as Pl. 15 (1) in Teleki's atlas, cited above on p. 355), shows Kamchatka as called Terra de Yezo by the Japanese.]
- RUGE, SOPHUS. Fretum Anian. Dresden, 1873.

- SGIBNEV, A. S. Materialy dlya istorii Kamchatki, etc. (Materials for the history of Kamchatka: Expedition of Shestakov). *Morskoi Sbornik*, Vol. 100, Section 2, St. Petersburg, 1869.
- GVOZDEV, MIKHAIL SPIRIDONOVICH. Report of his voyage of 1732. Archives of the Ministry of Marine, Petrograd: Papers of Count Chernishev, 1762-68, No. 367, pp. 46-49. [Manuscript. For published version, see the present work, pp. 22-24.]
- P[OLONSKII], A. [S.]. Pokhod geodezista Mikhaila Gvozdeva, etc. (Journey of the surveyor Mikhail Gvozdev to Bering Strait in 1732). *Morskoi Sbornik*, Vol. 4, pp. 389-402, St. Petersburg, 1850. [Discusses Gvozdev's voyage mainly on the basis of a preliminary first report made by him and Skurikhin, another member of the expedition, in 1741.]
- Pervyi pokhod Russkikh k Amerikye 1732 goda (First voyage of the Russians to America in 1732). Zapiski Hydrograficheskago Departamenta, Vol. 9, pp. 78-107, St. Petersburg, 1851. [Publishes (pp. 88-103) Gvozdev's second report, made to Spanberg in 1743, which is fuller than the first preliminary report of 1741.]
- Delisle, Joseph Nicolas. Navigation et découvertes faites par les Russes dans la Mer Orientale entre les deux voiages du Capitaine Beerings vers les années 1731 et 1732: Nouvelles connoissances sur les terres orientales données par Mr. Feodor Ivanitch Soimonof le 1 Mars, 1738. Delisle MSS., No. XXV, 16 and 16K, Archives du Dépôt des Cartes et Plans de la Marine, Paris. [Note, with map, on Gvozdev's voyage. Published, with translation, in F. A. Golder: Russian Expansion in the Pacific, 1641-1850, Cleveland, O., 1914, Appendix E, pp. 298-301; map on p. 154.]

### Bering's Expeditions: Accounts of Participants or Persons Directly Concerned (a) Manuscript

(See also entries in F. A. Golder: Guide to Materials for American History in Russian Archives, *Carnegie Instn. Publ. No. 239*, Washington, D. C., 1917, especially pp. 116-135)

- CHAPLIN, PETER. Journal and log book of Bering's first expedition. Archives of the Hydrographic Section of the Ministry of Marine, {p. 358} Petrograd: Nautical Journals, 1725-1731, No. 641. [For abridged published version, see book by Berkh, 1832, listed below on p. 363.]
- Bering, Vitus. Report on his first expedition. Archives of the General Staff, Petrograd: Section X, No. 566. [For published version, see reference listed below on p. <u>359</u> and translation of the report in the present work, pp. <u>9-20</u>.]
- Yushin, Kharlam. Log book of the *St. Peter*. Archives of the Hydrographic Section of the Ministry of Marine, Petrograd: Nautical Journals, 1741, 1742, Nos. 642, 643, 644. [Photostat copies in the Library of Congress, Washington, D. C., and the library of the University of Washington, Seattle, Wash.]
- KHITROV, SOFRON. Log book of the *St. Peter*. Archives of the Imperial Academy of Science, Petrograd: MS. No. 120, 32: 16: 19. [Photostat copy in the library of the University of Washington, Seattle, Wash.]
- KHITROV, SOFRON. Log book of the *St. Peter* [another copy]. Archives of State, Petrograd, XXIV, No. 9. [Photostat copy in Library of Congress, Washington, D. C.]
- WAXEL, SVEN. Report on voyage of the *St. Peter*. Archives of the Ministry of Marine, Petrograd: Papers of the Admiralty College, Bundle No. 2. [Photostat copies in the Library of Congress, Washington, D. C., and the library of the University of Washington, Seattle, Wash.]

- Log book of the *St. Paul*. Archives of the Hydrographic Section of the Ministry of Marine, Petrograd: Nautical Journals, 1741-1743, Nos. 645-648.
- Journal of the *St. Paul*. Archives of the Ministry of Marine, Petrograd: Papers of the Admiralty College, Bundle No. 16.
- CHIRIKOV, ALEXEI. Report on the voyage of the *St. Paul*. Archives of the Ministry of Marine, Petrograd: Papers of Captain Commander Bering, Bundle No. 44. [Photostat copies of all three *St. Paul* documents are in the Library of Congress, Washington, D. C., and the library of the University of Washington, Seattle, Wash.]
- Delisle Manuscripts. Archives du Dépôt des Cartes et Plans de la Marine, Paris. [See under Delisle, J. N., above, p. <u>357</u>, and below, this page, and, under Isnard, p. <u>361</u>.]

### (b) Published

- MAIKOV, L. N., edit. Razskazy Nartova o Petrye Velikom (Nartov's narratives about Peter the Great). Acad. of Sci., St. Petersburg, 1891. [A. K. Nartov (1683-1756) was almost in constant attendance on the Emperor during his last days, and records his own words concerning his plans for Bering's first expedition.]
- Delisle, Joseph Nicolas. Explication de la carte de la Mer Orientale dressée pour montrer le plus court chemin de l'Asie à l'Amérique. {p. 359} Lue à l'Académie [des Sciences de St. Pétersbourg] l'an 1732. Delisle MSS., No. XXV, 14, Archives du Dépôt des Cartes et Plans de la Marine, Paris. [Memoir explaining the map (Delisle MSS., XXVI, 3B) which was given to Bering on his second expedition; De Gama and Company Lands were indicated on it. Original memoir, with translation, published in F. A. Golder: Russian Expansion in the Pacific, 1641-1850, Cleveland, O., 1914, Appendix F, pp. 302-313.]
- Donesenie Flota Kapitana Beringa ob ekspeditsii ego k vostochnym beregam Sibiri (Report of Fleet Captain Bering on his expedition to the eastern coast of Siberia). *Zapiski Voenno-Topogyaficheskago Depo*, Vol. 10, pp. 69-75 (report) and 77-79 (tables), St. Petersburg, 1847. [For a translation from the original manuscript, see the present work, pp. <u>9-20</u>.]
- MÜLLER, GERHARD FRIEDRICH. Nachrichten von Seereisen und zur See gemachten Entdeckungen, die von Russland aus längs den Küsten des Eismeeres und auf dem östlichen Weltmeere gegen Japan und Amerika geschehen sind, zur Erläuterung einer bei der Academie der Wissenschaften verfertigten Landkarte. In series: Sammlung Russischer Geschichte (9 vols., Acad. of Sci., St. Petersburg, 1732-1764), Vol. 3, Parts 1-3, St. Petersburg, 1758. [This is the most important account by a contemporary. Müller was one of the scientists who were members of Bering's second expedition. He did not go to sea with him, however.]
- MÜLLER, GERHARD FRIEDRICH. Voyages from Asia to America for completing the discoveries of the north west coast of America. To which is prefixed a summary of the voyages made by the Russians on the Frozen Sea in search of a north east passage. Serving as an explanation of a map of the Russian discoveries, published by the Academy of Sciences at Petersburgh. Translated from the High Dutch of S. [i.e. G.] Muller . . . By Thomas Jefferys . . . London, 1761. [Translation of the author's German work.]
- MÜLLER, GERHARD FRIEDRICH. Voyages et découvertes faites par les Russes le long des côtes de la Mer Glaciale et sur l'Océan Oriental, tant vers le Japon que vers l'Amérique. Ouvrage traduit de l'allemand de Mr. G. P. [sic] Muller, par C. G. F. Dumas. 2 vols. Amsterdam, 1766. [Translation of the author's German work. The accompanying map, which shows the results of Bering's

- expeditions as well as the tracks of his vessels, is reproduced in facsimile in A. E. Nordenskiöld's Periplus, Stockholm, 1897, Fig. 42 on p. 98.]
- STELLER, GEORG WILHELM. Beschreibung von dem Lande Kamtschatka, dessen Einwohnern, deren Sitten, Nahmen, Lebensart und verschiedenen Gewohnheiten, hrsg. von J. B. S. . . . Frankfort and Leipzig, 1774.
- STELLER, GEORG WILHELM. Reise von Kamtschatka nach Amerika (p. 360) mit dem Commandeur-Capitän Bering. Ein Pendant zu dessen Beschreibung von Kamtschatka. St. Petersburg, 1793. Also in P. S. Pallas: Neue Nordische Beiträge, Vol. 5, pp. 129-236; Vol. 6, pp. 1-26, Leipzig, 1793. [Translated in Vol. 2 of the present work.]
- GMELIN, JOHANN GEORG. Reise durch Sibirien, von dem Jahr 1733 bis 1743. (In series: Sammlung Neuer und Merkwürdiger Reisen zu Wasser und zu Lande, Parts 4-7). 4 vols. in two. Göttingen, 1751-52. [Gmelin was one of the scientists who were members of Bering's second expedition. He took part only in the land expedition, and did not go to sea with him.]
- GMELIN, JOHANN GEORG. Voyage au Kamtschatka par la Sibérie. In A. F. Prévost: Histoire générale des voyages, Vol. 24, pp. 94-499, The Hague, 1779. [Translation of the author's German work.]
- [Krasheninnikov, Stepan Petrovich.] The history of Kamtschatka and the Kurilski Islands, with the countries adjacent; illustrated with maps and cuts. Published at Petersbourg in the Russian language, by order of Her Imperial Majesty, and translated into English by James Grieve, M.D. London, 1764. [Krasheninnikov was one of the scientists who were members of Bering's second expedition. He did not go to sea with him, however. An abridged translation from the Russian original, which was published in 1755. A complete translation of the original appeared in French at Amsterdam in 1770. A second Russian edition was published in 1786.]
- Pallas, P. S. Nachrichten von den russischen Entdeckungen zwischen Asia und Europa. *Büsching's Magazin für die Neue Historie und Geographie*, Vol. 16, pp. 235-286. Halle, 1782.
- Delisle, Joseph Nicolas. Explication de la carte des nouvelles découvertes au nord de la Mer du Sud. Paris, 1752. Accompanied by a map: Carte des nouvelles découvertes au nord de la Mer du Sud, tant à l'est de la Sibérie et du Kamtchatka, qu'à l'ouest de la Nouvelle France, dressée sur les mémoires de Mr. Del' Isle . . . par Philippe Buache (facsimile reproduction as Pl. 14 (1) in Teleki's atlas, cited above on p. 355). [Contains a paper read by J. N. Delisle after his return from his twenty-one years' stay in St. Petersburg (1726-1747) before the Paris Academy of Sciences on April 8, 1750, entitled "Nouvelles découvertes au nord de la Mer du Sud." In this paper Delisle said that Bering was wrecked on an island and had not been in America, while Chirikov and Delisle de la Croyère had touched on the American coast. This statement was probably made in good faith because Delisle did not know the true facts of the voyage of the *St. Peter*, many of the original journals and charts still being in Siberia and the Admiralty College probably not yet having given out accurate information.]
- Delisle, Joseph Nicolas. Nouvelles cartes des découvertes de l'amiral {p. 361} de Fonte et autres navigateurs . . . dans les mers septentrionales, avec leur explication. Paris, 1753. [Accompanied by a map on which the discoveries of Bering and Chirikov, whose tracks are shown, are correlated with the alleged discoveries along the northwestern coast of North America of the Spanish navigator Bartolomé de Fuentes in 1640. A facsimile of this map accompanies A. W. Greely's paper, listed on p. 367, as Pl. 21, Natl. Geogr. Magaz., Vol. 3, 1891.]
- ISNARD, Albert. Joseph-Nicolas Delisle: Sa biographie et sa collection de cartes géographiques à la Bibliothèque Nationale. *Bull. Section de Géogr., Comité des Travaux Hist. et Sci.*, Vol. 30, 1915, pp. 34-164. Minist. de l'Instruction Publ. et des Beaux-Arts, Paris. [Of the collection of

manuscripts and maps brought back to Paris by Delisle from his twenty-one years' stay in St. Petersburg (1726-1747) one part was deposited in the archives of the Dépôt des Cartes et Plans de la Marine. Reference is made to these above, on p. 358. The remaining part was deposited in the Bibliothèque Royale. These, long missing, have recently been found. They are now in the Section Géographique of the Bibliothèque Nationale and are described and listed in the present paper. The collection contains first-hand copies of maps of Bering's route on his first expedition from Tobolsk to Bering Strait (Nos. 165, 166, 166 bis, 167).]

- OMONT, H. Lettres de J.-N. Delisle au Comte de Maurepas et à l'Abbé Bignon sur ses travaux géographiques en Russie (1726-1730). Bull. Section du Géogr., Comité des Travaux Hist. et Sci., Vol. 32, 1917, pp. 130-164. Minist. de l'Instruction Publ. et des Beaux-Arts, Paris. [Seven letters, of which five from Delisle to the then Minister of Marine and to the librarian of the Bibliothèque Royale, informing them of his activities during the first years of his sojourn in Russia. Letters III and VII, on pp. 141-147 and 160-162, deal at first hand with Bering's first expedition and the state of geographical knowledge of the North Pacific prior to that expedition, including von Strahlenberg's studies (see above, p. 356). "C'est du capitaine Beerings luy-même, qui est icy de retour depuis quelques mois, que j'ay appris ce que je viens d'en marquer à Votre Grandeur" (Letter VII, dated June 25, 1730).]
- Froidevaux, Henri. Les études géographiques de Joseph-Nicolas Delisle sur l'Empire Russe. *La Géographie*, Vol. 33, 1920, pp. 219-228. Paris. [An abstract of the papers by Isnard and Omont listed above.]
- BUACHE, PHILIPPE. Considérations géographiques et physiques sur les nouvelles découvertes au nord de la grande mer appelée vulgairement la Mer du Sud, avec des cartes qui y sont relatives. Paris, 1753. [Buache, who was "Premier Géographe du Roy" and in close touch with J. N. Delisle, in this memoir discusses the geography of the North Pacific mainly as established by Bering's expeditions. The {p. 362} memoir is accompanied by 13 maps, of which two are reproduced in facsimile as Figs. 10 and 11 on pp. 140 and 141 of Teleki's atlas, cited above on p. 355.]
- [WAXEL, SVEN](?). Lettre d'un officier de la marine russienne à un Seigneur de la Cour concernant la carte des nouvelles découvertes au nord de la Mer du Sud, et la mémoire qui y sert d'explication, publiée par M. de l'Isle à Paris en 1752. Traduit de l'original russe. Berlin, 1753. [In this anonymous pamphlet the origin and inception of the Bering expeditions are discussed and exception is taken to J. N. Delisle's statement (see entry on p. 360) that Bering had not reached America. From internal evidence A. W. Greely (p. 222 of paper listed on p. 367) concludes that Sven Waxel was the author. Long quotations from the pamphlet are there given in translation. A careless English translation appeared in London in 1754.]

# Near-Contemporary Accounts of Bering's Expeditions, and Compendiums

- Du Halde, Jean Baptiste. Description géographique, historique, chronologique, politique, et physique de l'empire de la Chine et de la Tartarie chinoise . . . 4 vols. The Hague, 1736. [Vol. 4, p. 562, contains Bering's report on his first voyage. In the atlas to accompany Du Halde's work (J. B. B. d'Anville's Nouvel atlas de la Chine, de la Tartarie chinoise et du Thibet, The Hague, 1737) is reproduced Bering's original map of his first voyage. This map, which he made in Moscow in 1731, was presented by the Russian government to the King of Poland, who gave it to the Jesuit father Du Halde. It is from a copy of this map for use in Sweden that our Fig. 5 is reproduced.]
- Weber, —. Das neuveränderte Russland. At least 3 vols. Frankfort and Leipzig, 1744. [Weber, who knew and associated with Bering, in this account follows verbatim a report of Bering's first expedition which appeared in the Copenhagen periodical *Nye Tidende* immediately after Bering's return in March, 1730, and which Lauridsen (work cited on p. 366) ascribes to Bering himself.]

- HARRIS, JOHN, edit. Navigantium atque itinerantium bibliotheca. Or, a complete collection of voyages and travels. Consisting of above six hundred of the most authentic writers . . . Originally published . . . by John Harris . . . 2 vols. London, 1744-1748. [Vol. 2, pp. 1018-1022, contains an account, by John Campbell, based on Bering's report, of his first expedition and, facing p. 1016, a reproduction of his map.]
- Chappe d'Auteroche, Jean. Voyage en Sibérie, fait par ordre du roi en 1761; contenant les mœurs, les usages des Russes, et l'état actual {p. 363} de cette puissance; la description géographique et le nivellement de la route de Paris à Tobolsk. 2 vols. in three, and atlas. Paris, 1768. [Vol. 2 contains a translation of Krasheninnikov's history of Kamchatka.]
- [Scherer, J. B.] (?) Neue Nachrichten von denen neuentdekten Insuln in der See zwischen Asien und Amerika; aus mitgetheilten Urkunden und Auszügen verfasset von J. L. S. ——. Hamburg and Leipzig, 1776. [Attributed to J. B. Scherer, who wrote the introduction to and edited Steller's "Beschreibung von dem Lande Kamtschatka," 1774.]
- Coxe, William. Account of the Russian discoveries between Asia and America. To which are added the conquest of Siberia and the history of the transactions and commerce between Russia and China. With Supplement: A comparative view of the Russian discoveries with those made by Captains Cook and Clerke. 3d edit., London, 1787. [Important book. The author lived in Russia during the second half of the eighteenth century. In his account of the Russian voyages up to and including the Bering period, he follows Müller closely. Earlier edition, 1780.]
- Hallager, Morten, comp. Udförlige og troeværdige efterretninger om de fra Rusland af langs med kysterne af Iishavet til söes giorte opdagelser; tilligemed de i russiske tieneste værende danske söe-officerers, commandeur-capitain Vitus Berings og capitain Morten Spangbergs söe-reiser, foretagne i aarene 1728, 1729, 1738, 1741 til 1743, paa det östlige ocean fra Kamtschatka af til Japon og Amerika; samt en beskrivelse over de siden den tid i dette hav fundne öer . . . uddragne af ovenmeldte söefareres dagböger og af Statsraad Müllers, Adjunctus Stellers, Prof. de l'Isle's, Dr. Pallas's beretninger og Skrifter . . . Copenhagen, 1784.
- FORSTER, JOHANN REINHOLD. History of the voyages and discoveries made in the North. Translated from the German. London, 1786.
- Burney, James. A chronological history of the discoveries in the South Sea or Pacific Ocean . . . 5 vols. London, 1803-17.
- Burney, James. A chronological history of north-eastern voyages of discovery; and of the early eastern navigations of the Russians. London, 1819.

## Modern Discussions of Bering's Expeditions

- BERKH, VASILI N. Pervoe morskoe puteshestvie Rossiyan, predprinyatoe dlya ryesheniya geograficheskoi zadachi, Soedinyaetsya li Aziya s Amerikoyu? i sovershennoe v 1727, 28 i 29 godakh pod nachalstvom Flota Kapitana 1-go ranga Vitusa Beringa (First sea voyage of the {p. 364} Russians undertaken for settling this geographical problem, Are Asia and America united? and performed in 1727-1729, under the command of Captain of the first rank Vitus Bering). Imp. Acad. of Sci. Press, St. Petersburg, 1823. [The leading discussion of the first expedition, based on a study of the archives. It includes an abridged version of the log book kept by midshipman Peter Chaplin and a map showing the route of the sea voyage, reproduced in Fig. 6 of the present work.]
- POLONSKII, A. S. Pervaya Kamchatskaya Ekspeditsiya Beringa, 1725-29 goda (First Kamchatka Expedition of Bering, 1725-29). *Zapiski Hydrograficheskago Departamenta*, Vol. 8, pp. 535-556,

- St. Petersburg, 1850. [Contains Spanberg's and Chirikov's arguments as to proceeding farther after expedition had reached  $65^{\circ}$  30' N. See the present work, p.  $\underline{19}$ .]
- P[OLONSKII], A. [S.]. Pervaya Kamchatskaya Ekspeditsiya Beringa, 1725-29 goda (First Kamchatka Expedition of Bering, 1725-29). *Otechestveniya Zapiski*, 1851, No. 3.
- Naznachenie pervoi Beringovoi ekspeditsii (Destination of Bering's first expedition). *Zapiski Hydrograficheskago Departamenta*, Vol. 9, pp. 642-644, St. Petersburg, 1851.
- BERKH, VASILI N. Puteshestvie Kap. Komandora Beringa i Kap. Chirikova, etc. (Voyage of Capt. Commander Bering and Capt. Chirikov to the northwest coast of America: Second expedition). *Blagonamyerennyi Zhurnal*, Vol. 2, 1818, No. 6(?), St. Petersburg.
- BAER, KARL ERNST VON. Zaslugi Petra Velikago po chasti rasprostraneniya geograficheskikh poznanii o Rossii i pogranichnikh s neyu zemlyakh Azii (The merits of Peter the Great in the extension of geographical knowledge about Russia and her Asiatic frontier regions). *Zapiski Russkago Geograficheskago Obshchestva*, Vol. 3, 1849, pp. 217-253; Vol. 4, 1850, pp. 260-283. [Read at the meeting of Jan. 14, 1848, of the Russian Geographical Society. This was the paper which led to the friendly controversy between von Baer and Sokolov as to the relative merits of Bering and Chirikov which is reflected in the entries that follow.]
- SOKOLOV, ALEKSANDR. Bering i Chirikov. *Syevernaya Pchela*, 1849, No. 98 (May 5), pp. 391-392; No. 99 (May 6), pp. 395-396, St. Petersburg. [In reply to von Baer's article in *Zapiski Russ. Geogr. Obshch.*, Vols. 3 and 4, 1849-50. Also published separately, 13 pp., St. Petersburg, 1849.]
- BAER, KARL ERNST VON. [Bering und Tschirikow](?) St. Petersburger Zeitung, 1849, Nos. 114, 115, 116. [Reply to Sokolov's article in Syevernaya Pchela, 1849, Nos. 98 and 99.]
- BAER, KARL ERNST VON. Bering i Chirikov. *Russkii Invalid ili Voenniya Vyedomosti*, 1849, Nos. 121, 122, 123, St. Petersburg. [Russian {p. 365} translation of von Baer's article in *St. Petersburger Zeitung*, 1849, Nos. 114-116.]
- SOKOLOV, ALEKSANDR. [Reply to Mr. Baer of the Academy of Sciences.] *Syevernaya Pchela*, 1849, No. 133, St. Petersburg. [Reply to von Baer's translated article in *Russkii Invalid*, 1849, Nos. 121-123.]
- SOKOLOV, ALEKSANDR. Syevernaya ekspeditsiya, 1733-43 goda (The northern expeditions, 1733-43). *Zapiski Hydrograficheskago Departamenta*, Vol. 9, pp. 190-469, St. Petersburg, 1851. [The leading discussion of the second expedition, based on a study of the archives. It contains a map on Mercator's projection, equatorial scale 1:17,500,000, showing Bering's and Chirikov's tracks according to their own calculations, and Khitrov's map of Kayak Island, both reproduced by Lauridsen in his "Vitus Bering," cited on p. 366.]
- SOKOLOV, ALEKSANDR. Primyechaniya, etc. (Remarks on the 'Account of the Northern Expeditions, 1733-43,' published in Vol. 9 of the *Journ. of the Hydrographic Department*). *Morskoi Sbornik*, Vol. 25, No. 13, Section 4, pp. 103-105, St. Petersburg, 1856.
- Astronomicheskie i geodezicheskie instrumenty Delil-de-la Kroera, vtoroi Kamchatskoi ekspeditsii (Astronomical and geodetic instruments used by Delisle de la Croyère on the second Kamchatka expedition). *Zapiski Hydrograficheskago Departamenta*, Vol. 7, pp. 537-542, St. Petersburg, 1849.
- Berkh, Vasili N. Biograficheskoe svyedyenie o Kapitan-Komandorye Vitusye Beringye (Biographical sketch of Capt. Commander Vitus Bering). *Syevernyi Arkhiv*, Vol. 6, No. 8, St. Petersburg, 1823.
- BERKH, VASILI N. Zhizneopisaniya pervykh rossiiskikh admiralov, etc. (Biographies of the first Russian admirals, or an attempt at the history of the Russian Navy). 4 vols., St. Petersburg, 1831-

- BAER, KARL ERNST VON. Peter's des Grossen Verdienste um die Erweiterung der geographischen Kenntnisse. (In series: Beiträge zur Kenntnis des russischen Reiches, Vol. 16.) St. Petersburg, 1872.
- STEJNEGER, LEONHARD. Contributions to the history of the Commander Islands, No. 1: Notes on the natural history, including descriptions of new cetaceans. *Proc. U. S. Natl. Museum*, Vol. 6, 1883, pp. 58-89.
- STEJNEGER, LEONHARD. Contributions to the history of the Commander Islands, No. 2: Investigations relating to the date of the extermination of Steller's sea-cow. *Proc. U. S. Natl. Museum*, Vol. 7, 1884, pp. 181-189.
- STEJNEGER, LEONHARD. Fra det yderste Osten. Naturen, Vol. 8, 1884, pp. 65-69. Christiania.
- STEJNEGER, LEONHARD. Eine Umsegelung der Bering's-Insel, Herbst 1882. Deutsche Geogr. Blätter, Vol. 8, 1885, pp. 225-273. Bremen.
- [Dahlgren, E. W.] Berings karta öfver Sibirien. *Ymer*, Vol. 4, 1884, {p. 366} pp. 93-94. [On copies in Sweden of Bering's map of his first expedition.]
- NORDENSKIÖLD, A. E. Den första på verkliga iakttagelser grundade karta öfver norra Asien. *Ymer*, Vol. 7, 1887, pp. 133-144. Stockholm.
- Bancroff, H. H. Alaska, 1730-1885. (In his "History of the Pacific States of North America," San Francisco, 1882-90, Vol. 28.) San Francisco, 1886. [Bering's voyages are treated in Chapters 3-5. There is a valuable but undifferentiated list of "Authorities quoted," pp. xxiii-xxxviii.]
- Lauridsen, Peter. Vitus Jonassen Bering. *Geografisk Tidskrift*, Vol. 6, 1862, pp. 89-98. Copenhagen. [A study preliminary to Lauridsen's major work, listed in the next entry. This paper discusses the first expedition only.]
- LAURIDSEN, PETER. Vitus I. Bering og de russiske opdagelsesrejser fra 1725-43. Copenhagen, 1885. [The Danish original of the next entry, which see. Reviewed by A. E. Nordenskiöld in *Journ. Amer. Geogr. Soc.*, Vol. 17, 1885, pp. 285-298.]
- Lauridsen, Peter. Vitus Bering, the discoverer of Bering Strait. Revised by the author, and translated from the Danish by Julius E. Olson. . . . With an introduction to the American edition by Frederick Schwatka. . . . Chicago, 1889. [An *apologia* of Bering. In spite of this bias it is valuable as one of the first West European discussions of the subject taking the Russian sources into consideration. The author had access to the Russian archives in 1883, but even with the assistance received from Admiral Wessalgo, then director of the Hydrographic Section of the Ministry of Marine, and others, the handicap of incomplete familiarity with Russian could not be entirely overcome. Lauridsen reproduces (map III) in quasi-facsimile from Sokolov, *Zapiski Hydrogr. Dept.*, Vol. 9, combined, the tracks of the *St. Peter* and the *St. Paul* from the original charts of Waxel and Khitrov and of Chirikov. But, as the accumulated error in longitude of the ship's position in each case is not prorated but is thrown into one day, the two tracks are not properly related to each other. However, the map is of importance as representing the navigators' own conception of their tracks. Lauridsen also reproduces (map IV), from the same publication, Khitrov's map of Kayak Island from his journal.]
- VAKHTIN, V. Russkiye truzheniki morya. Pervaya morskaya ekspeditsiya Beringa, etc. (Russian self-sacrificing navigators. Bering's first expedition, etc.). St. Petersburg, 1890. [Publishes documents on the first voyage.]
- DALL, W. H. Alaska and its resources. Boston, 1870. [Pp. 297-301 refer to Bering's voyages.]

- Dall, W. H. Notes on an original chart of Bering's expedition of 1725-1730, and on an original manuscript chart of his second expedition; {p. 367} together with a summary of a journal of the first expedition, kept by Peter Chaplin, and now first rendered into English from Bergh's Russian version. Appendix No. 19, *U. S. Coast and Geodetic Survey Rept. for 1890*, pp. 759-774. Washington, D. C., 1891. [Valuable because it makes easily accessible Chaplin's journal of Bering's first expedition. The translation is from the work by Berkh listed above on p. 363. Of the accompanying facsimile of the map of the first expedition the eastern section is reproduced in our Fig. 5. The likewise accompanying map of the second expedition is a facsimile of a manuscript chart by Sven Waxel showing the discoveries of that expedition.]
- Dall, W. H. A critical review of Bering's first expedition, 1725-30, together with a translation of his original report upon it. *Natl. Geogr. Mag.*, Vol. 2, 1890, pp. 111-169. [The first modern discussion in English of Bering's first expedition based on a critical consideration of the sources available at the time of publication.]
- Greely, A. W. The cartography and observations of Bering's first voyage. *Natl. Geogr. Mag.*, Vol. 3, 1891-92, pp. 205-230. [Important critical remarks on some of the sources, based on copies in the author's possession.]
- SCHOTT, C. A. On the magnetic observations of Bering during his first expedition. Appendix No. 5, *U. S. Coast and Geodetic Survey Rept. for 1891*. Washington, D. C., 1892. Reprinted from *U. S. Coast and Geodetic Survey Bull. 20*.
- DAVIDSON, GEORGE. The tracks and landfalls of Bering and Chirikof on the northwest coast of America from the point of their separation in latitude 49° 10′, longitude 176° 40′ west, to their return to the same meridian, June, July, August, September, October, 1741. [San Francisco], 1901. Also published in *Trans. and Proc. Geogr. Soc. of the Pacific*, Ser. 2, Vol. 1. [Accompanied by an important map showing the tracks of the *St. Peter* and *St. Paul*, east of the point of their separation, adjusted to the actual outline of the Alaskan coast. The sources used for plotting the ship's positions are not indicated in the text.]
- GOLDER, F. A. Russian expansion on the Pacific, 1641-1850: An account of the earliest and later expeditions made by the Russians along the Pacific coast of Asia and North America, including some related expeditions to the Arctic regions. Cleveland, 1914. [Bering's voyages are dealt with in Chapters VI and VIII, Terra de Yezo in Chapter V, and Gvozdev's voyage in Chapter VII.]
  - Later Voyages to the Same Region Which Shed Light on the Conditions Under Which Bering's Expeditions Were Made
- COOK, JAMES. A voyage to the Pacific Ocean. Undertaken, by the {p. 368} command of His Majesty, for making discoveries in the Northern hemisphere, to determine the position and extent of the west side of North America; its distance from Asia; and the practicability of a northern passage to Europe. Performed under the direction of Captains Cook, Clerke, and Gore, in His Majesty's ships the *Resolution* and *Discovery*, in the years 1776, 1777, 1778, 1779, and 1780. Vol. I and II written by Captain James Cook, F.R.s. Vol. III by Captain James King, L.L.D. and F.R.s. Published by order of the Lords Commissioners of the Admiralty, 3 vols. and atlas. London, 1784.
- DIXON, GEORGE. A voyage round the world; but more particularly to the north-west coast of America; performed in 1785, 1786, 1787, and 1788, in the *King George* and *Queen Charlotte*, Captains Portlock and Dixon. . . . London, 1789.
- SHELEKHOV, GRIGORII. Grigori Schelechof russischen Kaufmanns erste und zweyte Reise von Ochotsk in Siberien durch den östlichen Ocean nach den Küsten von Amerika in den Jahren 1783 bis 1789. Nebst umständlicher Beschreibung der von ihm neuentdeckten Inseln Küktak, Afagnak und

- mehrerer andrer, zu welchen selbst der berühmte Cap. Cook nicht gekommen und die sich der russischen Herrschaft unterworfen haben. Aus dem Russischen übersetzt von J. Z. Logan. St. Petersburg, 1793.
- LAPÉROUSE, JEAN FRANÇOIS DE GALAUP, Comte DE. Voyage de La Pérouse autour du monde, publié conformément au décrit du 22 avril 1791, et rédigé par M. L. A. Millet-Mureau. 4 vols. and atlas. Paris, 1797.
- SAUER, MARTIN. An account of a geographical and astronomical expedition to the northern parts of Russia, for ascertaining the degrees of latitude and longitude of the mouth of the river Kovima; of the whole coast of the Tshutski, to East Cape; and of the islands in the eastern ocean, stretching to the American coast. Performed . . . by Commodore Joseph Billings, in the years 1785, etc., to 1794. The whole narrated from the original papers. London, 1802. [Reference, p. 194, to a native met with on Billings' expedition who remembered Bering's landing on Kayak Island.]
- SARYCHEV, GAVRIIL. Account of a voyage of discovery to the north-east of Siberia, the Frozen Ocean, and the north-east sea. 2 vols. in one. Translated from the Russian. London, 1806-07. [Gives an account of the meeting, on Billings' expedition, of a native who remembered Bering's landing on Kayak Island.]
- Vancouver, George. A voyage of discovery to the North Pacific Ocean, and round the world, in which the coast of north-west America has been carefully examined and accurately surveyed. Undertaken by His Majesty's command, principally with a view to ascertain {p. 369} the existence of any navigable communication between the North Pacific and North Atlantic oceans; and performed in the years 1790, 1791, 1792, 1793, 1794, and 1795, in the *Discovery*, sloop of war, and armed tender *Chatham*, under the command of Captain George Vancouver . . . 3 vols. and atlas. London, 1798.
- BROUGHTON, W. R. A voyage of discovery to the North Pacific Ocean, in which the coast of Asia, from the lat. of 35° north to the lat. of 52° north, the island of Insu (commonly known under the name of the land of Jesso,) the north, south, and east coasts of Japan, the Lieuchieux and the adjacent isles, as well as the coast of Corea, have been examined and surveyed. Performed in His Majesty's sloop *Providence* and her tender, in the years 1795, 1796, 1797, 1798. London, 1804.
- KRUSENSTERN, A. J. VON. Voyage round the world, in the years 1803, 1804, 1805, and 1806, by order of His Imperial Majesty Alexander the First, on board the ships *Nadeshda* and *Neva*, under the command of Captain A. J. von Krusenstern. . . . Translated from the original German, by Hoppner. 2 vols. in one. London, 1813.
- Langsdorff, G. H. von. Voyages and travels in various parts of the world, during the years 1803, 1804, 1805, 1806, and 1807. 2 vols. London, 1813-14. [Translation of the author's "Bemerkungen auf einer Reise um die Welt," Frankfort, 1812.]
- KOTZEBUE, OTTO VON. A voyage of discovery, into the South Sea and Beering's Straits, for the purpose of exploring a north-east passage, undertaken in the years 1815-1818, at the expense of His Highness . . . Count Romanzoff, in the ship *Rurick*, under the command of the lieutenant in the Russian imperial navy, Otto von Kotzebue . . . 3 vols. London, 1821.
- CHORIS, LOUIS. Voyage pittoresque autour du monde, avec des portraits de sauvages d'Amérique, d'Asie, d'Afrique, et des îles du Grand Océan. Paris, 1822. [Choris accompanied Kotzebue's expedition as artist.]
- Wrangell, Ferdinand von. Narrative of an expedition to the Polar Sea, in the years 1820, 1821, 1822, and 1823. Edited by Major Edward Sabine. . . . London, 1840. [Translated from G. Engelhardt's German translation of the then unpublished Russian manuscript.]

- BEECHEY, F. W. Narrative of a voyage to the Pacific and Beering's Strait, to co-operate with the polar expeditions, performed in His Majesty's ship *Blossom*, under the command of Captain F. W. Beechey . . . in the years 1825, 26, 27, 28. 2 vols. London, 1831.
- DOBELL, PETER. Travels in Kamtchatka and Siberia; with a narrative of a residence in China. 2 vols. London, 1830.
- MIDDENDORFF, A. T. von. Reise in den äussersten Norden und Osten Sibiriens während der Jahre 1843 und 1844, mit allerhöchster Genehmigung {p. 370} auf Veranstaltung der k. Akademie der Wissenschaften zu St. Petersburg ausgeführt und in Verbindung mit vielen Gelehrten herausgegeben. 4 vols. in seven, and atlas. Acad. of Sci., St. Petersburg, 1847-1875.
- KITTLITZ, F. H. von. Denkwürdigkeiten einer Reise nach dem russischen Amerika, nach Mikronesien und durch Kamtschatka. 2 vols. Gotha, 1858.
- NORDENSKIÖLD, A. E. The voyage of the *Vega* round Asia and Europe; with a historical review of previous journeys along the north coast of the Old World. Translated [from the Swedish] by Alexander Leslie. 2 vols. London, 1881. [Chapter 13 contains references to Bering's voyages.]
- GUILLEMARD, F. H. H. The cruise of the *Marchesa* to Kamschatka & New Guinea. With notices of Formosa, Liu-Kiu, and various islands of the Malay archipelago. 2nd edit. London, 1889.
- Burney, James. Memoir on the geography of the north-eastern part of Asia. London, 1818. [Paper read before a scientific body in London in which the author, who had been with Cook in Bering Strait, insisted that it was not conclusively proved that the Old World and the New World were two distinct continents.]
- VENIAMINOV, IVAN (Innokentii, metropolitan of Moscow). Zapiski ob ostrovakh Unalashkinskago otdyela. Izdano izhdiveniem Rossiisko-Amerikanskoi Kompanii. (Notes on the islands of the Unalaska district. Published at the expense of the Russian-American Company.) 3 vols. in two. St. Petersburg, 1840.
- HOLMBERG, H. J. Ethnographische Skizzen über die Völker des russischen Amerika. 2 vols. Helsingfors, 1855-[63]. [Vol. 1 reprinted from Vol. 4 of the *Acta* of Finska Vetenskaps-Societeten; Vol. 2 is a separate (pp. [35]-101) from Vol. 7 of the *Acta*.]
- Dall, W. H., and George Gibbs. Tribes of the extreme Northwest, by W. H. Dall. Tribes of western Washington and northwestern Oregon, by George Gibbs. *Contributions to North American Ethnology*, Vol. 1. Bur. of Ethnol., Washington, D. C. 1877.
- SLYUNIN, N. V. Okhotsko-Kamchatkii krai (Okhotsk-Kamchatka region). Vol. 1. St. Petersburg, 1900. [Description of the natural history of the region, with map.]
- Ryabushinski, F. P. Kamchatskaya ekspeditsiya. Moscow, 1912. [Account of a scientific expedition to Kamchatka financed by the author, on which Waldemar Jochelson, known for his work on the Jesup North Pacific Expedition, was in charge of ethnology.]

{p. 371}

#### Official Documents, and Bibliographies

- Polnoe sobranie zakonov Rossiiskoi Imperii (Complete collection of the laws of the Russian Empire). Vols. 3, 4, 7, 8. Imperial Printing Press, St. Petersburg, ca. 1830.
- Obshchii morskoi spisok (General navy list). 13 vols. and 1 vol. of index. St. Petersburg, 1885-1907. [Useful in following the careers of the officers who took part in Bering's voyages.]

- Opisanie dyel arkhiva Morskago Ministerstva s poloviny xvii do nachala xix stolyetiya (Description of the papers in the archives of the Ministry of Marine from the middle of the seventeenth to the beginning of the nineteenth century). 10 vols. Published by direction of the Ministry of Marine, St. Petersburg, 1877-1906.
- Dall, W. H., and Marcus Baker. Partial list of charts, maps, and publications relating to Alaska and the adjacent region, from Puget Sound and Hakodadi to the Arctic Ocean, between the Rocky and the Stanovoi Mountains, in: Pacific Coast Pilot: Coasts and Islands of Alaska, Second Series, pp. 163-374, U. S. Coast and Geodetic Survey, Washington, D. C., 1879. [Invaluable bibliography. Strong on Russian sources; Russian titles are given in Cyrillic. The contents of periodical series are analyzed. Maps are listed on pp. 167-223, text publications on pp. 225-374.].
- GOLDER, F. A. Guide to materials for American history in Russian archives. *Carnegie Instn. Publ. No.* 239. Washington, D. C., 1917. [The documents relating to the Bering expeditions are mainly in the archives of the Ministry of Marine (listed on pp. 119-130), of the Hydrographic Section of that Ministry (pp. 130-136), and of the General Staff (pp. 116-119).]

## INDEX TO BOTH VOLUMES

```
Aborigines. See Natives
Academy of Sciences. See St. Petersburg Academy of Sciences
Acknowledgments, I, ix;
  II. xi
Actinia crassicornis, II, 28
Adak Island, landfall of the St. Paul on, I, 303, 317, 320, 346;
  landfall of the St. Peter on, I, 168, 275, 338;
     II, 24, 82, 112
Addington, Cape, discovery by Chirikov, I, 291, 313, 342
Address, Russian form of, II, 149
Admiralty College, I, 11, 29;
  Chirikov's report to, on the voyage of the St. Paul, I, 312-323;
  Chirikov's supplementary report, I, 324-327;
  instructions—secret and public, I, 31;
  miscarriage of plans for second expedition, I, 33;
  Waxel's report to, on the voyage of the St. Peter, I, 270-281
Aerna Turneri, II, 23
Afognak Island, I, 298, 346
Agai, I, 296, 311, 317, 344
Agattu Island, I, 307, 321, 324, 347
Aguilar, Martin, II, 71, 72
Akuley. See Okuloy
Aladi, II, 160
Alaska, algae, II, 46;
  card bibliography, I, 352;
  coast sailed along by the St. Peter, I, 101, 272, 332;
  Gulf of, II, 78:
  point first reached by Steller, II, 49;
  Stejneger's visit, II, 41
Alaska, Gulf of, II, 78
Alaska Peninsula, II, 54:
  mainland, II, 78:
  vegetation, II, 82
Alaskans, I, 96, 97, 98, 99;
  trade with the Chukchis, II, 98
Alavenishkov, Dimitri, I, 235
Albatrosses, II, 23, 75, 108
Alca antiquus, II, 124
Alca arctica, II, 80
Alca cirrata, II, 80
Alca torda Linnaeus, II, 80
Alder, II, 55;
  pointed-leaved, II, 239
Aleksyeev, —, II, 257
```

```
Aleutian Islands, II, 82;
  Alaska Peninsula and, II, 78:
  landfalls of the St. Paul, I, 347:
  mainland of America and, II, 101, 174;
  vegetation, II, 82
Aleuts, I, 148, 275;
  in a baidarka (ill.), I, opp. 149;
  description, II, 96;
  homes on islands or mainland, II, 104;
  language, II, 91;
  man from Unalaska (ill.), I, opp. 304;
  meeting with, II, 90;
  presents received from, II, 102;
  weapons and implements (ills.), I, opp. 304, opp. 305;
  woman from Unalaska (ill.), I, opp. 305
Alexeiev, Luka, I, 235, 242;
  II, 159-160
Alga dentata Raji, II, 27, 28
Alga fontinalis, II, 46
Algae, II, 22;
  Alaskan, II, 46
Algonquian term for water, II, 91
Allen, J. A., II, 263
Allgemeines Polyglotten-Lexicon der Naturgeschichte, II, 85
Almquist, Ernst, II, 260
Alopecurus steinegeri Vasey, II, 179
Alopex lagopus (Linnaeus), II, 139
Ambars, II, 47, 143, 172
Amchitka Island, I, 199, 200
America, II, 3;
  Asiatic connection, I, 4, 6, 29, 328;
     II, 11, 12, 46, 70, 174, 244;
  Asiatic connection, former, II, 99-100;
  Bering's plan to stay in, II, 19;
  mainland conceived as close to Asia (St. Petersburg Acad, of Sci. map, 1758), II, opp. 101;
  mainland distance from Kamchatka, II, 101;
  mainland as discovered by Bering, II, 78;
  mainland reached by the St. Peter, II, 35;
  mainland supposed visible from Bering Island, II, 203;
  mountains compared with Asiatic, II, 54;
  northeastern coast, meaning, II, 10;
  plan of exploration lacking, II, 37
American coast, I, 120, 328
American Geographical Society, II, 70, 254
Americans. See Alaskans;
  Aleuts:
  Natives
Amman, Johann, II, 249
Anadyr River, I, 22, 328;
```

```
II, 12, 18
Anadyrsk, II, 198, 249
Anadyrski Cape, I, 22
Anas arctica, II, 108
Anas arcticus Clus., II, 108
Anas histrionica, II, 23
Anchiugov, Timofei, I, 228, 230, 235, 278;
  II, 153, 167
Anchors lost by the St. Peter, II, 135, 136, 137, 168, 181
Andrews, C. L., I, 311
Andromeda polifolia L., II, 239
Andryevich, V. K., I, 354
Angelica, II, 178, 240
Animals, bones found, II, 44;
  hunting and killing, II, 161;
  Kayak Island, II, 58;
  marine, II, 30
Annahootz, Chief, I, 311
Anowik Island, I, 335
Anser bassanus, II, 108
Antimony, I, 320
Antipin, Mark, I, 224, 282
Antiscorbutic herbs, II, 84, 85, 138, 178
Antropov, Maffei, I, 235
Anuchin, D. G., II, 257
Appendix A, II, 189
Appendix B, II, 242
Apraksin, F. M., I, 8, 11
Archangelica officinalis, II, 178
Archdeacon Stephen Island, I, 112, 113
Archeological Commission, St. Petersburg, I, 354
Arches, natural, on Bering Island, II, 197
Archives, Russian, I, 349, 371
Arctic coast, charting, I, 26, 27;
  exploration, I, 29, 328
Arctic foxes, II, 139, 209.
  See also Blue foxes
Arctostaphylos arctica (L.), II, 239
Ari Kamen, II, 203
Arrows, II, 48, 49, 97, 98
Arshin, I, 98;
  II, 8, 48, 95
Artemey, Semen, I, 282
Artemisia vulgaris L., II, 240
Arteriola, II, 236
Aru, I, 291
Asia, American connection, I, \underline{4}, \underline{6}, \underline{328};
  II, 11, 12, 46, 70, 174;
  American former connection, II, 99-100;
```

```
coast, I, 328;
  Delisle map, II, 71;
  farthest point, II, 19
Asio accipitrinus (Pallas), II, 111
Asio flammeus (Pontoppidan), II, 111
Asterisks, meaning, II, 8
Astronomical day, I, 50, 332;
  II, 33, 35, 107
Atka Island, Chirikov and, I, 329;
  landfall of the St. Peter, I, 168, 275, 338;
     II, 24, 82, 112
Atlantic Ocean, II, 70
Attu Island, I, 307, 329, 347;
  II, 82
Auks, II, 80, 105, 125
Aurelia aurita (Linn.), II, 28
Aurora borealis, II, 207
Avacha Bay, I, <u>36</u>, <u>49</u>, <u>270</u>, <u>271</u>;
  II, 3, 13, 19, 20, 21, 22, 100, 206;
  arrival of Bering, Oct. 6, 1740, I, 34;
  hooker St. Peter enters, I, 256, 264;
     II, 186;
  mistake of the St. Peter concerning approach on Nov. 4, II, 130, 131;
  return of the St. Paul to, I, <u>310</u>, <u>322</u>, <u>348</u>;
  St. Paul in, I, 313
Avacha Volcano, I, 49, 310
Avechin, Vasili, I, 235
Axes, II, 98;
  stone or bone, II, 46
(B), meaning, II, 8
Bachbung, II, 138
Bacillus Welchii, II, 158
Baer, K. E. von, I, 351, 352, 353, 364, 365
Baggage list for each member of the first expedition, I, 235
Baiarkin, Astafei, I, 235
Baidarkas, I, 147, 148, 149, 273, 274, 275, 337, 347;
  Aleut in baidarka (ill.), I, opp. 149;
  Unalaskan in baidarka (ill.), I, opp. 149
Baidars, I, 22, 148, 256;
  II, 12, 186, 222
Baikal, Lake, II, 198
Ball of burned day, II, 53
Ballast, salt water, I, 80
Bancroft, H. H., I, 352, 353, 366
Bannister, H. M., II, 258
Bark, II, 48, 49;
  hats of, II, 102;
  utensils of, II, 48
```

```
Barracks, II, 151, 152, 159
Barrel hoops, II, 120
Barrett-Hamilton, G. E. H., II, 262
Bartolome, Cape, I, 342
Baskets, I, 97, 98, 99, 271, opp. 305 (ill.)
Batas, II, 47
Bauhin, Gaspard, II, 2
Bean, B. A., II, 262
Bean, T. H., II, 80, 81, 259, 262
Bearberries, II, 239
Beards, I, 305;
  II, 104
Beaver Field, II, 214
Beaver Sea, II, 31, 217
Beccabunga, II, 178, 240
Beckmann, Johann, II, ix, 189, 252
Beechey, F. W., I, 369
Beer from cedars (nut pine), I, 262
Beklemishev, —, II, 257
Bellin's map of 1766, II, 101
Berckhan, J. C., II, 91, 247, 249
Berg, L. S., II, 266
Bering, Vitus Ivanovich, II, 10;
  attempt in 1729 to find land east of Kamchatka, II, 100, 135;
  biography, I, 8;
  biography by Steller, II, 155:
  blamed for delays of second expedition, I, 33;
  brought ashore ill at Bering Island, II, 142;
  burial, II, 159:
  complaint on death bed of lack of support, I, 34;
  cross erected in memory of, I, 243, 340;
     II. 159:
  death, I, 230, 278, 340;
     II, 154, 157, 243;
  discovery of land (Mt. St. Elias), I, 92, 93, 271, 332;
  grave on Bering island (ill.), II, opp. 158;
  interview with Steller in March, 1741, II, 3;
  map in his possession, question of, II, 71, opp. 72;
  monument to, in Petropavlovsk (ill.), II, opp. 186;
  offer to Steller to join second expedition, II, 15;
  property and family, I, 329;
  proposal of a second expedition, I, 25;
  rank, I, 31;
  recommended as commander, I, 7:
  remarks to Steller on the discovery of land, II, 34;
  report of first expedition unsatisfactory, I, 25;
  report to Catherine on his first expedition, I, 9, 358, 359, 362;
  sickness, I, 191, 193, 205, 208, 209, 277, 338;
     II, 86, 118;
```

```
signature, with those of his officers—facsimile, I, 39;
  Steller's criticism of and conduct toward, II, 6, 17, 40, 155.
  See also Bering's expeditions:
     Bering's first expedition;
     Bering's second expedition
Bering Glacier, II, 36
Bering Island, II, 4, 5, 82, 131;
  birds and fishes, II, 237;
  climate and earthquakes, II, 205;
  deaths from scurvy, II, 146, 154, 155;
  description by Khitrov, I, 236;
  description by Waxel, I, 278;
  discussion with Bering as to its identity, II, 143;
  distance from Kamchatka, II, 101;
  earthquakes, II, 205;
  expedition's conception of, and of its relations to surroundings as shown by Waxel's chart (ill.), II,
     opp. 229;
  fishes, II, 237, 238;
  geology, II, 193;
  land visible from, II, 202;
  landing of the St. Peter, I, 209, 276, 339;
     II, 136, 137;
  life of the crew of the St. Peter on, I, 233, 276;
     II, 148, 244;
  mistaken for Kamchatka, II, 134;
  name, I, 236, 281:
     II, 134, 191;
  plants and roots, list, with identifications, II, 178, 238;
  position and size, II, 191:
  reconnaissances, II, 152, 153, 167, 168, 169;
  track of the St. Peter on approaching (map, reconstructed), II, 130;
  sea lions and fur seals, II, 224:
  site where wrecked expedition wintered and of grave of Bering (ill.), II, opp. 158;
  size, II, 191;
  size in former times, II, 200:
  Steineger's studies, II, xi;
  Stejneger's surveys in 1882-83 (map), II, opp. 208;
  streams, II, 195, 200, 201, 208;
  topographical and physical description (Appendix A), II, 189;
  topography and geology, II, 193;
  weather and climate, II, 153
Bering River, II, 36
Bering Sea, ice, II, 18
Bering Strait, discovery, I, 5
Bering's Cross, I, 237, 244
Bering's expeditions, account of participants, etc., references, I, 357;
  II, 264;
  later voyages in the region, references, I, 367;
  modern discussions, references, I, 363;
```

```
II. 266:
  non-contemporary accounts and compendiums, references, I, 362;
     II. 265:
  official documents and bibliographies, references, I, 371
Bering's first expedition, 1725-1730, I, 6;
  chart made on, II, 100;
  orders from Peter the Great (Dec. 23, 1724) and reports, I, 7;
  report to Catherine, I, 9;
  report, eastern section of map accompanying; facsimile of Swedish copy (map), I, 14-15;
  results, II, 13;
  return route, I, 20;
  route (map), I, 10;
  route from Okhotsk to Bering Strait and return according to Berkh (map), I, opp. 20;
  sea voyage, I, 19;
  towns passed en route, I, 11;
  turning back, I, 18
Bering's second expedition, advance parties, I, 32;
  chart, with accompanying note, I, 330-348 and opp. 348;
  delays and difficulties, I, 33;
  end, I, 328;
  expenses, I, 33;
  fate of surviving officers, I, 328-329;
  inception, I, 25;
     II, 13;
  instructions from the Admiralty College, secret and public, I, 31;
  land versus sea expedition, I, 27;
  log book of the St. Peter and of the hooker St. Peter, I, 36-269;
  naval preparations, I, 28;
  official order, I, 28;
  pay of participants and rank of officers, I, 31;
  preparation, II, 14;
  preparation for sea voyage, I, 34;
  route, I, 32, opp. 348 (map);
  summary of instructions, I, 29.
  See also Bering:
     Chirikov;
     St. Paul (ship);
     St. Peter (ship)
Berkh, V. N., I, 351, 363, 364, 365;
  II. 100:
  route of Bering's first voyage from Okhotsk to Bering Strait and return, reconstruction (map), I,
     opp. 20
Bernard, J. F., I, 356
Berries, II, 57
Bertholf, E. P., II, 131;
  acknowledgments, I, ix;
  chart of the voyage of Bering and Chirikov, I, opp. 348;
  note to accompany the chart of the voyage of Bering and Chirikov, I, 330-348
Betge, Matis, I, 120, 235;
```

```
II, 21, 144, 147, 148, 149, 170
Betula ermani Cham., II, 239
Betula nana, II, 239
Betula nana L., II, 239
Bibliographical note, I, 349
Bibliography, I, 353;
  II, 251
Bidarkas. See Baidarkas
Bidars. See Baidars
Billings, Joseph, I, 98, 328, 368
Birch, II, 55, 239
Bird Island, I, <u>146</u>, <u>273</u>, <u>337</u>;
  II, 17, 89, 102, 105
Bird's claws and feathers, I, <u>147</u>, <u>148</u>, <u>274</u>;
  II, 92, 95, 102
Birds, II, 23, 50, 81, 106, 112;
  Bering Island, II, 237;
  Kayak Island, II, 59;
  marine, II, 105;
  Steller's book (i.e. Ray's Synopsis), II, 108;
  Steller's drawings, II, 60;
  water birds, II, 80
Birds' eggs, II, 104
Bistort, II, 178;
  Alpine, II, 240
Bitter cress, II, 179
Black Point, Sitkalidak Island, I, 104, 333, 334
Blackberries, II, 239
Blanco, Cape, I, 328
Blizzards, I, 17
Blue foxes, II, vii, 47, 139;
  detailed description of their ways on Bering Island, II, 209;
  habits, II, 212, 213;
  killing on Bering Island, II, 142, 211;
  pranks, II, 141, 146, 211.
  See also Foxes
Blue jay, II, 59, 60
Boats, Aleutian, II, 90, 95;
  American, and the St. Paul, I, 296, 316, 344;
  skin, I, 148, 320.
  See also Baidarkas;
     Baidars
Bobr, II, 168, 217, 245
Bobrovaya Ryechka, II, 147
Bobrovi Valley, II, 175
Bobrovoe More, II, 217
Bobrovoe Pole, II, 147, 214
Bobrovoe Utes, II, 192, 215
Bogdriev, Stepan, I, 201, 281
```

```
Bohea, II, 178, 179
Bohemian earspoons, II, 216
Bolshaya River, I, 16;
  II, 13, 14, 15, 187, 242, 249;
  Bering's second expedition at, Sept., 1740, I, 34;
  freight boats, I, 34, 35
Bolshava zemlva, I, 21, 22, 25, 29;
  reports and instructions, I, 30
Bolsheretsk, I, 16, 266, 325;
  II, 2, 3, 20, 187, 249
Bolton, H. C., II, x
Bones of animals, II, 44
Borshch, I, 238
Bosop, II, 245
Botanical documents, manuscript, II, 58, 84
Botanical list, II, 178
Bourguet, Louis, on the marine origin of mountains, II, 198, 199
Box, II, 52
Brandt, Alexander, on the sea cow, II, 230
Brandt, J. F., on the sea cow, II, 230
Brandy, II, 93, 94, 99, 117, 121, 130
Brazil, sea otters in, II, 31, 32, 218, 219
Bread, II, 160, 161
Britannica, name, II, 85
Brooklime, American, II, 138, 179
Brooks, A. H., II, xi, 8, 82
Broughton, W. R., I, 369
Brunnenkresse, II, 240
Buache, Philippe, I, 361
Buache's map of 1754, II, 19, 72
Büchner, Eugen, I, 350;
  II, opp. 229, 262
Buckwheat mush, I, 308, 318, 347
Buldir Island, I, 199, 201, 339;
  landfall of the St. Peter, I, 201, 275, 339;
  II, 82, 123, 124
Buldirev, Stephen, I, 201, 339
Burhen, Raymond, I, x
Burney, James, I, 363, 370
Burning Volcano, I, 49, 254, 310
Burun, II, 87, 135, 136, 202
Bystra River, I, 17
Cabbage eaters, II, 237
Cahen, Gaston, I, 355
Cakes, II, 160
Calamagrostis, II, 111
Calamagrostis arundinacea (Linnaeus), II, 29
```

Calamagrostis epigejos (L.) Roth, II, 29

```
Calamagrostis langsdorfii Trin., II, 29
Calamagrostis scabra Presl., II, 29
Calendar, I, <u>50</u>, <u>332</u>;
  II, 8, 107
California, I, 312, 314
Callotaria ursina (Linnaeus), II, 224
Campbell, John, I, 362
Canada, II, 25
Canal de Pico, II, 190, 191.
  See also "Channel, The"
Canes galei, II, 64, 117
Canis tundrarum Miller, II, 79
Cannon, I, 110, 128
Cannoneer, II, 146, 150
Canton, II, 25
Cape, II, 36
Card playing, II, 161, 162
Cardamine hirsuta L., II, 138, 179, 240
Cardamine pratensis L., II, 138, 179, 240
Cardamine umbellata Green, II, 138
Cardamines, II, 240
Cardot, J., II, 263
Caribou, II, 44
Caribou horns, II, 53
Cariguebeju, II, 219
Castor and Pollux, II, 116
Catarractes skua, II, 108
Catesby, Mark, II, 59, 60
Catherine I. I. 9:
  Bering's report to, on his first expedition, I, 9
Caves on Bering Island, II, 172, 173, 198
Cedar (Pinus cembra) as remedy for scurvy, I, 262
Celery, II, 240
Cellar discovered on Kayak Island, II, 48, 49, 51
Cepphus columba Pallas, II, 80
Ceronthe, II, 178
Cerorhinca monocerata (Pallas), II, 80
Chamadoxes, II, 163
Chamaecerasi, II, 57
Chamaemorus, II, 239
Chamaenerion angustifolium (L.), II, 178
Chamaerhododendros laurifolio, flore flavo, II, 239
"Channel, The," II, 73, 82, 83, 113, 122, 193, 206, 219, 244, 245
Chaplin, Peter, I, <u>10</u>, <u>11</u>, <u>19</u>, opp. <u>20</u>, <u>351</u>, <u>357</u>, <u>364</u>, <u>367</u>;
  II, 100
Chappe d'Auteroche, Jean, I, 362
Charcoal, II, 176, 178
Charlevoix, P. F. X. de, I, 356
Charr, II, 81
```

```
Chart of the voyage of Bering and Chirikov, I, opp. 348;
  note to accompany the chart, I, 330-348
Chauska Post, I. 20
Chechuev, Michael, I, 235;
  II. 150
Check-List of North American Birds,
  II, 81
Chekalov, Prokofei, I, 235
Chemodan, II, 163
Chentsov, Osip, I, 208, 281
Chernabura Island, I, 337;
  II. 105
Chernishev, Count, I, 22, 357
Chigachiganakh, II, 147
Chiginagak, Mt., I, 113, 335;
  II, 63
Chiginagak Bay, II, 63
Chignik Bay, I, 335
Chikhachev, Lieutenant, I, <u>297</u>, <u>306</u>, <u>308</u>, <u>312</u>, <u>317</u>, <u>324</u>;
  II, 22;
  death, I, 310, 321, 348
Chimaera, II, 66
Chimaera monstrosa Linn., II, 66
Chin piercing, II, 103
Chinese silk, I, 274;
  II. 92
Chinese tobacco (shar log), I, 31, 97, 99, 274, 304, 315
Chiniak, Cape, I, 346
Chirikov, Alexei, I, 7, 8;
  II, 15, 22, 25;
  command of one ship, I, 30;
  command of the St. Paul, I, 283;
  death, I, 310;
  decision to return, I, 297, 317, 324, 344;
  discovery of land (Cape Addington), I, 291, 342;
  fate, I, 328-329;
  instructions to Dementiev, I, 315;
  instructions to Saveley, I, 316, 323;
  landfall at Adak Island, II, 114;
  note on loss of his men, I, 311;
  rank, I, 31;
  report on the voyage of the St. Paul, I, 312-323, 358;
  sickness, I, 306, 308, 311, 322, 324-325, 347, 348;
  supplementary report to the Admiralty College, I, <u>324-327</u>;
  at Yakutsk, I, 13
Chirikov Island, landfall of the St. Peter, I, 111, 112, 272, 335;
  II, 62
Chitina basin, II, 53
Choris, Louis, I, 369
```

```
Christian names, II, 149
Chukchi Cape, I, 30;
  II. 11:
  historical account, II, 104.
  See also Chukotski Cape
Chukchi country, I, 313
Chukchi Peninsula, II, 12, 54
Chukchi Promontory, II, 11, 13, 17, 18, 19;
  conception as extending to the north of and beyond East Cape, II, 11, opp. 101 (map)
Chukchis, I, 18;
  II, 110;
  Cossacks and, I, 21;
  Gvozdev's report, I, 22;
  Melnikov and, I, 30;
  trade with America, II, 98
Chukotski Cape, I, 19, 22.
  See also Chukchi Cape
Chukotski Nos, II, 134
Chulym River, I, 20
Chytrew. See Khitrov
Citellus nebulicola Osgood, II, 79
Civil day, I, 50, 332;
  II, 33, 35, 63, 107
Cladophora glomerata, II, 46
Clay, II, 194
Claytonia, II, 238
Cleare, Cape, I, 333
Cliffs on Bering Island, II, 197, 200
Climate, Alaska and Kamchatka compared, II, 56;
  American, II, 54, 56;
  Bering Island, II, 153, 205
Clothing, shortage, II, 163, 180
Clouds in rapid flight, II, 116
Clusius, Carolus, II, 228
Clusius' "Skua hojeri," II, 108
Cochlearia, II, 84
Cochlearia danica, II, 240
Cochlearia oblongifolia D. C., II, 84
Cochlearia officinalis L., II, 84, 138, 179, 240
Cocks, Richard, I, 1
Codfish, II, 75
Coelopleurum gmelini (D. C.), II, 178, 240
Color of sea water, I, 290, 298, 299, 306, 318
Colymbus (Podiceps), II, 80
Commander Islands, I, 339;
  II, 131;
  flora, II, 29;
  ptarmigan, II, 138;
  publications relating in general to, II, 256;
```

```
seaweed, II, 22
Community of goods, II, 148
Company Land, I, 2, opp. 2, 328;
  II, 18, 19, 244;
  Delisle map, II, 70;
  Gama Land and, II, 73;
  unreality, II, 25
Compass variation, I, 52
Conferva glomerata, II, 46
Conifers, II, 55;
  absence from Alaska Peninsula, II, 83
Conioselinum kamtschaticum Rupr., II, 178, 240
Constantinea Rosa-marina, II, 27
Cook, James, I, 353, 367;
  II, 12, 90, 102;
  on a decoction of pines for scurvy, I, 262;
  on native method of greeting, I, 148;
  on wooden caps of the Aleuts, I, 275
Cooking, in camp, II, 163
Coöperation, lack of, II, 26
Copper, II, 52, 53, 98
Copper (Medni) Island, I, 208, 234, 237, 276;
  II, 82, 126, 129, 131, 174, 184, 204;
  seen from Bering Island (ill.), II, 175
Copper-stained stone, I, <u>97</u>, <u>98</u>, <u>99</u>, <u>271</u>
Cordova, II, 41
Cormorants, I, 291, 306;
  II, 80, 237
Cornish gannet, II, 108
Cornus herbacea, II, 239
Cornus suecica L., II, 58, 239
Coronation Island, I, 291
Corvus corax principalis Ridgway, II, 59
Corvus stelleri, II, 60
Cossacks, II, 21, 22, 148, 149;
  character, II, 99, 100;
  Chukchis and, I, 21;
  Steller's servant, II, 141, 172;
  trade with Americans, II, 99
Cottus scorpius, II, 81
Coville, F. V., II, 262, 263
Cow parsnip, II, 45
Coxe, William, I, 352, 363;
  II, ix, 256
Cranberries, II, 58, 239;
  leaves used for tea, II, 240;
  upland, II, 178, 239
Cress, II, 84, 179
Cross, Cape, I, 292, 342
```

```
Cross, wooden, II, 159
Croton, II, 238
Crowberries, II, 239;
  black, II, 84
Croyère. See Delisle de la Croyère
Crucifers, II, 138
Cryptoglaux tengmalmi (Gmelin), II, 110
Cummings, C. E., II, 263
Currents, I, 308, 322, 332;
  II, 30, 126
Cutting tools, II, 52, 53, 98
Cvanea capillata (Linn.), II, 28
Cvanocitta cristata (Linn.), II, 60
Cvanocitta stelleri, II, 60
Czaplicka, M. A., II, 47
Dagger, II, 47
Dahlgren, E. W., I, <u>365</u>
Dall, W. H., I, 9, 14, 19, 353, 366, 367, 370, 371;
  II, 80, 100, 106, 113, 175, opp. 229, 258, 259, 260
Dampier, William, on manati, II, 229, 236;
  on sea bears (fur seals), II, 245
Danes, II, 89
Danish sea monkey, II, 66
Darafeev, Fedor, I, 235
Dates, II, 8.
  See also Day
Davidov, Ivan, I, 208, 281
Davidson, George, I, 367;
  II, 33, 113;
  Chirikov's lost men, I, 311, 345;
  on the St. Peter's course through Douglas Channel, I, 334, 335
Dawson, G. M., II, 257
Day, civil and astronomical, I, 50, 332;
  II. 33, 35, 63, 107
Dead reckoning. See Reckoning
Deaths, on Bering Island, II, 146, 154, 155;
  on the St. Peter, I, 192, 275, 281-282 (list), 338;
  II. 129
Decorations of the Aleuts, II, 102, 103
Deer, riding on, I, 13, 16
De Gama Land. See Gama Land
Delesseria crassifolia Rupr., II, 28
Delisle, Guillaume, I, 32, 356;
  location of Yezo, I, 3;
  northern hemisphere, section, July, 1714 (map), I, opp. 2
Delisle, J. N., I, <u>32</u>, <u>350</u>, <u>356</u>, <u>357</u>, <u>358</u>, <u>360</u>, <u>361</u>;
  II, 6, 265;
  manuscript map of 1731, I, 358-359;
```

```
II, 70, opp. 72 (ill.)
Delisle de la Croyère, Louis, I, 29, 32, 312;
  II, 5, 6, 22, 71, 242;
  death, I, 311, 322, 348;
  decision on first course to sail. May 4, 1741, I, 38, 284;
  instruments used, I, 365;
  location of Gama Land, I, 312, 332;
  location of Petropavlovsk, I, 36-37;
  location of Vaua, I, 283;
  sickness, I, 308
Dementiev, Avraam, I, 292, 312, 315, 323, 343, 345;
  II, 22:
  Chirikov's written instructions to, I, 315, 345;
  failure to return to the St. Paul, I, 295, 316, 343
Dentalium, II, 143
Dentalium rectius Carpenter, II, 143
Derbi River, I, 13
Dergachev, Ilya, I, 219, 281;
  II, 146, 150
Dikaya Bay, II, 173, 197
Dikyi Mys, II, 197
Diomede Islands, II, 98
Diomedea albatrus, II, 75
Diomedea exulans, II, 23
Dippers (hats), I, 305
Divers, II, 80, 124;
  black-and-white, II, 106
Dixon, George, I, 368
Dixon's Entrance, I, 342
Dobbs, Arthur, II, 265
Dobell, Peter, I, 369
Dock, II, 84
Dogfish, II, 59
Dolgoruki, Prince, I, 8;
  II. 133
Dolphins, II, 63, 64
Doshcheniki, I, 11
Douglas, Mt., I, 298, 346
Douglas Channel, I, 334, 335
Drift ice, II, 206;
  sea otters on, II, 219
Driftwood, I, 83, 87, 88, 94, 211, 279, 290;
  II, 105, 138, 144, 162, 207, 235, 240
Drunkenness, II, 20;
  Steller's, II, 4
Ducks, I, 290, 291, 292, 298, 300, 301, 302, 317;
  II, 23, 80
Dugong, II, 139
Du Halde, J. B., I, 362
```

```
Dutch discoveries, II, 18
Dutch East India Company, efforts to find El Dorado, I, 2
Dutch mile, II, 8, 22
Dwelling discovered on Kayak Island, II, 52
Dybowski, B. I., II, 257, 260
Eagles, II, 237
Earpicks, II, 216
Earthquakes on Bering Island, II, 172, 198, 205, 207
East Cape, I, 19, 21, 25;
  II, 11
Edgecumbe, Cape, I, 292, 342
Edward, Cape, I, 292, 343, 345
Efintsov, Prokofei, I, 230, 282
Egermann, —, II, 257
Ekaterinburg, II, 40
Ekelöf, J. A., II, 10
Elagin, Ivan, I, 297, 312, 317, 324, 348;
  II. 22:
  commendation and promotion, I, 322;
  manuscript map of Petropavlovsk in 1740, facsimile (map), I, opp. 34
Elias. See Kayak Island;
  St. Elias, Cape
Elizabeth, Cape, I, 298, 346
Elizabeth, Empress, II, 187
Emberiza nivalis, II, 81
Emelianov, Ivan, I, 219, 281
Emmons, G. T., on loss of Chirikov's men, I, 311
Empetrum, II, 239
Empetrum nigrum L., II, 57, 58, 84, 239
Entale, II, 143
Epanchin, See Turinsk
Epilobium angustifolium (L.), II, 178, 240
Errors in longitude, I, 210, 256, 276, 308, 322, 332;
  II, 30, 107, 122, 126, 128
Eselberg. See Hesselberg
Eskimos of Greenland, II, 96
Eudoxia Islands, I, 113
Eumetopias jubata (Schreber), II, 62, 177
Eumetopias stelleri (Lesson), II, 62
Evans, A, W., II, 263
Evreinov, Ivan, death, I, 7;
  mission from Peter the Great, I, 6;
     II. 13
Expeditions, minor, I, 357
Explanatory note, II, 8
Exploration, lack of plan, II, 37
Eye shades, II, 102
```

```
Face, holes pierced in, II, 103
Face paint, II, 92, 102
Fadiev, Sidor, I, 295, 316
Fair weather, Mt., I, 297, 318, 346
Falco, I, 318
Falco islandus Brünnich, II, 214
Falcon feathers, II, 92, 102
Fallen, II, 236
Fallklappe, II, 236
Fathom, II, 8, 194
Fedorov, Evdokim, I, 326
Fedrowiz, Secretary, II, 249
Fedtschenko, Boris, II, 29, 58, 179, 264
Filipendula kamtschatica (Pallas), II, 240
Finsch, O., II, 259
Fir trees, I, 291, 314
Fire, on one of the Shumagin Islands, I, 141, 142;
  II, 77
Fire drill, II, 45
Fire-making apparatus, II, 45, 46, 49
Fireplace, I, 96, 98, 99, 145, 271, 273;
  II, 44, 45
Fireweed, purple, II, 178, 240
Fischer, J. E., I, <u>29</u>, <u>353</u>, <u>354</u>;
  II, vii, ix, 9, 246, 247
Fish, II, 81;
  Alaska, II, 56;
  Bering Island, II, 237, 238;
  dried, II, 44;
  smoked, II, 48, 49
Fish nets, II, 48
Fistula ani, II, 158
Flatulence, II, 160
Floods on Bering Island, II, 207
Flour, II, 160
Flycatchers, II, 81
Fog, II, 123, 124, 127;
  Bering Island and, II, 194, 195
Foggy Island. See Tumannoi Island
Fonte, Admiral de, I, 360-361;
  II. 265.
  See also Fuentes
Food, Bering Island, I, 238, 279;
  II, 147, 148, 150, 160, 161;
  hooker St. Peter's supplies, II, 182;
  on the St. Paul, I, 318, 319, 347;
  on the St. Peter, I, 76;
  shortage, I, 276
Footnotes, treatment of, II, 8
```

```
Forests, II, 47, 55
Forster, J. R., I, 363
Fortune (ship), I, 16, opp. 20
Fountain moss, II, 45
Four Mountains, Islands of, I, 302, 319, 346
Fox skins, II, 147
Fox tail, II, 53
Fox trap, II, 143, 144
Foxes, I, 96, 99;
  II, 99, 212;
  Arctic, II, 139, 209;
  black and red, II, 59, 79;
  blue, II, 47.
  See also Blue foxes
Fratercula arctica (Linnaeus), II, 108
Fratercula corniculata (Naumann), II, 80, 108
Fritillaria kamtschatcensis (L.), II, 178, 240
Froidevaux, Henri, I, 361
Fruits, II, 57
Fuci membranacei calvciformes, II, 27, 28
Fucus clavae effigie, II, 27, 28
Fucus evanescens, II, 22, 27
Fucus lapathi sanguinei foliis Tournef., II, 27, 28
Fucus vesiculosus Linnaeus, II, 22
Fuentes, Bartolomé de, I, 356, 361
Fulmars, I, 302;
  II, 105
Fulmarus glacialis (Linnaeus), II, 105
Fulmarus rodgersi, II, 109
Fumaria cucularia, II, 238
Funston, Frederick, II, 57, 58, 262
Fur seals, II, 63, 169, 176, 224;
  drawing of an individual by Waxel (ill.), II, opp. 229.
  See also Seals
(G), meaning, II, 8
Gabriel (ship). See St. Gabriel
Gadus macrocephalus Tilesius, II, 75
Gadus morrhua Linnaeus, II, 75
Gallois, Lucien, II, xi, 70, 71
Gama, Juan de, I, \underline{2}, opp. \underline{2};
  II, 19, 71
Gama Land, I, 3;
  II, 18, 19, 72;
  Bering's search for in the St. Peter, I, <u>55</u>, <u>58</u>, <u>67</u>, <u>332</u>;
  Chirikov's search for in the St. Paul, I, 284;
  Company Land and, II, 73;
  location, I, 71, 312;
  non-existence, I, <u>328</u>, <u>332</u>;
```

```
officers' answer to Steller, about, II, 69, 70;
  search for, I, 313, 332
Gambling, II, 161, 162
Gannet, II, 108
Gardebol. See Hartepol
Gas gangrene, II, 158
Gavan Lake, II, 201
Gavanskoe Ozero, II, 201, 202
Gavia (Urinator), II, 80
Gebert, O. C., II, xi
Gentiana, II, 84, 88
Gentiana acuta Michx., II, 85
Gentiana frigida, II, 85
Geodesists, I, 7, 31, 32
Geology of Bering Island, II, 193;
  of Kayak Island, II, 57
George, Nicholas, II, xi
Gerasimov, A., II, 262
Gerfalcons, II, 213-214
German mile, I, 49;
  II, 8, 11, 22, 53, 101, 184
Gesner's sea monkey, II, 64, 65, 66
Gibbs, George, I, 370
Gilbert, C. H., II, 263
Gladkovskaya Bay, II, 150
Glass beads, II, 92
Glupyshi, II, 105
Gmelin, Johann Friedrich, II, 28
Gmelin, Johann Georg, I, 29, 351, 360;
  II, 2, 5, 251;
  life and works, brief account, II, 242;
  relations with Steller, II, 246;
  Steller's letter to, about the voyage (Appendix B), II, 242;
  Steller's letters to, II, 256
Gmelin, Otto, II, 242, 251, 256, 265
Gmelin, Samuel Gottlieb, II, 27, 28, 67
Gmelina, generic name, II, 246
Gold islands, I, 2, 355
Golder, F. A., I, 349, 357, 359, 367, 371;
  II, ix, 65;
  biographical note on Steller, I, 1;
  "Guide to Materials," II, 72;
  plants collected, II, 85;
  preface to Steller's journal, II, vii;
  "Russian Expansion," II, 70, 72
Golets, II, 81
Golovin, Nikolai, proposal of sea expedition from Russia to Kamchatka, I, 27
Goose grass, II, 240
Gorbea River, I, 13
```

```
Gorelaya (Burning) Volcano, I, 49
Gorin, calker, I, 295
Gorlanov, student, II, 247
Graaf's map, II, 19
Gradmann, Robert, II, 243, 265
Gramen paniculatum, II, 102
Gramen paniculatum arundinaceum, II, 29
Granite on Bering Island, II, 196
Grass, decorations of, II, 102;
  floating, I, 297, 301, 306, 318, 321;
  roots stuffed in the nose, I, 305, 320;
  sea, I, 289, 321.
  See also Sweet grass
Grass mat (ill.), I, opp. 305
Gray, Asa, II, 260
Graywacke, II, 57, 79
Great Sitkin Island, I, 168, 275, 338;
  volcano on, II, 112, 113
Grebnitskii, N. A., II, 257, 258
Greely, A. W., I, 361, 362, 367
Greenland, II, 96
Greenland pigeons, II, 80, 105
Grinnell, Joseph, II, 264
Grisola, II, 81
Guillemard, F. H. H., I, <u>370</u>;
  II, 257
Gulls, I, 290, 292, 298, 300, 301, 302, 318;
  II, 23, 32, 105, 108, 109;
  black gull, II, 75;
  river gulls, II, 111;
  various kinds, II, 80;
  Wayel, II, 109
Gunfire, I, <u>147</u>, <u>148</u>, <u>274</u>;
  II, 94
Gvozdev, M. S., I, 351, 357;
  II, 12;
  voyage to America in 1732, I, 21
Haematopus bachmani (Audubon), II, 105
Hail, II, 121, 122, 123
Hair seals, II, 30, 59, 63.
  See also Seals
Haliaeetus leucocephalus alascanus Townsend, II, 237
Haliaeetus leucocephalus (Linnaeus), II, 237
Hallager, Morten, I, 363
Harbor of St. Peter and St. Paul. See Petropavlovsk
Harlequin duck, II, 23
Harriman Alaska Expedition, II, 48, 49, 67, 81
Harris, John, I, 362
```

```
Hartepol (Gardebol Herdebol), the assayer, I, 320;
  II, 40
Hats, wooden, I, 149, 274, 275, 305, 320;
  II, 102, 103;
  specimen (ill.), I, opp. 304
Hawk, I, 318
Hawser, II, 89
Hazy Islands, I, 292, 342
Head winds on the St. Peter along 53rd parallel, I, 127;
  II, 67, 69
Heeres, J. E., I, 355
Helleborus trifolius, II, 238
Hemilepidotus hemilepidotus (Tilesius), II, 62, 81
Heracleum lanatum Michx., II, 45, 178, 239
Heracleum sphondylium, II, 45
Herba britannica, name, II, 85
Herbs, II, 86.
  See also Antiscorbutic herbs;
     Plants
Herdebol. See Hartepol
Hernández, Francisco, II, 228, 232
Hesselberg, Andreas, I, 312;
  II, 21, 115
  death, I, 226, 282;
     II, 154
Heuchera, II, 238
Hinchinbrook, Cape, I, 98, 100, 333
Histrionicus histrionicus, II, 23
Hitchcock, A. S., II, 29
Hodge, F. W., II, xi, 90, 91, 96, 98
Holmberg, H. J., I, 370
Homann, J. B., I, 3, 314;
  II, 25
Hondo, II, 14
Hooker St. Peter, arrival at Petropavlovsk, I, 257, 280, 341;
  attempt to reach Okhotsk, I, 263, 280;
  beginning of construction, I, 234, 278, 341;
     II, 177;
  crowded quarters, II, 183;
  decision at consultation on Sept. 4, 1742, I, 266;
  decision to build, I, 233, 278;
     II, 174, 175;
  departure from Bering Island homeward, I, 243, 280, 341;
     II, 183;
  dimensions, I, 239, 240, 278, 341;
     II, 181;
  final return to Petropavlovsk, I, 267, 280;
  launching, I, 239, 240, 280, 341;
     II, 181, 182;
```

```
leak, I, 245, 258, 266, 280, 341;
     II, 185;
  log book, I, 239-269;
  preparations for sailing, I, 241, 279;
     II, 181;
  supplies, II, 182
Hoops on barrels, II, 120
Howe, M. A., II, 27, 28, 46
Hoyt, Sam, I, x
Huckleberries, II, 239
Hudson Strait, I, 314
Huts, building for winter quarters on Bering Island, II, 138, 142;
  Kayak Island, I, 97, 98, 99, 271;
  Unalaska (ill.), I, opp. 305;
  underground native, II, 105
Hydrodamalis gigas, II, 139
Hydrolapathum sanguineum (L.) Stackh, II, 28
Hylocichla guttata (Pallas), II, 81
Ice, Bering Sea, II, 18;
  Kamchatka coast, II, 17
Icva, II, 219
Ieso. See Yezo
Ignes lambentes, II, 116
Images, ivory, I, 149, 274-275, 305
Impassable Rock, II, 192
Initial signatures, meaning, II, 8
Instructions, secret and public, I, 31
Irkutsk, I, 12, 355;
  II, 2, 3, 4, 248
Iron, II, 49, 52, 53, 97, 143, 144;
  arrow points, II, 98;
  kettle, II, 103;
  ore, American aborigenes and, II, 98
Islands of Four Mountains, I, 302, 319, 346
Isnard, Albert, I, 361
Isopa Cape, I, 49, 310;
  II, 130, 131
Iturup, II, 73
Ivanov, Alexei, I, 235, 281;
  exploration of Bering Island, I, 233, 237;
     II, 168, 173;
  habitation on Bering Island, I, 215;
     II, 146, 159;
  search for anchors, I, 234;
  Waxel's report sent by, I, 270, 281
Ivanov, Gulakhition, I, 235
Ivanov's (Alexei) stan, II, 192
Ivonik, Ignatius, I, 235
```

```
Izmailov, Grigori, I, 235
Izmailov, Mikhaelo, I, 12
(J), meaning, II, 8
Jacob's mussel, II, 44
Jansen, Nils, I, 212, 281;
  II, 21
Japan, I, 26, 328;
  on Delisle map, II, 71;
  Spanberg's voyages to, II, 2, 14
Jefferys, Thomas, I, 359;
  II, 11, 71, 91, 101
Jelly fishes, II, 28
Jiva, II, 219
Jochelson, Waldemar, I, 370;
  II, 96
John of Ghent gull, II, 108
Jordan, D. S., II, 224, 263
Journal, use of the word, I, 36
Journal of the St. Paul, I, 283-311, 358;
  facsimile of a page (ill.), I, opp. 290
Journal of G. W. Steller. See Steller's journal
Juan de Gama Land. See Gama Land
Juan Fernandez Island, II, 229, 236
Julius, Albertus, II, 209
Juniper, II, 239
Kachikov, Osip, I, 308
Kaempfer, Engelbert, I, 356
Kaigorodal, Grigori, I, 235
Kalodin, Dimitri, I, 235
Kamchadals, I, 17, 256;
  diet, II, 104;
  grass used as food, II, 45;
  method of catching the starik, II, 125;
  origin of American natives and, II, 46
Kamchatka, II, viii, 1, 10;
  Bering Island mistaken for, by the St. Peter, I, 208, 276, 339;
     II, 133;
  climate, II, 56;
  coastal ice, II, 17;
  discovery, I, 4;
  flood of 1738, II, 207;
  harsh treatment of natives, II, 13;
  instructions about, for Bering's second expedition, I, 29;
  Luzhin and Evreinov in, I, 6;
     II. 13:
  natives, I, 17;
  sea otters, II, 31, 215;
```

```
sighted from the hooker St. Peter, I, 247;
  snow, II, 206;
  Steller in, II, 2:
  supposed sight of, from Bering Island, II, 204;
  survey of southern part, I, 20
Kamchatka Cape, Gyozdev's expedition, I, 22
Kamchatka Peninsula, II, 54
Kamchatka River, II, 127, 128, 206, 244;
  Bering's first voyage from, I, 18;
  Gvozdev's expedition, I, 22
Kamchatkan sea beaver, II, 31
Kamenushka, II, 23
Kapustnik, II, 237
Karaga, II, 83
Karaginski Island, I, 26
Kasha, I, 308, 318, 347
Katalla, II, 41
Kattch, II, 45
Kayak (St. Elias) Island, I, <u>96</u>, <u>98</u>, <u>271</u>, <u>332</u>;
  II, 17;
  departure from, I, 97;
     II, 60;
  from the southeast (ill.), II, opp. 44;
  geology, II, 57;
  Khitrov's sketch map (ill.), II, 42;
  landfall by the St. Peter, I, 97, 271, 332;
     II, 35, 36;
  modern map, II, 43;
  physical geography, summary, II, 55;
  report on, from Khitrov's journal, I, 99;
  rock (mountain) extending into the sea, II, 49;
  rock fall on western shore, II, opp. 45 (ill.), 49;
  Stejneger's visit to, II, 41;
  Steller's route on, identification, II, 41;
  watering place, II, 41, opp. 45 (ills.);
  western shore seen from the west (ill.), II, opp. 44
Keeler, C. A., II, 81, 264
Kenai Peninsula, I, 298, 318, 346;
  II, 44
Kestrel, I, 318
Khakhalcha, I, 309
Kharitonov, Nikita, I, 193, 281;
  II, 120
Khitrov, Sofron, I, 235, 312;
  II, 21, 61, 128;
  on Bering Island, II, 133, 145, 151;
  description of Bering Island, I, 236;
  feeling against, II, 152;
  journal, I, 211;
```

```
Kayak Island, exploration, I, 96;
     II, 37;
  Kayak Island, report, I, 98, 99, 271, 332;
     II, 52;
  Kayak Island, sketch map, I, 99;
     II, 42 (ill.);
  log book of the St. Peter, I, 36, 358;
  log book of St. Peter, facsimile of page, I, opp. 148;
  misadventures and mismanagement, II, 20, 88, 89, 113, 125;
  mistake about Kamchatka, II, 133;
  Nagai Island, I, 141, 142;
     II, 87;
  promotion in 1753, I, 329;
  Shumagin Islands, I, 141, 142, 273, 336;
   II, 87, 89;
  Shumagin Islands, facsimile of map of, I, opp. 148;
     II, 76;
  sickness, I, 226, 229, 277;
     II, 152;
  statement of condition of St. Peter on Bering Island, I, 231, 232;
  Steller's criticism, II, 20, 88, 152, 243, and passim;
  Wingham Island, I, 96
Khitrov, Cape, II, 194
Khlynov, II, 48
Khotyaintsov, Nikita, I, <u>120</u>, <u>230</u>, <u>282</u>;
  II, 21, 155, 159
Kincaid, J., II, 85
Kirensk Post, II, 14, 15, 248
Kiselev (Kisselov), Alexei, I, 192, 281;
  II, 119
Kishinouye, K., II, 263
Kiska Island, II, 82, 106;
  landfall of the St. Peter, I, 199, 275, 339;
     II, 121, 124;
  St. Paul's approach, I, 347
Kisselov. See Kiselev
Kitova Ryechka, II, 192, 214
Kittiwake, II, 111
Kittlitz, F. H. von, I, 370
Kjellman, F. R., II, 22, 259, 260, 261
Klementev, Alexei, I, 230, 282
Kletsandek Creek, II, 53
Klinckofström, Baron, I, 15
Klipp-ente, II, 23
Klykov, M. A., II, 257
Knives, I, 304;
  II, 49, 51, 52, 97, 98;
  native (Unalaska) (ills.), I, opp. 305;
  palma, II, 47 (with ill.), 142
```

```
Kodiak Island, I, 334;
  II. 106
Kolessov, commander of Kamchatka, II, 20
Kolyma River, I, 19, 20, 25, 29, 328
Kolyuchin Island, I, 328
Komandor Bay, II, 132, 200, 226, 240;
  site where wrecked expedition wintered (ill.), II, opp. 158
Konavalov, Arkhip, I, 235
Korovin Volcano, II, 113
Koryak interpreter, II, 92, 93, 94
Koryaks, I, 18;
  II, 20
Koryatskaya Volcano, I, 49
Koshloki, II, 220
Koslov, Fedor, I, 7
Kostenko, N. M., II, xi
Kot, II, 245
Kotzebue, Otto von, I, 369
Kotzebue Sound, II, 144
Kozelskaya Volcano, I, 49
Kozirevski, Ivan, II, 13
Kozlova Ryechka, II, 214
Kozlovo Pole, II, 176, 214
Kransnoi, Andrei, I, 235
Krasheninnikov, S. P., I, 29, 351, 360, 363;
  II, 28, 91, 99, 100, 209, 222, 265
Krasilnikov, Andrei, I, 32
Krasnaya ryba, II, 48
Krasnoyarsk, II, 3, 242
Kronotski, Cape, I, 247;
  II, 143, 154, 169, 185, 186
Kronotski, Gulf of, II, 134
Kruber, A. A., II, 266
Krusenstern, A. J. von, I, 353, 369
Kuklanka, II, 125
Kukushkin, Maffei, I, 235;
  II, 149
Kuleksa, Dimitri, I, 235
Kuliki, I, 298
Kunashiri, II, 73
Kurile Islands, II, 84, 90, 91;
  confused with Semichi Islands, II, 126, 127;
  discovery, I, 4;
  flood of 1738, II, 207;
  Luzhin and Evreinov among, I, 6;
     II, 13;
  sea-otter hunting, II, 222;
  sea otters, II, 32, 126, 215;
  Spanberg's voyage to, II, 14;
```

```
Steller's exploration, II, 3;
  Vries and, I, 2;
     II, 18
Kurile tea, II, 239, 240
Kurils (tribe), I, 17
Kutakhshu, II, 178, 240
Kuznetsov, E. V., I, 354
Labrador tea, II, 239
Lagopus, II, 209
Lagopus lagopus (Linnaeus), II, 81
Lagopus ridgwayi Steineger, II, 138
Lagotis Gärtner, II, 246
Lagotis glauca var. gmelini (Cham. et Schlecht.), II, 246
Lagunov, Ivan, I, 230, 282;
  II, 21, 155
Lahontan, A. L. de, II, 91
Lake River, II, 202
Lakes on Bering Island, II, 195, 201, 202
Lamna cornubica (Gmelin), II, 59, 140
Lamuts, I, 16
Lances, II, 98
Land, first sighted by the St. Peter, July 16, I, 93, 332;
  II, 26, 33;
  imaginary sight from St. Peter on Aug. 18 and 19, II, 69, 73, 74;
  nearness according to Steller, II, 27, 30, 32;
  nearness evidenced by west winds, II, 68, 108, 126;
  sighted on Sept. 24, II, 24
Langsdorff, G. H. von, I, 369
Language of the Aleuts, II, 91
Lapathum, II, 86
Lapathum folio cubitali, II, 84
Lapérouse, J. F. de G., I, 353, 368
Lapis manati, II, 236
Lappo-Danilevski, Professor, I, x
"Large country." See Bolshaya zemlya
Lari, II, 23
Larus glaucescens Naumann, II, 75, 109
Larus marinus Linnaeus, II, 109
Latax lutris (Linn.), II, 32
Lau, assistant surgeon, II, 22
Lauridsen, Peter, I, 352, 353, 366;
  II, 71, 113
Lazukov, Alexei, I, 235
Leak of the hooker St. Peter, I, 245, 258, 266, 280, 341;
  II. 185
Leathern knapsacks, II, 163
Lécluse, Charles de, II, 228
Ledum, II, 239
```

```
Ledum palustre L., II, 239
Lena River, I, 13
Leningrad. See Petrograd;
  St. Petersburg
Lepekhin, Thomas, I, 235;
  II, 40
Lettre d'un officier de la marine russienne, I, 362;
  II, 6, 265
Leupe, P. A., I, 355
Levashev, Ensign, I, 310
Library of Congress, I, 353, 358;
  II, 254
Lice, II, 243
Lighthouse (Mayachni) Cape, I, 49;
  II, 130
Lilies, Kamchatkan brown, II, 240;
  Saranna, II, 178
Lilljeborg, W., II, 261
Lime in water, II, 77
Linnaeus, Carolus, "Critica botanica," II, 246;
  "Fauna suecica," II, 28;
  "Systema naturae," II, 28
Linné, Karl von, II, 246.
  See also Linnaeus, Carolus
Liquor, I, <u>18</u>, <u>147</u>, <u>148</u>, <u>274</u>;
  II. 48
Lisianski Strait, I, 293, 345, 346
Lissonkovaya Bay, II, 192, 201, 226
Listvennik, I, 18
Litvinov, Mr., II, 58
Lodiya (boat), I, 16
Log book of the hooker St. Peter, I, 239-269
Log book of the St. Paul, I, 283, 330, 358.
  See also Journal of the St. Paul
Log book of the St. Peter, I, 36-239, 358;
  arrangement of columns, I, opp. 52;
  facsimile of a page, I, opp. 52;
  facsimile of a page kept by Khitrov, I, opp. 148;
  method of keeping, I, 50, 332;
  several copies, differences, etc., I, 36;
  symbols, meaning, I, 50
Longitude, errors in, I, 210, 256, 276, 308, 322, 332;
  II, 30, 107, 122, 126, 128
Lonicera coerulea L., II, 57
Lopatka, Cape, II, 11, 13, 18, 127, 134, 206
Lower Kamchatka Post, I, 17;
  II, 3, 249
Lucas, F. A., II, 261, 262
Ludolf, Professor, II, 1
```

```
Lukoshka, II, 48
Lunda cirrhata Pallas, II, 80
Lutris Lin., II, 31, 214
Luzhin, Fedor, I, 7;
  II. 13:
  mission from Peter the Great, I, 6
Lycopodium rupestre, II, 238
Lyesnaya Ryechka, II, 147, 150, 169, 169-170, 192
Maak, R., II, 47
Mackerel sharks, II, 59
Macrocystis pyrifera (Turner), II, 49
Magpies, II, 59
Maikov, L. N., I, 358
Mainland, II, 78;
  reasons for not landing on, II, 53.
  See also America
Makoai, II, 140
Makovska, I, 12
Maldive Islands, II, 25
Malma, II, 81
Maltsan, Ivan, I, 235;
  II, 149
Manatee (tropical), II, 139, 229, 236
Manati (northern sea cow), II, 139, 140, 228;
  dried and salted meat, II, 182;
  fat, II, 161.
  See also Sea cows
Manati, Cape, I, 236, 244, 278;
  II, 184, opp. 195 (ill.)
Manuscript sources, I, 349;
  II, 253, 264
Map makers, II, 10, 25
Marcasites, II, 57
Marggraf, Georg, II, 31, 32, 218, 219
Marine animals, as indication of near land, II, 30
Markham, C. R., II, 10
Marmots, II, 79
Martes, II, 99
Martin, G. C., II, 57
Masefield, John, II, 229, 236
Mayachni Cape, I, 49
Mayak, II, 130
Measures and weights, II, 8
Medical discussion of Bering's death, II, 158
Medicines, II, 85, 178
Medni Island. See Copper Island
Mednoi Ostrov, II, 204.
  See also Copper Island
```

```
Medvyedki, II, 220
Meeraff, II, 66
Meereiche, II, 22
Megalestri skua (Bruennich), II, 108
Megalocottus platycephalus (Pallas), II, 62
Melnikov, Afanasi, I, 30
Mercator, Gerardus, II, 10
Mergus, II, 106
Merriam, C. H., II, x, 139
Meriensia maritima (L.), II, 178, 240
Messerschmidt, Brigitta, II, 2
Mezhov, V. I., I, 352, 354
Michagatka, II, 80
Michelson, T., II, 47
Middendorff, A. T. von, I, 369;
  II, opp. 229
Mile, German and other, I, 49;
  II, 8, 11, 22, 53, 101, 184
Miller, J. E., II, 255
Miller, Walter, II, 255
Mimulus luteus, II, 238
Mineral resources, II, 40, 57
Ministry of Marine, Paris, I, 350.
  See also Service Hydrographique de la Marine
Ministry of Marine, Petrograd, archives, I, 371;
  manuscripts, I, 349
Mirror, II, 92
Mojave (ship), II, 41
Monkey story of Albertus Julius, II, 209
Montague Island, I, 100, 333
Montessus de Ballore, F. de, II, 205
Moozemleck River, I, 314
Morozewicz, J., II, 175, 258
Morskaya kapusta, II, 237
Morskava korova, II, 227
Morskaya svinya, II, 64
Morskoi kot, II, 245
Morskoi Sbornik, I, 353, 357
Morskoi volk, II, 140
Mosimont, II, 207
Mouflon, II, 207
Mountain ash, II, 239
Mountains, I, 293, 297, 303, 305, 318, 319, 321;
  American and Asiatic compared, II, 54;
  Bering Island, II, 194;
  marine origin, II, 198, 199;
  seen from Bering Island in the north-east, II, 173, 174;
  sighted on the St. Peter, July 16, II, 33
Muller, Frederik, II, 10
```

```
Müller, G. F., I, 29, 351, 352, 359;
  II, x, 2, 14, 71, 91, 101, 113, 190, 242, 247, 249
Murie, James, II, 230
Murrelet, II, 124
Murres, I, 291;
  II, 80
Mus citillus, II, 79
Muscicapa guttata, II, 81
Mussels, II, 44
Myiochanes richardsoni (Swainson), II, 81
Myoxocephalus scorpius (Linnaeus), II, 81
Mytilus californianus Conrad, II, 44
Nachod, Oskar, I, 355
Nadezhda (ship), I, 49
Nagai Island, I, 142, 336;
  II, 17, 75, 77, 82, 87, 105;
  Steller's visit, II, 77
Names of members of the expedition, I, 235, 281, 321
Nartov, A. K., I, 358
Nasturtium officinale, II, 240
Nasturtium palustre (Leysser), II, 240
Nasturtiums, II, 138
Natives (American), Alaskans, I, 96, 97, 98, 99, 272;
  Aleuts, I, 148, 275;
     II, 90, 96;
  attempt to detain interpreter, I, 147, 148, 274;
  first meeting with, I, <u>147</u>, <u>273</u>, <u>303</u>, <u>320</u>, <u>337</u>, <u>347</u>;
     II, 52, 90:
  greeting by shouts, I, 147, 148, 273;
     II, 90, 93;
  origin similar to Kamchadals, II, 46:
  report on bringing them to St. Petersburg, I, 325-326;
  signs of, found by Steller, II, 44.
  See also Aleuts:
     Tlingits
Ne Obkhodimyi Utes, II, 192, 197, 215
Near Island, I, 142, 336;
  II, 75, 89
Nebaranov, Ivan, I, 209, 281;
  II. 136, 159
Needles, I, 304, 315;
  thread and, II, 103
Nelson, E. W., II, 261
Nephritox, II, 158
Nepropusk, II, 192
Nereocystis lutkeanus Mertens, II, 67
Nereocystis priapus (Gmelin), II, 27, 48, 67
Nerka, II, 48
```

```
Nettles, II, 48;
  sea, II, 28
Neue Nordische Beyträge, I, 360;
  II, vii, x, 255, 256;
  Pallas' map, II, 202, 203
New Denmark, II, 96
New Russia, I, 281
Newton, Alfred, II, 23, 109
Nibi, II, 91
Nichi, II, 91
Nikiforov, Stepan, I, 235
Nikolski, II, 201, 205
Nizhegorodok, Vasili, I, 310
Nordenskiöld, A. E., I, 366, 370;
  II, 10, 256, 257, 260
North Pacific Ocean, extent of knowledge at beginning of eighteenth century, I, 1, opp. 2 (Delisle map
     of 1714);
  navigators, I, 353;
  references on knowledge of, prior to Bering, I, 355;
  Russia's work in charting coasts, I, 4
North Pacific region, map by the St. Petersburg Academy of Sciences, 1758, showing results of
     Bering's two expeditions, II, opp. 101
Northeast passage, I, 328
Northern Cape, Bering Island, II, 192
Nos, II, 36, 134
Nose, piercing, II, 103
Nosok, II, 177
Novaya Zemlya, I, 328
Novgorod, Archbishop of, II, 1
Nuchek, II, 52
Nuremberg map makers, II, 25
Nyctea nyctea (Linnaeus), II, 111
Nystad, Peace of, I, 6
Ob River, I, 12, 355
Ocean Cape, I, 346
Odonthalia sp., II, 27
Odonthalia aleutica (Mart.), II, 27
Odonthalia kamtschatica I. G. Ag., II, 27
Officers, behavior to Steller, II, 23, 24, 26;
  criticized by Steller, II, 157;
  haughtiness, II, 99;
  rank and pay, I, 31
Ohlöffel, II, 216
Okalee Channel, II, 36
Okhota River, I, 35;
  II. 20
Okhotsk, I, 13;
  attempt of the hooker St. Peter to reach, I, 263, 280;
```

```
II. 187:
  Chirikov and, I, 280, 325, 329;
  departure of second expedition, June, 1740, I, 34;
  miscarriage of plans for second expedition, I, 32;
  Pisarev and, I, 28, 32;
  shipbuilding, I, 34;
  ships for the second expedition, I, 30, 32;
  Spanberg and, II, 14;
  Steller at, II, 2, 3
Okhotsk (galiot), I, 310;
  II, 187
Okhotsk, Sea of, II, 28
Okulov, Ivan, I, 235, 281;
  II, 169
Oladi, II, 160
Olkhon Island, II, 198
Olor columbianus (Ord), II, 80
Olson, J. E., I, 366
Olyutora, II, 18, 100, 154, 214
Olyutorsk, II, 154
Ommaney, Cape, I, 292, 314, 342
Omont, H., I, 361
Oncorhynchus nerka (Walbaum), II, 48
Osgood, W. H., II, 224, 264
Ostrovnoi Mys, II, 201
Ostvaks, I. 12
Otter Strait, I, 337
Otters. See Sea otters
Ovens, II, 160, 161, 181
Ovis musimon and nivicola, II, 207
Ovtsin, Dimitri, I, 235;
  II, 133, 136;
  counterstatement on condition of St. Peter on Bering Island, I, 231;
  rank in 1757, I, 329
Ovtsin, Nikita, I, 223, 282
Owls, II, 110, 111, 125
Oxycoccos, II, 58
Ozernaya River, II, 202, 208
Pacific Ocean. See North Pacific Ocean
Paddles, II, 53, 96
Painting the face, II, 92
Pallas, P. S., I, 353, 360;
  II, 8, 9, 21, 252, and passim;
  map in Vol. 1 of Neue Nordische Beyträge, II, 202, 203;
  omission of Steller's statement as to American mainland, II, 101;
  Preface to Steller's description of Bering Island, II, 189;
  publication of Steller's work, II, vii, x;
  "Zoögraphia rosso-asiatica," II, 75, 258
```

```
Palma, II, 47 (with ill.), 142
Pamyatniki Sibirskoi Istorii, I, 351, 354
Panov, Fedor, I, 230, 282
Paramushir Island, II, 224
Paris, Ministry of Marine at, I, 350.
  See also Service Hydrographique de la Marine
Paris Academy of Sciences, II, 10, 265
Parker, G. H., II, 224
"Particular prayer," II, 40
Partinyagin, Ivan, I, 235
Pashennoi, Karp, I, 204, 281
Patronymics, II, 149
Pavlov Volcano, II, 73
Pavlutski, Dmitri, I, 21, 30
Pay of members of second expedition, I, 31
Peck, C. H., II, 264
Pecten caurinus Gould, II, 44
Pecten jacobaeus, II, 44
Pekarskii, Petr, II, 6, 60, 91, 209, 222, 237, 247, 249, 252, 253, 258
Pelecani, II, 80, 105
Pelecanus bassanus, II, 108, 237
Peleduye, I, 20
Pennant, Thomas, II, 105, 258
Penzhina, Sea of, II, 28, 56, 247
Peregrebnoi Mys, II, 192
Perfieev, Vasili, I, 235
Peril Strait, I, 311
Perlin, II, 89
Perm, II, 3
Pesci, II, 139
Pesets, II, 139, 213
Peshchera, II, 197
Peter the Great, I, 364;
  II, 10, 13, 187;
  death, I, 8;
  facsimile of orders for Bering's first expedition with comments in his own handwriting (ill.), I, opp.
     7;
  interest in the problem of the relation of Asia and America, I, 4, 6;
  orders (Dec. 23, 1724) for Bering's first expedition, I, 6
Petrels, II, 108
Petrified wood, II, 207
Petrograd, Ministry of Marine, I, 349, 371;
  Steller's journal, II, vii.
  See also St. Petersburg
Petropavlovsk, II, 20;
  arrival of Bering, Oct. 6, 1740, I, 34;
  arrival of the hooker St. Peter, I, 257, 280;
     II, 186;
  facsimile of manuscript map by Elagin, 1740 (map), I, opp. 34;
```

```
final return of the hooker St. Peter, I, 267;
  harbor from the north (ill.), II, opp. 186;
  hooker St. Peter enters, I, 256, 267;
  latitude and longitude, I, 36;
  list of men registered, Dec. 9, 1741, I, 327;
  looking south (ill.), I, opp. 35;
  monument to Bering (ill.), II, opp. 186;
  return of the St. Paul to, I, 310, 348
Petrov, Ivan, I, 206, 281
Pewee, II, 81
Phalacrocorax dilophus cincinnatus (Brandt), II, 80
Phalacrocorax pelagicus robustus Ridgway, II, 80
Phalacrocorax perspicillatus Pallas, II, 237
Philophei (Leszczynski), I, 12
Phoca Richardii Gray, II, 59
Phoca ursina and leonina, II, 63
Phocaena, II, 64
Physical geography of Bering Island, II, 189;
  of Kayak Island, II, 55
Pica pica hudsonia (Sabine), II, 59
Pico, Canal de, II, 190, 191.
  See also "Channel, The"
Pierleine, II, 89
Pigeon guillemot, II, 80
Pilcher, J. T., II, xi;
  comment on Bering's death, II, 158
Pine, I, 94, 291, 314;
  prostrate nut, I, 262
Pinnace, II, 169
Pinnacle Rock, I, 95, 333;
  II, opp. 44 (ills.)
Pinus cembra, I, 262
Piper, C. V., II, xi
Pisarev, Grigori, instructions in relation to Bering's second expedition, I, 28;
  worthlessness, I, 32
Pits dug on Bering Island, II, 144, 145, 146
Plants, II, 56;
  Bering Island, list of chief plants and roots with identifications, II, 178, 238;
  distribution, II, 55;
  edible, II, 239;
  St. Elias, Cape, II, 238;
  Shumagin Islands, II, 84;
  Steller's plant catalogues (see under Steller, G. W.);
  Steller's collection, II, 50
Pla-un, II, 140
Plautin, Michael, I, 297, 308, 312, 317, 324;
  II, 22;
  death, I, 310, 321, 348
Plectrophenax nivalis (Linnaeus), II, 81
```

```
Plenisner, Frederic, I, 235;
  II, 21, 34, 86, 137, 138, 142, 147, 148, 149, 171, 244, 249
Plevun (plebun), II, 140
Plieninger, W. H. T., II, 242, 246, 248, 249, 256
Podvods, II, 134, 137
Polecat, II, 99
Polkovnikov, Nariazhev, I, 295
Polnoe Sobranie Zakonov Rossiiskoi Imperii, I, 351, 371
Polonskii, A. S., I, 357, 364
Polovina, II, 150, 175, 192, 214;
  Mt. Steller from (ill.), II, opp. 194
Poludennyi Mys, II, 197
Polygonum viviparum L., II, 178, 240
Polypodium fragrans, II, 238
Pood (pud), I, 13, 48;
  II, 8, 20
Popkov, Vasili, I, 219, 218
Popof Island, II, 106
Popov, Alexei, I, 208, 281;
  II, 136, 159
Popov, M., I, <u>355</u>
Popov, Simeon, I, 32
Porpoises, I, 290, 317;
  II, 64, 111
Port Moller, II, 78
Possession of a new country, mark of, II, 159
Potentilla, II, 238
Potentilla anserina L., II, 240
Potentilla fruticosa L., II, 239
Pound, Russian, II, 8
Povorotni Cape, I, 49;
  II, 130, 131
Prayers, II, 116, 182, 183, 187
Preble, E. A., II, 224
Precious metals, I, 31
Prefaces, I, ix;
  II, vii;
  Pallas' preface to Steller's description of Bering Island, II, 189;
  to Steller's journal, II, 9
Presents for natives, I, 31, 97, 98, 99, 141, 147, 148, 149, 272, 274, 304, 315;
  II, 51, 92, 93, 103
Priapi Lin., II, 28
Pribilof Islands, II, 28, 226
Prikashckik, II, 116
Prince William Sound, I, 98, 333
Prival, II, 223
Procellaria glacialis, II, 105
Promysel, II, 147, 167
Providence, Cape, I, 335
```

```
Provisions, list of baggage and, of each member of first expedition, I, 235
Ptarmigans, II, 81, 138, 141, 144, 150
Pteridophytes, II, 179
Pteris pedata, II, 238
Pteronura brasiliensis (Blumenbach), II, 219
Ptychoramphus aleuticus (Pallas), II, 80
Published sources, I, 351
Pud. See Pood
Puffin Point, I, 292, 342
Puffins, II, 80;
  Atlantic puffin, II, 108
Pulmonaria maritima, II, 240
Purga, I, 17
Pustolga, I, 318
Putorius, II, 99
Pyrenees, II, 198
Pyrites, II, 57
Pvrola, II, 240
Pyrola minor L., II, 178, 179, 240
Quadus, Matthias, II, 10
Quarrels, Steller's, II, 6, 7
Quartz on Bering Island, II, 198, 200
Quast, Mathijs, I, 2, 355, 356
Ouercus marina, II, 22, 27
Rain water, I, 297, 309, 319
Rainbows, II, 117, 118, 119
Rakovaya Bay, I, 47
Ramsha, II, 81
Range Island, II, 106
Rangifer stonei Allen, II, 44
Rank of officers, I, 31;
  of officers and crew of the St. Paul, I, 326, 327;
  of the St. Peter, I, 235
Raspberries, II, 57;
  yellow, II, 239
Ravens, II, 59, 81, 237
Ray, John, II, 2, 218;
  "Synopsis methodica avium et piscium," II, 108;
  "Synopsis methodica stirpium britannicarum," II, 247
Ray's Cornish gannet, II, 108
Ray's redshank, II, 105
Reckoning, errors, I, 210, 256, 276, 308, 322, 332;
  II, 30, 107, 122, 126, 128
Red-hot stones, II, 44
Redshanks, II, 106
Reed grass, II, 28
Reefs on Bering Island, II, 197, 200
```

```
References, I, 353;
  II. 251
Reichard, ——, II, 251
Reindeer bones, II, 44
Relics of Bering's second expedition recovered on Bering Island in 1882 (ills.), II, opp. 159
Remezov, S., I, 355
Renal calvces, II, 236
Rheum palmatum, II, 84
Rhododendron chrysanthum Pallas, II, 239
Rhubarb, II, 85
Rhumb, two meanings, I, 37
Rhytina gigas or stelleri, II, 139
Ridgway, Robert, II, 259, 262
Rissa brevirostris (Bruch), II, 111
River gulls, II, 111
River otters, II, 217, 219
Robertson, William, II, 265
Rock ducks, II, 23
Rocks, on Bering Island and the sea around, II, 196, 198, 200;
  growing, II, 198
Rodger's fulmar, II, 109
Roots stuffed in the nose, I, 305, 320
Rosa cinnamomea L., II, 239
Roselius, Boris, I, <u>214</u>, <u>225</u>, <u>229</u>, <u>235</u>, <u>241</u>, <u>242</u>, <u>277</u>;
  II, 21, 89, 145, 148, 152, 170
Rosemary, wild, II, 239
Roses, wild, II, 239
Routes of Bering's expeditions (maps), first, I, 10, opp. 20;
  second, I, opp. 348
Rubus arcticus, II, 239
Rubus chamaemorus L., II, 239
Rubus spectabilis Pursh, II, 57
Rubus stellatus Smith, II, 239
Ruge, Sophus, I, 357
Rumex aquaticus, II, 85
Rumex arcticus Trautv., II, 240
Rumex occidentalis S. Wats., II, 84, 85
Russia's solution of connection between Asia and America, I, 328
Russian Academy of Sciences. See St. Petersburg Academy of Sciences
Russian archives, I, 349, 371
Russian Senate, instructions for Bering's second expedition, I, 28;
  Steller's report to, II, 6, 249, 258
Russians, advance in Siberia in early eighteenth century, I, 3
Ryabushinski, F. P., I, 370
(S), meaning, II, 8
Saccardo, P. A., II, 264
Sahlberg, John, II, 261
St. Abraham Island, I, <u>202</u>, <u>275</u>, <u>339</u>
```

```
St. Antoine (ship), II, 72
St. Aphinogena, I, 92, 93
St. Elias, Cape, I, 95, 271, 332;
   II, 36;
   from the southwest (ill.), II, opp. 44;
   plants, II, 238
St. Elias, Mt., I, 92, 93, 271, 332;
   II, 33, 42 (ill.)
St. Elias Island, II, 36.
   See also Kayak Island
St. Elmo's fire, II, 116
St. Gabriel (ship), I, 18, opp. 20, 22;
   II, 11, 13
St. Hermogenes, Cape, I, 333
St. John, Mt., II, 113
St. Lawrence Island, I, 18, opp. 20
St. Mariny Point, I, 92, 93
St. Markiana Island, I, <u>198</u>, <u>199</u>, <u>275</u>, <u>339</u>
St. Paul (ship), II, 21;
   Chirikov's report on the voyage, I, 312-323;
   complement, I, <u>326</u>, <u>348</u>;
     II, 22;
   construction and launching, I, 34;
   course changed after search for Gama Land, I, 284, 313, 341;
   decision to return, I, 297, 317, 324, 344;
   discovery of Land (Cape Addington), I, 291, 313, 342;
   first-hand records, existing, I, 283;
   journal, I, 283-311;
   landfall: Adak Island, II, 114;
   landfall: Agattu Island, I, 307, 321, 347;
   landing in Lisianski Strait, I, 293, 315, 345;
   log book, I, 283, 330;
   loss of men and boats sent ashore, I, 295, 317, 343;
   loss of men and boats—identification of place, I, 344;
   loss of men—question as to their fate, I, 311;
   meeting with natives on Adak Island, I, 303, 320, 347;
   return to Petropavlovsk, I, 310, 323, 348;
   reckoning, I, 283, 284, 308;
   search for Gama Land, I, 284, 313, 330;
   separation from the St. Peter, I, <u>58</u>, <u>63</u>, <u>65</u>, <u>271</u>, <u>287</u>, <u>313</u>, <u>331</u>, <u>341</u>;
     II, 23-24;
   start on return voyage, I, 297, 317, 346
St. Peter, hooker (ship). See Hooker St. Peter
St. Peter (ship), I, 34;
   II, vii, 21;
   beginning of voyage, I, 50, 271, 330;
   complement, I, <u>235</u>, <u>341</u>;
     II, 21, 22;
   construction and launching, I, 34;
```

```
course changed, after search for Gama Land, for America, I, 58, 71, 270, 331;
death of Bering, I, 230, 278, 340;
deaths from scurvy, I, 192, 275, 281-282 (list), 338;
  II. 129:
decision to break up, I, 233, 278;
  II, 174, 175;
decision, July 14, 1741, to change to more northerly course, I, 90, 271, 332;
decision, Aug. 10, 1741, to hasten return, I, 119, 272, 336;
  II, 66, 68;
discovery of land, July 17, 1741, I, 93, 271, 332;
  II, 35;
driven back by storms, Sept.-Oct., 1741, I, 170, 275, 338;
  II, 111, 118;
first meeting with natives, I, 147, 273, 337;
  II, 90;
head winds along 53rd parallel, I, 121, 273, 336;
  II, 67, 69;
journal lost, I, 350;
landfall: Adak and Atka Islands, I, 168, 275, 337;
  II, 112;
landfall: Buldir Island, I, 201, 275, 339;
  II, 123, 124;
landfall: Chirikov Island, I, 111, 272, 335;
  II, 62;
landfall: Kiska Island, I, 199, 275, 339;
  II, 121;
landfall: Semidi Islands, I, <u>113</u>, <u>272</u>, <u>335</u>;
  II. 63:
landing on Bering Island, I, 209, 276, 339;
  II, 136, 137;
landing on Kayak Island, I, <u>97</u>, <u>271</u>, <u>332</u>;
landing on Shumagin Islands, I, 141, 273, 336;
  II. 77:
landward for water, I, 137, 273, 336;
  II, 75;
last stretch westward, I, 203, 275, 339;
  II. 125:
log book, I, 36-239;
materials, supplies, and provisions taken on board, I, 48;
preparations for sailing, I, 37;
relics recovered on Bering Island in 1882 (ills.), II, opp. 159;
report on saving the ship, I, 228, 277;
saving the ship, vain attempts, I, 227, 277;
search for Gama Land, I, 55, 58, 67, 270, 330;
separation from the St. Paul, I, <u>58</u>, <u>63</u>, <u>65</u>, <u>271</u>, <u>287</u>, <u>313</u>, <u>331</u>, <u>341</u>;
  II, 23-24;
skirting the Alaskan coast, I, 101, 272, 333;
statement and counterstatement of condition after wreck on Bering Island, I, 231, 232;
```

```
Steller's account of movements on approaching Bering Island, II, 131;
  survivors' fate, I, 341;
     II. 186:
  track on approaching Bering Island (map, reconstructed), II, 130;
  water supply, I, 90;
     II, 33 (see also Water supply);
  Waxel's report on the voyage, I, 270-281;
  westward voyage continued, I, 151, 185, 275, 337, 339;
  wrecked on Bering Island, I, 230, 233, 277, 278, 340;
     II, 153, 168
St. Peter and St. Paul, Harbor of. See Petropavlovsk
St. Petersburg. See Petrograd
St. Petersburg Academy of Sciences, II, 250, 251;
  Delisle de la Croyère and, I, 32;
  map of results of Bering's two expeditions, II, 101, opp, 101, 174;
  members joining Bering's second expedition, I, 29;
  Steller's journal, II, vii
St. Stephen Island, I, <u>199</u>, <u>201</u>, <u>275</u>, <u>339</u>
Salad, II, 138, 240
Salix arctica Pallas, II, 162
Salix sp., II, 162
Salmon, II, 81;
  red, II, 48
Salmon berry, II, 57
Salvelinus malma (Walbaum), II, 81
Sambucus, II, 58
Sammlung Russischer Geschichte, II, 14, 91, 101, 113, 190
Sänd, Boris, II, 148, 151
Sanders, Admiral, proposal of sea expedition from Russia to Kamchatka, I, 27
Sandpipers, I, 298;
  II. 80
Sandstone, II, 79, 198
Sanguisorba canadensis, II, 238
Sannak Island, II, 80
Saranna Lake, II, 202
Saranna lily, II, 178
Sarokin, Denis, I, 235
Sarychev, Gavriil, I, 98, 368;
  II. 52
Saturan, II, 177
Sauer, Martin, I, 98, 368;
  on skin boats, I, 148
Saunders, De Alton, II, 48, 67, 264
Saussurea morozeviczi Fedtsch., II, 179
Saveley, Sidor, I, 295, 316, 343;
 Chirikov's instructions to, I, 316, 323
Savialov. See Zaviakov
Savich, K. I., II, 257
Saxenburg, II, 209
```

```
Sazhen, II, 8, 229
Scallops, II, 44
Scharbocksbeeren, II, 58
Scherer, J. B., I, 363;
  II, viii, 190, 252
Schilfgras, II, 29
Schmidt, A. F. W., II, 216
Schnabel, J. G., II, 209
Schott, C. A., I, <u>367</u>
Schreber, J. C. D. von, II, 229
Schwatka, Frederick, I, 366
Scolopax nigra Gmelin, II, 105
Scorpii marini (Cottus), II, 62
Sculpins, II, 62, 81
Scurvy, I, <u>120</u>, <u>196</u>, <u>209</u>, <u>272</u>, <u>276</u>, <u>306</u>, <u>308</u>, <u>319</u>, <u>321</u>, <u>338</u>, <u>347</u>;
  II, 20, 77, 85, 118, 126, 146;
  Bering Island, I, 237, 238;
     II, 146;
  deaths on the St. Paul, I, 306, 308, 310, 311, 321, 322;
  deaths on the St. Peter, I, 167, 192, 201, 208, 219, 230, 275;
  deaths on the St. Peter—list of names and dates, I, 280, 281;
  effects, I, 325;
  remedies, I, 238, 262;
     II, 84, 85, 86, 138, 178;
  water in which cedar had been boiled as remedy, I, 262
Scurvy berries, II, 57, 58
Scurvy grass, II, 179
Sea animal, strange, II, 64
Sea bears (fur seals), II, 169, 176, 177, 224.
  See also Fur seals
Sea beavers (sea otters), II, 31, 214,
  See also Sea otters
Sea biscuit, I, 319
Sea cabbage, I, 298, 300, 302, 306;
  II. 237
Sea cows, I, 237, 238, 279, 365;
  II, vii;
  drawing of an individual by Waxel (ill.), II, opp. 229;
  hide, II, 230, 233, 234;
  hunting, II, 180, 227;
  measurement by Steller (ill.), 11, opp. 202;
  meat and fat, II, 234;
  Steller's sea cow, II, 139;
  Steller's sea cow, detailed description, II, 226;
  structure, II, 229, 233;
  structure, internal, II, 235
Sea eagles, II, 237
Sea grass, I, 289
Sea Lion Bay, II, 192
```

```
Sea lions, I, 115, 237, 238, 279, 291, 292, 314, 317;
  II, 62, 63, 75, 177, 224, 226;
  drawing of an individual by Waxel (ill.), II, opp. 229
Sea lungwort, II, 178
Sea monkey, II, 64
Sea nettle, I, 289;
  II, 28
Sea oak, II, 22, 27
Sea Otter Creek, II, 147
Sea Otter Field, II, 147, 214
Sea Otter Rock, II, 192
Sea otters, I, <u>115, 230, 237, 238, 279;</u>
  II, vii, 31, 63, 99, 112, 126, 245;
  Bering Island, II, 137, 138, 140, 147, 168, 170, 171;
  Brazilian, II, 31, 32, 218, 219;
  description, II, 162;
  detailed description, II, 214;
  as food, II, 147, 150;
  habitat, II, 31, 32, 217;
  habits, II, 220;
  hunting, II, 215, 222;
  Kayak Island, II, 59;
  migration, II, 31, 32, 206, 218;
  skins, II, 148, 161, 181, 217, 219
Sea parrots, II, 80, 105, 108
Sea pigeons, II, 105
Sea pigs, II, 111
Sea ravens, II, 237
Sea water, color, I, 290, 298, 299, 306, 318
Sea wolf, II, 140
Seals, I, 237, 238, 279, 300;
  II, 104, 138, 144, 226;
  blubber, II, 104;
  fur seals, II, 63, 169, 176, 224;
  hair seals, II, 30, 59, 63.
  See also Fur seals;
     Sea bears
Seaweeds, II, 22, 27, 29, 111, 124;
  bottle-shaped weed, II, 65, 67;
  thongs made of, II, 48
Seehunde, II, 59
Seepapageien, II, 108
Seeschwein, II, 64
Selinum benthami Watson, II, 178
Semenov, Ivan, I, 235
Semichi Islands, I, 202, 275, 307, 339, 347;
  II, 82, 84, 125, 126;
  mistaken identification as Kurile Islands, II, 126
Semidi Islands, landfall of the St. Peter, I, 113, 272, 335;
```

```
II, 63, 81
Senate. See Russian Senate
Serdze Kamen, II, 11, 12
Serebrenikova Bay, II, 192
Servants, II, 148, 149
Service Hydrographique de la Marine, Paris, II, 70, 71, 72, opp. 72
Setchel, W. A., II, 46
Severgin, Vasili, I, 235
Seward Peninsula, II, 54
Sgibnev, A. S., I, <u>357</u>
Shaitanv, I, 13
Shalamai, II, 240
Shamans, I, 13
Shar log. See Chinese tobacco
Sharks, II, 59, 64, 117;
   makoai, II, 140
Sheep, wild, II, 207
Sheganov, Andrei, I, 310
Shelekhov, Grigorii, I, 368
Shestakov, Afanasi, I, 21
Shiksha, II, 84
Shinleaves, II, 179
Shipbuilding, instructions for Bering's second expedition, I, 30, 32;
   Okhotsk, I, 34
Shipunski, Cape, I, <u>253</u>, <u>276</u>, <u>310</u>, <u>348</u>;
   II, 130, 132, 134
Shoes, II, 163, 180
Shots fired, I, 147, 148, 274;
   II. 94
Shouting, I, <u>147</u>, <u>148</u>, <u>274</u>;
   II, 90, 93
Shovel, I, <u>97, 98, 99, 271</u>
Shumagin, Nikita, I, 142, 281, 336;
   II, 87
Shumagin Island, (Nagai Island), I, <u>142</u>, <u>144</u>, <u>275</u>, <u>336</u>;
   II, 82
Shumagin Islands, I, <u>140</u>, <u>142</u>, <u>273</u>, <u>336</u>;
   II, 73, 75, 87;
   Khitrov's map, facsimile, I, opp. 148;
     II, 76;
   modern map (ill.), II, 76;
   natives met by the St. Peter, I, 147;
     II, 90;
   plant list, II, 84;
   St. Peter's landing on, I, 141, 273, 336;
     II, 77
Shumshu Island, II, 224
Siberia, II, 17;
   charting northern coast, I, 26, 27;
```

```
early maps, I, 4;
  exploration of northern coast, I, 29;
  life in, II, 27;
  references on history of, I, 354;
  Russian advance in, early eighteenth century, I, 3;
  Steller in, II, 2, 4;
  ukase to the governor (Jan. 1725) as to Bering's first expedition, I, 8
Sibucha, II, 245
Sickness, Bering Island, I, 209, 211, 219, 225;
  II, 134, 146, 151;
  on the St. Paul, I, 306, 308, 310, 319;
  on the St. Peter, I, 120, 128, 132, 135, 143, 159, 161, 163, 164, 169, 186, 191, 192, 193, 205, 208,
     276:
     II, 106, 119, 121;
  recovery from, II, 160
Sievers, Vice-Admiral, I, 8
Signal code for the St. Peter and St. Paul, I, 42
Signatures, initial, meaning, II, 8
Simia marina danica, II, 64, 66
Sint, Ivan, I, 235;
  II, 21, 151, 170, 171;
  report and list of baggage and provisions, July 1, 1742, I, 234, 235
Sirenians, II, 139
Sitka Sound, I, <u>292</u>, <u>311</u>, <u>342</u>
Sitkalidak Island, I, <u>104</u>, <u>272</u>, <u>333</u>
Sivuch, II, 177, 245
Sivucha Guba, II, 192
Skin boats, I, 148;
  II, 12, 95
Skua, II, 108, 109
Skua hoieri, II, 108
Sladkaya trava, II, 44, 45, 48
Slanets, I, 262
Slate, II, 57, 79
Slovtsov, P. A., I, 353, 354
Sluzhiv, II, 15, 120
Slyunin, N., I, 370;
  II. 258
Smelting, II, 53, 97, 98
Smetanik, Lavrenti, I, 235
Smoke, II, 50
Snipes, II, 80, 112;
  black, II, 105
Snow, II, 122, 123, 144, 162, 206;
  violent storm, II, 170, 171
Snow, H. J., II, 150
Snow rose, yellow-flowered, II, 239
Snowbirds, II, 81
Snowflakes (birds), II, 81
```

```
Sokolov, Aleksandr, I, 350, 351, 352, 364, 365;
  II, 42, 71, 72, 113
Solikamsk, II, 3, 4
Somniosus microcephalus (Bloch), II, 140
Sorbus aucuparia, II, 239
Sorbus sambucifolia (Cham. et Schlecht.), II, 239
Sorrel, II, 240
Sounding lead lost by Khitrov, II, 89
Sources, manuscript, I, 349;
  published, I, 351;
  secondary, I, 352
South Rookery, II, 170
Spanberg, Martin, I, 7, 8, 311, 325;
  conduct, II, 27;
  at Okhotsk in 1735, I, 32;
  route from Yudoma Cross to Urak (drawing), I, opp. 13;
  sails for Bolshaya River, I, 16;
  at Ust-Kut, I, 12, 13;
  voyages, I, ix;
     II, 2, 14
Spears (ills.), I, opp. <u>304</u>
Speedwells, II, 179, 240
Spellings, II, 8, 21
Spermatophytes, II, 179
Sphagnum, II, 46
Sphondylium, II, 45, 178, 239
Splavshikov, Semeon, I, 323
Spoonwort, II, 86
Springs, II, 55, 56;
  Bering Island, II, 196;
  Nagai Island, II, 77, 79
Spruce forest, II, 50
Squalus sucklii (Gerard), II, 59
Starichkov Island, I, 265
Starik, II, 106, 124
Starodubtsov, Sava, I, 235
State Island, I, 2;
  II. 73
Stealing, II, 161
Steineger, Leonhard, I, 365;
  II, x, 8, 111;
  Bering Island surveys in 1882-83 (map), II, opp. 208;
  reconstructed tract of St. Peter on approaching Bering Island (map), II, 130;
  reconstruction of Steller's first measurement of a sea cow (ill.), II, opp. 202;
  relics of Bering's second expedition recovered on Bering Island in 1882 (ills.), II, opp. 159;
  sketch of Bering's monument in Petropavlovsk (ill.), II, opp. 186;
  sketch of Copper Island in 1883 (ill.), II, 175;
  sketch of Mt. Steller (ill.), II, opp. 194;
  sketch of Yushin's Valley (ill.), II, opp. 202;
```

```
sketches of Cape Manati and Steller's Arch (ills.), II, opp. 195;
  on Steller's sea cow, II, 139;
  translation by, II, x:
  U. S. Natl. Museum Bull. 29, II, 23, 260;
  visit to Kayak Island, II, 41;
  works on botany and zoölogy of Commander Islands, II, 259, 260, 261, 262, 263
Steineger, Mt., II, 175
Steller, G. W., I, 29, 235;
  acceptance of Bering's offer to join second expedition, II, 16;
  on Bering Island, I, 233, 238, 279;
    II, 134;
  Bering's navigation on July 27, 1741, I, 335;
    II, 61;
  Bering's plan for second sea voyage, I, 35;
  "Beschreibung von dem Lande Kamtschatka," I, 359;
    II, viii, 44, 45, 189, 190, 256;
  "Beschreibung von . . . Meerthieren," II, 222, 255;
  biographical material on, II, 251;
  biographical note, II, 1;
  books possessed by him, II, 2;
  "Catalogus plantarum in insula Beringii observatarum," II, 179, 238, 254;
  "Catalogus plantarum . . . iuxta promontorium Eliae observatarum," II, 57, 58, 84, 239, 254;
  Chirikov Island, I, 334-335;
    II, 62;
  complained of to the Russian Senate, II, 3;
  criticisms of Bering, II, 17:
  "De bestiis marinis," II, 139, 222, 224, 226, 236, 245, opp. 202, opp. 229, 255;
  death, II, 4:
  discoveries and character, II, 4:
  Gmelin, J. G., and, II, 242, 246;
  handwriting, facsimile, II, 248;
  interview with Bering in March, 1741, II, 3;
  Kamchatka appointment, II, 1;
  on Kayak Island, I, 271;
    II, 36, 37, 40, 51;
  letter to Gmelin about the voyage (Appendix B), II, 242;
  letters to J. G. Gmelin, II, 256;
  measuring a sea cow (ill.). II, opp. 228;
  on Nagai Island, II, 77;
  plant catalogues, II, 254;
  "Reise von Kamtschatka nach Amerika," I, 351, 359;
  on Shumagin Islands, I, 336;
    II, 77;
  storm of Sept. 30, 1741, I, 338;
   II, 115;
  treatment of Bering and others, II, 6, 40;
  voyage to America, II, 3;
  weaknesses, II, 4, 5;
  work after returning from Amerika, II, 3;
```

```
works in manuscript, II, 253;
  works published, II, 5, 255,
     See also Steller's journal
Steller, Mt., II, 194, opp. 194 (ill.)
Steller's Arch, II, opp. 195 (ill.), 197
Steller's Cave, II, 197, 237
Steller's Hill, II, opp. 44 (ill.), 49
Steller's journal, account of voyage, II, 21-187;
  facsimile of fol. 15 of MS found in 1917 (ill.), II, 38;
  facsimile of folios 76 and 77 of MS copy (ills.), II, 165, 166;
  facsimile of pages of Pallas' edition in German in 1793 (ills.), II, 39, 164;
  first complete English translation, II, ix;
  first publication, II, vii;
  German copies, II, ix;
  manuscript copy, II, vii, 253-254;
  present translation, II, x;
  Russian translation, II, 63, 110, 254;
  title page and introduction, II, 9
Steller's sea cow, II, 139.
  See also Manati;
     Sea cows
Steller's sea monkey, II, 64, 65, 66
Stepanov, Savin, I, 220, 281;
  II, 146
Sterna paradisaea, II, 23
Sterna turneri, II, 23
Stibnite, I, 320
Stickleback, I, 309
Sticks with feathers, I, <u>147</u>, <u>148</u>, <u>274</u>;
  II, 92, 95, 102
Stinging jelly fishes, II, 28
Stöller, Augustin, II, 251
Storehouses, II, 47
Storm fishes, II, 63, 111
Storms, American coast, I, 120:
  St. Peter driven back by, Sept.-Oct. 1741, I, 170, 275, 338;
     II, 109-118;
  St. Peter's approach to Bering Island, II, 132;
  signs of, II, 106, 110, 111;
  snow on Bering Island, II, 170, 171
Strahlenberg, P. J. von, I, 356
Streams on Bering Island, II, 195, 200, 201, 208
Strelechnaya Volcano, I, 49
Streptopus amplexifolius (L.) D. C., II, 58
Stryx passerina Pallas, II, 110
Sturmfisch, II, 63, 64, 111
Subterranean wind, II, 205
Suckling, Cape, I, 92
Sukachev, V. P., I, 355
```

```
Sula bassana (Linnaeus), II, 108
Sula hoieri, II, 108
Supplies, disposition on leaving Bering Island, I, 236, 280;
  II. 182
Sutwik Island, I, 335
Suvorov, E, K., II, 45, 159, 258
Svinki, II, 110, 111
Swans, II, 80
Sweet grass, I, 238;
  II, 44, 45, 46, 48, 49, 178, 239
Svch, II, 110, 111
Syevernoi Nos, II, 192
Symbols in log book, meaning, I, 50
Synthliboramphus antiquus (Gmelin), II, 106, 124-125
Tabin, Promontorium, II, 10
Tanner, Z. L., II, 262
Tarakanov, Seliverst (Sylvester), I, 219, 281;
  II, 146
Tasman, A. J., I, 2
Tasman and Quast's voyage, I, 355
Taucher, II, 80, 106
Tea, II, 144, 145, 171, 178;
  black, II, 179;
  herbs used for, II, 240
Tea soup, II, 177
Teleki's "Atlas" I, 355;
  II, 10, 19, 72, 101
Teneriffe Island, I, 283, 314
Terns, II, 23
Terre de la Compagnie. See Company Land
Tertian fever, II, 158
Tetrao Lagopus, II, 81
Texeira's map of 1649, I, 2;
  II. 72
Theeboy, II, 179
Theodosius Island, I, 105
Thériot, I., II, 263
Thoma, cossack servant, II, 141
Thongs of seaweed, II, 48, 49
Thread and needles, II, 103
Throwing stick (ill.), I, opp. 304
Thrush, dwarf, II, 81
Thunder, II, 207
Tiarella trifoliata, II, 238
Tigil River, II, 20
Timber, I, 99, 272;
  II, 81, 82, 83
Time, astronomic and civil, I, 50, 332;
```

```
II, 33, 35, 107
Tinder, II, 45, 46, 49
Titov, A. A., I, 354, 355
Tlingits, I, 311
Tobacco, II, 172;
  presented to natives, II, 51
Tobacco pipes, II, 92, 94
Tobolsk, I, 11, 354;
  II, 34
Tolstoi Mys, II, 192
Tomsk, II, 2
Tonkikh, Jeremiah, I, 235
Tools, II, 163, 176, 180
Toothshell, II, 143
Toporkov Island, II, 202, 203
Torda, II, 80
Törnebohm, A. E., II, 257
Toroptsov, Mikhail, I, 215, 281;
  II, 137
Totanus fuscus (Linnaeus), II, 106
Totanus totanus (Linnaeus), II, 106
Tournefort, J. P. de, II, 2, 27, 28
Toy for children, II, 53
Track of the St. Peter and the St. Paul, (map), I, opp. 348
Tracks, animal, II, 79
Trade winds, II, 34
Transehe, N. A., II, xi, opp. 184
Transliteration, II, 8, 21, 133
Trap, II, 143, 144
Trautvetter, E. R., II, 260
Trees, absence of, II, 81, 82;
  cutting down of with blunt tools, II, 46;
  Shumagin Islands, II, 81
Trelease, William, II, 264
Tretyakov, Andrei, I, 167, 281
Tretyakov, Ivan, I, 230, 282;
  II, 112
Trillium erectum, II, 238
Trinity Islands, I, 334, 335
Trubeshin, Grigori, I, 266
Trubitsin, Grigori, I, 291, 314
True, F. W., II, 74, 260
Trumpet blown, II, 40
Trumpeter, II, 21, 136
Tugidak Island, I, 335;
  II, 61
Tulen, I, 279
Tumannoi (Foggy) Island, I, 112, 113, 272, 335
Tungus, I, 13, 16, 28
```

```
Tunguska (Upper) River, I, 12
Tura, Upper. See Verkhotura
Turinsk (Epanchin), I, 11
Turner, L. M., II, 261
Turner, William (d. 1568), II, 23
Turner Island, II, 77
Tyumen, I, 11, 355;
  II, 3, 4
Uka, II, 18, 100
Ukinski Bay, II, 18
Ulmaria, II, 240
Ulva priapus, II, 67
Umnak Island, I, 346
Unalaska, II, 97;
  hut (ill.), I, opp, 305
Unalaskans, I, 275;
  man (ill.), I, opp. 304;
  native in baidarka (ill.), I, opp. 149;
  weapons and implements (ills.), I, opp. 304, opp. 305;
  woman (ill.), I, opp. <u>305</u>
Underground huts of island natives, II, 105
Unga Island, II, 73, 81, 106
Unimak Island, II, 78, 97
U. S. Coast and Geodetic Survey chart No. 8513, II, 36;
  section (map), II, 43
University of Washington, I, 353, 358;
  II, 254
Upper Kamchatka Post, I, 17
Upper Tura. See Verkhotura
Urak, route to, from Yudoma Cross (drawing), I, opp. 13
Uria, II, 80
Uria senicula, II, 124
Urili, I, 291;
  II, 80, 105
Urtica marina, II, 28
Urup, II, 18, 73
Usachev, Michael, I, 306
Ust-Kut, I, 11, 12, 13
Uva ursi, II, 239
Vaccinium ovalifolium Smith, II, 57
Vaccinium uliginosum L., II, 58, 239
Vaccinium vitis idaea L., II, 57, 84, 178, 239
Vakhtin, V., I, 351, 366
Vancouver, George, I, <u>111</u>, <u>368</u>
Vasey, George, II, 261
Vasilev, Martin, I, 235
Vaua, landmark, I, 283;
```

```
lighthouse, I, 49, 51, 313;
  St. Paul's return and, I, 310
Vaugondy, Robert de, I, 356
Vegetation and winds, II, 81, 82, 83
Veniaminov, Ivan, I, 370
Verkhaturov, Peter, I, 235
Verkhotura (Upper Tura), I, <u>11</u>
Vermin, II, 121
Veronica americana Schwein., II, 138, 179, 240
Veronica aphylla var. grandiflora (Gärtn.) (or kamlschatica L. fil.), II, 179, 240
Veronica beccabunga, L., II, 138
Verst, II, 8
Vich, syllable, II, 149
Vilyuchensk Island, I, 265
Vilyuchensk [Vilynchin] Volcano, I, 49, 253, 255, 310
Visibility, arc of, I, 199-200;
  II, 73
Vitim River, I, 13
Vizcaíno, Sebastian, search for El Dorado, I, 2, 355
Volcanoes, American, I, 272;
  Avacha Bay vicinity, I, 49;
  Kamchatka, I, 279
Voloshinov, Colonel, II, opp. 158
Vow, religious, II, 118
Voyage of Bering and Chirikov, chart by E. P. Bertholf, I, opp. 348
Voyages, bibliography, I, 367
Vrange, Navigator, I, 297, 312, 317;
  death, I, 310, 321, 348
Vries, M. G., I, 2, 355, 356;
  II, 18
Vries Strait, II, 73
Vulpes beringensis, II, 139
Vulpes kenaiensis Merriam, II, 59, 79
Vulpes vulpes or vulgaris, II, 212
Vyatka, II, 48
Wagellus cornubiensium, II, 109
Wagner, Hermann, II, 33
Wallfische, II, 74
Walrus, I, 292, 295, 298, 317;
  teeth, II, 103;
  tusk, II, 143, 144
Ward, R. DeC., II, xi, 68
Washington, University of, I, 353, 358;
  II. 254
Water, Algonquian term for, II, 91
Water birds, II, 80
Water cress, II, 84, 240
Water supply, II, 77, 106;
```

```
St. Peter, I, 90;
     II, 33, 37, 60;
  St. Peter at Nagai Island, II, 77;
  shortage on the St. Paul, I, 297, 304, 306, 308, 317, 318, 322, 324;
  shortage on the St. Peter, I, 137, 138, 196, 209, 273, 276, 336;
     II, 74, 120
Watering place on Kayak Island, II, 41, opp. 45 (ills.)
Waves, II, 122, 123
Waxel, Sven, I, 235;
  II, 21, 60, 61, 118, 120, 121, 128, 129, 177, 181, 312;
  anonymous pamphlet, I, 362;
     II, 6, 265;
  chart of results, of expedition, I, 366, 367;
     II, 113, 175, opp. 229 (ill.);
  drawing of an Aleut, I, opp. 149 (ill.);
     II, 95;
  encounter with natives, I, 147, 148;
  fate, I, 329;
  landing on Bering Island, I, 209, 214, 225;
  manuscript account of the expedition, II, 264;
  report on saving the St. Peter, I, 228, 277;
  report on the voyage of the St. Peter, I, 270-281, 358;
  sickness, I, 209;
     II, 137, 152;
  statement of condition of St. Peter on Bering Island, I, 231, 232;
  Steller's criticism of, II, 243
Waxel, Cape, II, 168, 174, 175, 192, 197
Wayel, II, 109
Weather on Bering Island, II, 153
Weber, —, I, 362
Weights and measures, II, 8
West wind, II, 68, 108, 126
Westerlund, C. A., II, 261
Western Sea, II, 70
Whale blubber, I, <u>148</u>, <u>274</u>;
  II, 93, 94, 104
Whale Creek, II, 192, 214
Whalebones, II, 207
Whales, I, <u>86</u>, <u>115</u>, <u>116</u>, <u>279</u>, <u>290</u>, <u>292</u>, <u>299</u>, <u>302</u>, <u>317</u>;
  II, 59, 74, 104, 106, 109;
  as food, I, 238;
  fresh whale ashore on Bering Island, II, 176;
  sperm whale, II, 140;
  ziphoid whale,
     II, 140
Whetstone, II, 52, 53
White River, II, 53
Whortleberries, II, 57, 84
Wickersham, James, I, 352
```

```
Wild roses, II, 239
Williams, R. S., II, 46
Willis, Thomas, II, 2
Willow, II, 55, 162
Willow ptarmigans, II, 81
Winds, Bering Island, II, 205;
  head winds along 53rd parallel and the St. Peter, I, 121;
     II, 67, 69;
  land and sea breeze habitus, II, 74;
  southeast, II, 111, 112;
  subterranean, II, 205;
  vegetation and, II, 81, 82, 83;
  west winds as evidence of land ahead, II, 68, 108, 126
Wine, I, 319
Wingham Island, I, <u>96</u>, <u>332</u>;
  II, opp, 45 (ill.)
Wintergreens, II, 179
Witsen, Nicolaas, I, 356;
  II, 10
Woehlcke, Louise, II, 258
Wolves, II, 79
Wood, II, 163, 178, 181;
  on Bering Island, II, 142, 145, 150, 162
Wood Creek, II, 147, 150, 192
Wooded Islands, I, 333
Wooden hats, I, <u>149</u>, <u>274</u>, <u>275</u>, <u>305</u>, <u>320</u>;
  II, 102, 103;
  specimen (ill.), I, opp. 304
Wormwood, II, 240
Wrangell, Ferdinand von, I, 328, 369;
  II, 47, 177
Wright, J. K., II, 205
Yakutat Bay, I, 92, 346;
  II, 57
Yakuts, I, 13, 16
Yakutsk, I, <u>12</u>, <u>29</u>, <u>31</u>;
  II, 2, 3
Yawl, II, 88, 89, 184
Yedzo. See Yezo
Yellow raspberries, II, 239
Yenisei River, I, 12
Yeniseisk, I, 12;
  II, 2, 242
Yevrashka, II, 79
Yezo, I, 1, 328, 356;
  II, 14, 32;
  on Delisle map, II, 71
Yudin, G., I, 355
```

```
Yudin Collection, I, 353
Yudoma Cross, I, 13;
  route from, to Urak (drawing), I, opp. 13
Yudoma River, I, 13
Yukola, II, 44
Yulov, midshipman, I, 323, 324
Yurts, II, 159, 160, 163, 169
Yushin, Kharlam, I, 235;
  II, 21;
  Bering Island reconnaissance, I, 232;
     II, 168, 173, 174;
  description of Bering Island, I, 236;
  journal of the hooker St. Peter, I, 239;
  log book of the St. Peter, I, 36, 211, 358;
     II, 107, 121;
  page of log book, facsimile, I, opp. 52;
  scurvy, I, 196, 206
Yushini Pad, II, 201
Yushin's Sherlop, II, 198
Yushin's Valley, II, 201, opp. 202 (ill.), 226
Zapiski Hydrograficheskago Departamenta, I, 351, 352, 357, 364, 365
Zaviakov (Savialov, Zavialov), Luka, I, 195, 281;
  II, 120
Zhegalov, Stepan, I, 235
Zykov, Elizar, I, 235
```

## ERRATA

## Voi. I

- p. 2, line 12 from bottom: transpose came to beginning of next line.
- p. 2, lines 11-9 from bottom: Instead of sentence beginning with "One of these" read: The two southernmost of these, Kunashiri and Itorup, he thought were one island, which he named State Island and the other, Urup (which he thought to be part of the American continent). Company Land.
- opp. p. 20, title of Fig. 6, next-to-last line: *for* August 22-September, 1727 *read* August 22-September 2, 1727.
- p. 22, line 13 from bottom: for baidaras read baidars.
- p. 32, large type, line 7 from bottom: for Pizarev read Pisarev.
- opp. p. 35, title of Fig. 8: As evident from the description of the St. Peter and the St. Paul on p. 34, the ships in the view are not these vessels. Add to From an old engraving the words practically identical with an engraving in Steller's "Beschreibung von dem Lande Kamtschatka," 1774, opp. p. 17.
- p. 98, two last lines of footnote 38: for 1806, Part II, pp. 52-53 read 1807, Vol. 2, p. 25.
- p. 120, line 7 from bottom: for Khatianintsov read Khotyaintsov.
- p. 148, line 4 of footnote 91: for Fig. 11 read Fig. 12.
- p. 237, line 11: for cape read camp.
- p. 256, 11 A.M. entry: for went into read proceeded to.
- p. 311, re loss of Chirikov's men: Pallas says (Neue Nordische Beyträge, Vol. 1, 1781, p. 272) that on Heceta's expedition of 1775, in lat. 56° near the coast, a party of very white and blond natives in thirty canoes was met with, and he queries whether these might have been descendants of Chirikov's men.
- p. 324, last line: for sleep read deep.
- p. 325, lines 12-7 from bottom: *The quotation from Steller's journal is not literally coincident with the same passage in the present volume* (p. 61) because it was taken from Dr. Golder's and not Dr. Stejneger's translation (see above, p. x).
- p. 335, line 8: for Chiginigak read Chiginagak.
- p. 339. line 3 from bottom, and Pl. 1: interpretation of track of St. Peter on approaching Bering Island from the east should be modified according to Fig. 15 and footnote 300a of the present volume.
- p. 357, line 10: for Mikhael read Mikhail.
- p. 360, line 4: for 1795 read 1793.
- p. 364, line 13: for 67° 18' N. read 65° 30' N.
- p. 365, line 2 from bottom: for Vol. 3, 1885, read Vol. 8, 1885.
- p. 365, line 23: for svyedenie read svyedyenie.

- p. 367, line 8: for Fig. 5 read Fig. 6.
- p. 370, line 7 from bottom: for Sluinin read Slyunin.
- p. 371, line 7: for dyyl read dyel.

## Vol. II

- p. 6, line 7 from bottom; p. 60, line 3 from bottom; p. 91, line 6 of footnote 206: *for* Pekarski *read* Pekarskii.
- p. 38, line 3 of title of Fig. 1: for leaves read pages.

## Transcriber's Notes

The numbering of pages, footnotes, figures and plates are as in the original.

A small number of changes to punctuation were made silently to correct obvious typographic errors.

The name "Safron Khitrov" on pp. 36, 233 was corrected to Sofron Khitrov.

In footnote 5 p. 334, the phrase "9EP.M." was considered to be a typographic error and was changed to "9 P.M."

All other spellings are as in the original. No attempt has been made to make consistent either transliterations or spellings of names.

The formatting of each of rhumbs, longitude and latitude was made consistent, following the predominant style used in the book. Rhumb lines have no internal spaces, e.g., N89°08′W, while longitudes and latitudes are spaced, as in 5° 31′ 4″ W and 52° 56′.

In the HTML version, clicking on most images will bring up a higher resolution image.

Plate 1 comprised a long fold-out map. It is here presented as a series of overlapping images.

Text in [] are insertions or comments by the author or editor, as shown in the original.

An Index and list of Errata for both volumes was found at the end of Vol. 2. Both have been included here at the end of Vol. 1.

The corrections and notes in the Errata have been applied to this volume.

[End of *Bering's Voyages Volume I of II*, by Frank Alfred Golder]